HONORABLE BOARD OF LEGISLATORS THE COUNTY OF WESTCHESTER

Your Committee is in receipt of a communication from the County Executive recommending the enactment of the following:

Land Purchase and Conveyance. An Act (the "Land Acquisition Act") to authorize the purchase and subsequent conveyance of approximately +/- 1.38 acres of real property (the "Property") located at 60 & 76 Point Street and 81 Ravine Avenue in the City of Yonkers (the "City") to Point and Ravine, LLC, its successors or assigns, (the "Developer") as part of the County's program to support the construction of housing units that affirmatively further fair housing (the "Affordable AFFH Units"). The Land Acquisition Act also authorizes the County to grant and accept any property rights necessary in furtherance thereof. The Development Property (defined below) will also include approximately +/- 1.17 acres of real property located at 50 Point Street, 56 Ravine Avenue, 58 Ravine Avenue, 60 Ravine Avenue, 63 Ravine Avenue, 64 Ravine Avenue, 66 Ravine Avenue, 67 Ravine Avenue, 68 Ravine Avenue, 69 Ravine Avenue, 70 Ravine Avenue, 72 Ravine Avenue, 74 Ravine Avenue, 78 Ravine Avenue, 80 Ravine Avenue, 83 Ravine Avenue, and 85 Ravine Avenue, which are, or will be owned by the City of Yonkers Industrial Development Agency, which will transfer these sites to the Developer via a Land Disposition Agreement (combined with the County acquired parcels to be collectively referred to as the "Development Property").

Acquisition Financing. A New Homes Land Acquisition Bond Act (the "NHLA Bond Act"), prepared by the firm of Hawkins Delafield & Wood LLP, to authorize the issuance of bonds of the County in a total amount not to exceed \$5,000,000 as a part of Capital Project BPL30 New Homes Land Acquisition II. The Department of Planning ("Planning") has advised that subject to the receipt of approval of your Honorable Board, the proposed NHLA Bond Act will authorize an amount not to exceed \$5,000,000 to purchase the Property from the current owner(s) to create one hundred forty-six (146) Affordable AFFH Units for rental including one superintendent's unit. A portion of these units, 44, will be set aside for seniors aged 55 and older. The Developer will construct one hundred seventy-nine (179) parking spaces for use by the residents.

The County and the City will file, or cause to be filed, a Declaration of Restrictive Covenants against the Development Property, to require that the proposed Affordable AFFH Units be marketed and leased in accordance with an approved affordable fair housing marketing plan to eligible households who earn at or below 40% and up to 80% of the Westchester County area median income. The units will remain affordable for a period of not less than 50 years (the "Period of Affordability").

In accordance with the Land Acquisition Act, the County will subsequently convey the Privately Owned Property to Point and Ravine, LLC. (the "Developer"), its successors or assigns, for ONE DOLLAR (\$1.00) (City of Yonkers will convey the city owned parcels) to construct the one-hundred forty-six (146) Affordable AFFH Units including one superintendent's unit. One Point Street, Inc. and Ravine 33 LLC currently owns the land that the County will acquire and transfer and once the Developer owns the Property it will construct a new 6-story building and three townhouse style buildings, each 3 stories in height with approximately one hundred seventy-nine (179) parking spaces for use by the residents.

As your Honorable Board is aware, no action may be taken with regard to the proposed legislation until the requirements of the State Environmental Quality Review Act have been met. Planning has advised that the City classified the proposed Development is an Type I action pursuant to 6 NYCRR 617.6(b)(3) of the SEQRA implementing regulations, acted as lead agency and issued a Negative Declaration for the Development on August 18, 2020. Because the City undertook a coordinated review pursuant to SEQRA and the County of Westchester was included in the process, no further environmental review is required by the County. A copy of Planning's analysis is attached.

Your Committee has been advised that on December 1, 2020, the Westchester County Planning Board (the "Planning Board") adopted Resolution No. 20-20 that recommends funding for the purchase and conveyance of the Property. In addition, Section 167.131 of the County Charter mandates that a Capital Budget Amendment that introduces a new capital project or changes the

location, size or character of an existing capital project be accompanied by a report of the Planning Board with respect to the physical planning aspects of the project. Accordingly, the necessary Planning Board report for BPL30 has been annexed. In addition, the report of the Commissioner of Planning is annexed pursuant to Section 191.41 of the Westchester County Charter.

Based on the importance of creating more affordable AFFH units in the County, your favorable action on the annexed Acts is respectfully requested, noting that the Land Acquisition Act and the NHLA Bond Act require the affirmative vote of two-thirds of the members of your Honorable Board.

White Plains, New York

COMMITTEE ON CON122053-JRC C I 02 02 21

appropriation's Public Works & Transportation

Dated: April 5, 2021 White Plains, New York

The following members attended the meeting remotely, as per Governor Cuomo's Executive Order 202.1 and approved this item out of Committee with an affirmative vote. Their electronic signature was authorized and is below.

Committee(s) on:

Budget & Appropriations

0

Dovid a Tabiol

Catherine F. Parker

margaret a. Cunjo

Ruth Walter

Many E Ban_

THE

Public Works & Transportation

Act of Zorial

Catherine F. Parker

Dovi Q Jubiolo

Ruth Walter

Ty Wa

Labor & Housing

Catherine F. Parker

Afedah illi

margaret a. Cumio

7-16

FISCAL IMPACT STATEMENT

CAPITAL PROJECT #	: BPL30	NO FISCAL IMPACT PROJECTED							
SECTION A - CAPITAL BUDGET IMPACT To Be Completed by Budget									
	To be completed by	Budget							
X GENERAL FUND	AIRPORT FUND	SPECIAL DISTRICTS FUND							
	Source of County Funds (check one):	X Current Appropriations							
		X Capital Budget Amendment							
ži.									
	SECTION B - BONDING AU								
,	To Be Completed by	Finance							
Total Principal	\$ 5,000,000 PPU	30 Anticipated Interest Rate 1.59%							
Anticipated An	nual Cost (Principal and Interest):	\$ 208,339							
Total Debt Serv	vice (Annual Cost x Term):	\$ 6,250,170							
Finance Depart	tment: Interest rate from March 10,	2021 Bond Buyer - ASBA							
S	ECTION C - IMPACT ON OPERATING BUD	GET (exclusive of debt service)							
J.	To Be Completed by Submitting Department	,							
Potential Relat	red Expenses (Annual): \$	-							
4)	red Revenues (Annual): \$								
	vings to County and/or impact of depart rtail for current and next four years):	ment operations							
(describe in de	tall for current and next four years).								
	SECTION D - EMPLO								
As	s per federal guidelines, each \$92,000 of a	appropriation funds one FTE Job							
Number of Full	Time Equivalent (FTE) Jobs Funded:	N/A							
	SECTION E - EXPECTED DESIGN	WORK PROVIDER							
County Staff	Consultant	X Not Applicable							
Prepared by:	Norma V. Drummond								
Title:	Commissioner 3	Reviewed By:							
Department:	Planning	Budget Director							
Date:	3/18/21	Date: $3 \partial \partial \partial$							
		·							





Department of Planning 432 Michaelian Office Building 148 Martine Avenue White Plains, NY 10601

TO:

Honorable George Latimer

County Executive

FROM:

Norma V. Drummond

Commissioner

DATE:

March 22, 2021

SUBJECT:

Acquisition of Real Property – 60 & 76 Point Street and 81 Ravine

Avenue, City of Yonkers

Pursuant to Section 191.41 of the County Charter, submitted herewith is the required report of the Commissioner of Planning on the proposed acquisition and subsequent conveyance of +/-1.38 acres of real property located at 60 & 76 Point Street and 81 Ravine Avenue in the City of Yonkers (the "City"), identified on the City tax maps as Section 2, Block 2114, Lots: 17, 20.35 and 38 (the "Property"). In addition to these parcels, The Development Property (defined below) will also include approximately +/- 1.17 acres of real property located at 50 Point Street, 56 Ravine Avenue, 58 Ravine Avenue, 60 Ravine Avenue, 63 Ravine Avenue, 64 Ravine Avenue, 66 Ravine Avenue, 67 Ravine Avenue, 68 Ravine Avenue, 69 Ravine Avenue, 70 Ravine Avenue, 72 Ravine Avenue, 74 Ravine Avenue, 78 Ravine Avenue, 80 Ravine Avenue, 83 Ravine Avenue, and 85 Ravine Avenue, which are, or will be owned by the City of Yonkers Industrial Development Agency, which will transfer these sites to the Developer via a Land Disposition Agreement (combined with the County acquired parcels to be collectively referred to as the "Development Property") for the purpose of creating 146 affordable (the housing "Affordable **AFFH** Units"), including units superintendent's unit that will affirmatively further fair housing ("AFFH"). A portion of these units, 44, will be set aside for seniors aged 55 and older. The development will also provide approximately 179 parking spaces for residents.

The County of Westchester ("the County") intends to finance a portion of the purchase of the Property from the current owner in an amount not to exceed \$5,000,000 as a part of Capital Project BPL30 New Homes Land Acquisition II. The County and the City will file, or cause to be filed, a Declaration of Restrictive Covenants on the Development Property to require that the Affordable AFFH Units are marketed and leased in accordance with an approved affirmative fair housing marketing plan and will remain available to eligible households for a period of not less than 50 years. The County will then convey ownership of the Property to Point and Ravine, LLC (the "Developer"), its successors or assigns, for One Dollar (\$1.00).

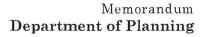
The Developer proposes to construct a new 6-story building and three townhouse style buildings, each 3 stories in height on the Property that will include a mix of affordable one, two and three bedroom rental apartments that will be leased to households who earn at or below 40% and up to 80% of the area median income (collectively the "Development").

I recommend funding for acquisition and conveyance of the Property for the following reasons:

- 1. The acquisition of this Property will advance the County's efforts to provide fair and affordable housing;
- 2. The acquisition and subsequent conveyance of the Property to develop fair and affordable housing is consistent with development policies adopted by the County Planning Board as set forth in Westchester 2025 Context for County and Municipal Planning in Westchester County and Policies to Guide County Planning, adopted May 6, 2008, and amended January 5, 2010, and the recommended strategies set forth in Patterns for Westchester: The Land and the People, adopted December 5, 1995;
- 3. The Development is proposed to include green technology, such as energy efficient appliances, lighting and heating systems and water conserving fixtures. The Development is designed to meet the green building standards of both LEED v4 and EPA Energy Star Multifamily New Construction Program.;
- 4. The Development is consistent with the land use policies and regulations of the City of Yonkers; and
- 5. On December 1, 2020, the County Planning Board adopted a resolution to recommend County financing towards the purchase the Property to support the Development.

NVD/lg

cc: Kenneth Jenkins, Deputy County Executive Joan McDonald, Director of Operations John M. Nonna, County Attorney Gary Friedman, Director of Real Estate Westchester County Planning Board





TO:

Leonard Gruenfeld, Program Administrator

Division of Housing & Community Development

FROM:

David S. Kvinge, AICP, RLA, CFM

Director of Environmental Planning

DATE:

March 12, 2021

SUBJECT:

STATE ENVIRONMENTAL QUALITY REVIEW FOR

BPL30 NEW HOMES LAND ACQUISITION II POINT & RAVINE APARTMENTS, YONKERS

Pursuant to your request, Environmental Planning staff has reviewed the above referenced project with respect to the State Environmental Quality Review Act and its implementing regulations, 6 NYCRR Part 617 (SEQR).

The action involves the provision of County funding under capital project BPL30 - New Homes Land Acquisition II (ID#1630) - to facilitate the acquisition of approximately 1.38 acres of property at 60 and 76 Point Street and 81 Ravine Avenue and the transfer of approximately 1.17 acres of City-owned property--located at 50 Point St and 56, 58, 60, 63, 64, 66, 67, 68, 69, 70, 72, 74, 78, and 80 Ravine Avenue--by the City of Yonkers to a developer who will create a total of approximately 146 units of rental housing, that affirmatively furthers fair housing, on these properties The development will include one 6-story building and three 3-story townhouse buildings with approximately 179 onsite parking spaces.

Pursuant to SEQR, the City of Yonkers Zoning Board of Appeals (Yonkers ZBA) classified this project as an Unlisted action. On July 10, 2020, the Yonkers ZBA issued a notice of intent to serve as lead agency and circulated Part 1 of a Full Environmental Assessment Form. On August 18, 2020, the Yonkers ZBA issued a Negative Declaration for the project. Since the City undertook coordinated review and the County of Westchester was included in the coordinated review process, then, in accordance with section 617.6(b)(3), no further environmental review is required by the County.

Please do not hesitate to contact me if you have any questions regarding this matter.

DSK/cnm

cc: Norma Drummond, Commissioner

Anthony Zaino, Assistant Commissioner

William Brady, Chief Planner

Claudia Maxwell, Associate Environmental Planner

RESOLUTION 2020-20

WESTCHESTER COUNTY PLANNING BOARD

New Homes Land Acquisition II
Capital Project Funding Request
50 & 60 Point Street, 47-51 Ravine Avenue, 48-50 Ravine Avenue, 63-75 Ravine Avenue,

78-80 Ravine Avenue, 80-85 Ravine Avenue,
City of Yonkers

WHEREAS, the County of Westchester (the "County") has established Capital Project BPL30 New Homes Land Acquisition II ("NHLA") to assist in the acquisition of property associated with the development and preservation of fair and affordable housing; and

WHEREAS, Point and Ravine LLC c/o Conifer Realty, LLC (the "Developer"), its successors or assigns, desires to develop the real property located at 50 & 60 Point Street; 47-51 Ravine Avenue; 48-50 Ravine Avenue; 63-75 Ravine Avenue; 78-80 Ravine Avenue; 80-85 Ravine Avenue; in the City of Yonkers (the "City"), identified on the tax maps as Section 2, Block 2114, Lots: 3.51, 17, 20, 20.35, 36, 37, 38, 41, 42, 43, 45, 53 and Section 2, Block 2115, Lots: 1, 2, 5, 6, 7, 8, 10, 11, 12, 13, 14, 16, 17 and 24 (the "Property") to create 146 affordable residential units that will affirmatively further fair housing ("AFFH"; collectively the "Affordable AFFH Units") and approximately 179 parking spaces (collectively the "Development"). and

WHEREAS, the County proposes to purchase the Property from the owner of record, for a not to exceed amount of \$5,000,000 with funds from NHLA and subsequently convey the Property to the Developer for One (\$1.00) Dollar to underwrite the cost of the land; and

WHEREAS, upon acquisition, the County will file a Declaration of Restrictive Covenants to require that the Affordable AFFH Units constructed on the Property be leased to households who earn at or below 40% and up to 90% of the Westchester County Area Median Income ("AMI"); and

WHEREAS, the County will transfer ownership of the Property to the Developer to construct a mix of one-, two- and three-bedroom apartments to be leased to eligible households, pursuant to an approved Affirmative Fair Housing Marketing Plan, for a minimum of 50 years; and

WHEREAS, in furtherance of the above, the County Executive will be submitting legislation to the Board of Legislators to amend Capital Project BPL30 NHLA II to add the Property, 50 & 60 Point Street; 47-51 Ravine Avenue; 48-50 Ravine Avenue; 63-75 Ravine Avenue, 78-80 Ravine Avenue; and 80-85 Ravine Avenue; City of Yonkers, and authorize bonding in a not to exceed amount of \$5,000,000 to develop the Property; and

WHEREAS, the Development is subject to approvals by the City of Yonkers; and

WHEREAS, the funding to support the development of the Affordable AFFH Units is consistent with and reinforces Westchester 2025 - Policies to Guide County Planning, the County Planning Board's adopted long-range land use and development policies, by contributing to the development of "a range of housing types" "affordable to all income levels"; and

WHEREAS, the staff of the County Department of Planning have reviewed the proposal and recommend the requested funding associated with acquisition of the Property; and

RESOLVED, that the Westchester County Planning Board after completing a review of the physical planning aspects of the Affordable AFFH Units, subject to an appraisal, recommends that the County provide financial assistance in a not-to-exceed amount of \$5,000,000 from BPL30 NHLA II for property acquisition; and be it further

RESOLVED, that the Westchester County Planning Board amends its report on the 2020 Capital Project requests to include 50 & 60 Point Street; 47-51 Ravine Avenue; 48-50 Ravine Avenue; 78-80 Ravine Avenue; 80-85 Ravine Avenue; and 63-75 Ravine Avenue in the City of Yonkers, as a new component project in Capital Project BPL30 under the heading of Buildings, Land and Miscellaneous.

Adopted this 1st day of December 2020.

AN ACT authorizing the County of Westchester to purchase approximately +/-1.38 acres of real property located at 60 & 76 Point Street and 81 Ravine Avenue in the City of Yonkers and to subsequently convey said property, as well as authorizing the County to grant and accept any property rights necessary in furtherance thereof, for the purpose of creating 146 affordable rental units, that will affirmatively further fair housing and remain affordable for a period of not less than 50 years.

NOW, THEREFORE, BE IT ENACTED by the members of the Board of Legislators of the County of Westchester as follows:

SECTION 1. The County of Westchester (the "County") is hereby authorized to purchase from the current owner(s) of record approximately +/- 1.38 acres of real property located at 60 & 76 Point Street and 81 Ravine Avenue (the "Property") to construct 146 affordable rental housing units including one superintendent's unit that will affirmatively further fair housing (the "Affordable AFFH Units") as set forth in 42 U.S.C. Section 5304(b)(2). A portion of these units, 44, will be set aside for seniors aged 55 and older. The Development Property (defined below) will also include approximately +/- 1.17 acres of real property located at 50 Point Street, 56 Ravine Avenue, 58 Ravine Avenue, 60 Ravine Avenue, 63 Ravine Avenue, 64 Ravine Avenue, 66 Ravine Avenue, 67 Ravine Avenue, 68 Ravine Avenue, 69 Ravine Avenue, 70 Ravine Avenue, 72 Ravine Avenue, 74 Ravine Avenue, 78 Ravine Avenue, 80 Ravine Avenue, 83 Ravine Avenue, and 85 Ravine Avenue, which are, or will be owned by the City of Yonkers Industrial Development Agency, which will transfer these sites to the Developer via a Land Disposition Agreement (combined with the County acquired parcels to be collectively referred to as the "Development Property").

- §2. The County is hereby authorized to contract to pay an amount not to exceed FIVE MILLION DOLLARS (\$5,000,000) to purchase the Property.
- §3. The County is hereby authorized to convey the Property to Point and Ravine, LLC, its successors or assigns, for ONE DOLLAR (\$1.00) to construct the 146 Affordable AFFH Units including one superintendent's unit that will be marketed and leased to households earning at or below 40% and up to 80% of the Westchester County area median income, that will remain affordable for a period of not less than fifty (50) years, and will be marketed and leased in accordance with an approved affirmative fair housing marketing plan, noting that the income limits are subject to change based on the median income levels at the time of initial occupancy and subsequent occupancies, as established by the U.S. Department of Housing and Urban Development.
- §4. The County is hereby authorized to grant and accept any and all property rights necessary in furtherance hereof.
- §5. The transfers of the Property shall be by such deeds as approved by the County Attorney.
- §6. The County Executive or his duly authorized designee is hereby authorized and empowered to execute all instruments and to take all action necessary and appropriate to effectuate the purposes hereof.
 - §7. This Act shall take effect immediately.

ACT NO.47-2021

BOND ACT AUTHORIZING THE ISSUANCE OF \$5,000,000 BONDS OF THE COUNTY OF WESTCHESTER, OR SO MUCH THEREOF AS MAY BE NECESSARY, TO FINANCE THE COST OF THE PURCHASE OF REAL PROPERTY LOCATED AT 60 AND 76 POINT STREET AND 81 RAVINE AVENUE, IN THE CITY OF YONKERS, IN ORDER TO AFFIRMATIVELY FURTHER FAIR HOUSING ("AFFH") PURSUANT TO THE COUNTY'S NEW HOMES LAND ACQUISITION II CAPITAL PROJECT (BPL30); STATING THE ESTIMATED MAXIMUM COST THEREOF IS \$5,000,000; STATING THE PLAN OF FINANCING SAID COST INCLUDES THE ISSUANCE OF \$5,000,000 BONDS HEREIN AUTHORIZED; AND PROVIDING FOR A TAX TO PAY THE PRINCIPAL OF AND INTEREST ON SAID BONDS (Adopted , 2021)

BE IT ENACTED BY THE COUNTY BOARD OF LEGISLATORS OF THE COUNTY OF WESTCHESTER, NEW YORK (by the affirmative vote of not less than two-thirds of the voting strength of said Board), AS FOLLOWS:

Section 1. Pursuant to the provisions of the Local Finance Law, constituting Chapter 33-a of the Consolidated Laws of the State of New York (the "Law"), the Westchester County Administrative Code, being Chapter 852 of the Laws of 1948, as amended, and other laws applicable thereto, bonds of the County in the aggregate amount of \$5,000,000, or so much thereof as may be necessary, are hereby authorized to be issued to finance the cost of the purchase of approximately 1.38 acres of real property located at 60 and 76 Point Street and 81 Ravine Avenue, in the City of Yonkers (the "AFFH Property") from the current owner(s) of record at a cost of

\$5,000,000, including acquisition and settlement costs, in order to support the construction of affordable housing units that will affirmatively further fair housing ("AFFH"); the County will file, or cause to be filed, a Declaration of Restrictive Covenants in the Westchester County Clerk's office requiring that the AFFH Property remain affordable for a period of not less than 50 years. The funding requested herein is in support of the construction of 146 affordable AFFH rental units and 179 parking spaces for residents at the aggregate estimated maximum cost of \$5,000,000 for said land acquisition. Such property shall be acquired by the County, subjected to a declaration of restrictive covenants and subsequently conveyed to Point and Ravine, LLC (the "Developer"), its successors or assigns. The Developer will construct 146 affordable AFFH rental units and 179 parking spaces for residents on the AFFH Property (the "Development"). It is anticipated that additional sites adjacent to the AFFH Property will be acquired by the Developer from the City of Yonkers and a portion of the AFFH project will be located on such additional sites. The County's acquisition of the AFFH Property is set forth in the County's Current Year Capital Budget, as amended. To the extent that the details set forth in this act are inconsistent with any details set forth in the Current Year Capital Budget of the County and the Statement of Need, such Budget and Statement of Need shall be deemed and are hereby amended. The estimated maximum cost of said object or purpose, including preliminary costs and costs incidental thereto and the financing thereof, is \$5,000,000. The plan of financing includes the issuance of \$5,000,000 bonds herein authorized, and any bond anticipation notes issued in anticipation of the sale of such bonds, and the levy and collection of a tax on taxable real property in the County to pay the principal of and interest on said bonds and notes.

Section 2. The period of probable usefulness for which said \$5,000,000 bonds are

authorized to be issued, within the limitations of Section 11.00 a. 21 of the Law, is thirty (30) years.

Section 3. The County intends to finance, on an interim basis, the costs or a portion of the costs of said object or purpose for which bonds are herein authorized, which costs are reasonably expected to be reimbursed with the proceeds of debt to be incurred by the County, pursuant to this Bond Act, in the maximum amount of \$5,000,000. This Act is a declaration of official intent adopted pursuant to the requirements of Treasury Regulation Section 1.150-2.

Section 4. The estimate of \$5,000,000 as the estimated maximum cost of the aforesaid object or purpose is hereby approved, and as the amount of bonds herein authorized is not in excess of \$10,000,000, this Act is not subject to referendum.

Section 5. Subject to the provisions of this Act and of the Law, and pursuant to the provisions of section 30.00 relative to the authorization of the issuance of bond anticipation notes and the renewals thereof, and of sections 50.00, 56.00 to 60.00 and 168.00 of said Law, the powers and duties of the County Board of Legislators relative to authorizing the issuance of any notes in anticipation of the sale of the bonds herein authorized, and the renewals thereof, relative to providing for substantially level or declining annual debt service, relative to prescribing the terms, form and contents and as to the sale and issuance of the bonds herein authorized, and of any notes issued in anticipation of the sale of said bonds and the renewals of said notes, and relative to executing agreements for credit enhancement, are hereby delegated to the Commissioner of Finance of the County, as the chief fiscal officer of the County.

Section 6. Each of the bonds authorized by this Act and any bond anticipation notes issued in anticipation of the sale thereof shall contain the recital of validity prescribed by section 52.00 of said Local Finance Law and said bonds and any notes issued in anticipation of said bonds

shall be general obligations of the County of Westchester, payable as to both principal and interest by general tax upon all the taxable real property within the County. The faith and credit of the County are hereby irrevocably pledged to the punctual payment of the principal of and interest on said bonds and any notes issued in anticipation of the sale of said bonds and the renewals of said notes, and provision shall be made annually in the budgets of the County by appropriation for (a) the amortization and redemption of the notes and bonds to mature in such year and (b) the payment of interest to be due and payable in such year.

Section 7. The validity of the bonds authorized by this Act and of any notes issued in anticipation of the sale of said bonds, may be contested only if:

- (a) such obligations are authorized for an object or purpose for which the County is not authorized to expend money, or
- (b) the provisions of law which should be complied with at the date of the publication of this Act or a summary hereof, are not substantially complied with,
 and an action, suit or proceeding contesting such validity, is commenced within twenty days after
 the date of such publication, or
- (c) such obligations are authorized in violation of the provisions of the Constitution.

 Section 8. This Act shall take effect in accordance with Section 107.71 of the

 Westchester County Charter.

* * *

CAPITAL PROJECT FACT SHEET

Project ID:* BPL30	× CBA	Fact Sheet Date:* 02-05-2021
Fact Sheet Year:* 2021	Project Title:* NEW HOMES LAND ACQUISITION II	Legislative District ID:
Category* BUILDINGS, LAND & MISCELLANEOUS	Department:* PLANNING	CP Unique ID: 1630

Overall Project Description

This is a continuation of project BPL10 New Homes Land Acquisition Fund (NHLA). NHLA provides funds to acquire property for the construction of fair and affordable housing. The purpose of the Fund is to increase the inventory of available properties for fair and affordable housing development. In addition to the acquisition cost of properties, other costs associated with, and often required for, site acquisition may be considered eligible costs to be funded through the NHLA program. Such associated costs may include, but are not limited to, closing costs, appraisals, property surveys, environmental assessments, hazardous materials reports and demolition of existing structures. Demolition may be particularly critical in the County's urban areas where existing structures need to be removed to allow construction of fair and affordable units. Funds can be used in all municipalities. This is a general fund, specific projects are subject to a Capital Budget Amendment.

☐ Best Management Practices	☐ Energy Efficiencies	☐ Infrastructure
☐ Life Safety	☐ Project Labor Agreement	Revenue
☐ Security	▼ Other	

FIVE-YEAR CAPITAL PROGRAM (in thousands)

	Estimated Ultimate Total Cost	Appropriated	2021	2022	2023	2024	2025	Under Review
Gross	72,700	37,700	10,000	5,000	5,000	5,000	5,000	5,000
Less Non-County Shares	0	0	0	0	0	0	0	0
Net	72,700	37,700	10,000	5,000	5,000	5,000	5,000	5,000

Expended/Obligated Amount (in thousands) as of: 23,654

Current Bond Description: Bonding is requested to finance the acquisition of approximately 2.83 acres of real property located at 60 and 76 Point Street and 81 Ravine Avenue in the City of Yonkers and identified on the tax maps as Section 2; Block 2114; Lots 17, 20.35 and 38 (the "Property") in order to construct 146 units of rental housing (includes one employee unit) that will Affirmatively Further Fair Housing (the "Affordable AFFH Units"). A portion of these units, 44, will be set aside for seniors aged 55 and older. The Development will also include 179 parking spaces for residents.

Additional sites adjacent to the Property will be acquired from the City of Yonkers and will house a portion of the residential Development. As part of this acquirities and the Developer construct 52 municipal parking spaces on

city owned parcels and along the right of way. This acquisition and work will be financed separately.

Financing Plan for Current Request:

Non-County Shares:	\$ 0	
Bonds/Notes:	5,000,000	
Cash:	0	
Total:	\$ 5,000,000	

SEQR Classification:

UNLISTED

Amount Requested:

5,000,000

Comments:

A Capital Budget Amendment ("CBA") is requested to add the property to Capital Projects BPL30 and to authorize the County to purchase the vacant land from the current owner for an amount not to exceed \$5,000,000 to support the construction of a six story and three townhouse style residential buildings each 3 stories in height that together will have 146 Affordable AFFH rental units (including one employee unit) and 179 parking spaces for residents. Upon acquisition, the County will file a Declaration of Restrictive Covenants to require that the units will be marketed to households who earn less than 40% and up to 80% of County Area Median Income for a period of no less than 50 years, and further that the units will be leased and marketed to eligible households under an approved Affordable Housing Marketing plan. The County will then convey ownership to Point and Ravine, LLC (the "Developer") its successors or assigns for one dollar (\$1.00).

Energy Efficiencies:

THE BUILDINGS WILL BE CONSTRUCTED WITH SUSTAINABLE MATERIALS/RENEWABLE RESOURCES, ENERGY EFFICIENT APPLICANCES, LIGHTING, HEATING SYSTEMS AND WATER-CONSERVING FIXTURES. THE DEVELOPMENT IS DESIGNED TO MEET THE STANDARDS OF BOTH LEED V4 AND ENERGY STAR

Appropriation History:

Year	Amount	Description
2014	5,000,000	CONTINUATION OF THIS PROJECT
2016	2,500,000	CONTINUATION OF THIS PROJECT
2017	7,200,000	LAND ACQUISITION FOR MT HOPE PLAZA FOR MT HOPE COMMUNITY REDEVELOPMENT CORP, LOCATED AT 65 LAKE ST. WHITE PLAINS AND CONTINUATION OF THIS PROJECT.
2018	8,000,000	CONTINUATION OF THIS PROJECT.
2019	5,000,000	CONTINUATION OF THIS PROJECT
2020	10,000,000	CONTINUATION OF THIS PROJECT
2021	10,000,000	CONTINUATION OF THIS PROJECT

Total Appropriation History:

47,700,000

Financing History:

Year	Bond Act #	Amount	Issued	Description
15	240	0	0	
15	235	1,840,000	1,830,000	ACQUISITION OF 80 BOWMAN AVENUE, VILLAGE OF RYE BROOK
15	204	460,000	460,609	147, 165 AND 175 RAILROAD AVENUE, BEDFORD HILLS ACQUISITION
15	267	284,000	284,376	ACQUISITION OF 322 KEAR STREET, YORKTOWN HEIGHTS
16	59	210,800	211,079	5 STANLEY AVE - OSSINING
16	50	228,800	207,287	112 VILLAGE RD YORKTOWN
16	53	219,050	0	18 MINKEL RD OSSINING
16	56	400,220	388,541	9 WATSON ST-CORTLANDT
16	24	353,000	290,732	104 PINE STREET, CORTLANDT- COST OF ACQUISITION
16	231	2,009,980	1,999,980	200 READER'S DIGEST ROAD CHAPPAQUA AFFIRMATIVELY FURTHERING AFFORDABLE HOUSING AMEND
16	18	385,000	0	164 PHYLLIS COURT, YORKTOWN - COST OF ACQUISITION
16	21	197,000	191,659	27 WALDEN COURT, UNIT #M YORKTOWN - COST OF ACQUISITION
17	142	2,600,000	0	ACQUISITION OF LAND LOCATED ON ROUTE 22 IN LEWISBORO
17	209	0	0	PURCHASE OF LAND AT 501 BROADWAY IN VILLAGE OF BUCHANAN
17	172	1,250,000	1,250,000	ACQUISITION OF LAND AT 1847 CROMPOND ROAD PEEKSKILL
18	77	2,100,000	1,443,000	PURCHASE OF LAND LOCATED AT 65 LAKE STREET IN WHITE PLAINS FOR FAIR HOUSING
18	123	787,500	814,196	PURCHASE PROPERTY AT 5 HUDSON STREET IN YONKERS TO PRESERVE AFFORDABLE AFFH RENTAL UNITS
18	155	0	0	PURCHASE PROPERTY TO SUPPORT DEVLOPMENT OF AFFORDABLE HOUSING UNITS IN NEW ROCHELLE
18	159	1,000,000	1,000,000	PURCHASE OF PROPERTY LOCATED AT HALSTEAD AVENUE TO SUPPORT DEVELOPMENT OF AFFORDABLE HOUSING
18	186	3,000,000	3,000,000	PURCHASE OF REAL PROPERTY AT 25 SOUTH REGENT STREET IN PORT CHESTER TO FURTHER FAIR HOUSING
19	68	1,765,000	1,765,000	PURCHASE AND SUBSEQUENT CONVEYANCE OF PROPERTY LOCATED AT 227 ELM STREET IN YONKERS
19	70	5,225,000	5,225,000	PURCHASE PROPERTY TO SUPPORT DEVLOPMENT OF AFFORDABLE HOUSING UNITS IN NEW ROCHELLE
19	150	2,340,000	2,419,325	PURCHASE OF REAL PROPERTY LOCATED AT 645 MAIN STREET IN PEEKSKILL, FOR FAIR HOUSING
19	182	1,375,000	0	
19	171	306,000	0	FINANCE THE PURCHASE OF REAL PROPERTY, INCLUDING THREE UNIT RENTAL BUILDING AT 162 LINCOLN

03-18-2021 02:50:06 PM

5,000,000

0 AFFORDABLE HOUSING DEVELOPMENT 62 MAIN STREET, TARRYTOWN

Total Financing History:

206

33,336,350

Recommended By:

Department of Planning

WBB4

Date

02-22-2021

Department of Public Works

RJB4

Date

02-22-2021

Budget Department

LMY1

Date

02-25-2021

Requesting Department

WBB4

Date

02-25-2021

NEW HOMES LAND ACQUISITION II (BPL30)

User Department:

Planning

Managing Department(s):

Planning;

Estimated Completion Date:

TBD

Planning Board Recommendation: Project approved in concept but subject to subsequent staff review.

FIVE YEAR CAPITAL PROGRAM (in thousands)									
	Est Ult Cost	Appropriated	Exp / Obl	2021	2022	2023	2024	2025	Under Review
Gross	72,700	37,700	23,654	10,000	5,000	5,000	5,000	5,000	5,000
Non County Share			(289)						
Total	72,700	37,700	23,365	10,000	5,000	5,000	5,000	5,000	5,000

Project Description

This is a continuation of project BPL10 New Homes Land Acquisition Fund (NHLA). NHLA provides funds to acquire property for the construction of fair and affordable housing. The purpose of the Fund is to increase the inventory of available properties for fair and affordable housing development. In addition to the acquisition cost of properties, other costs associated with, and often required for, site acquisition may be considered eligible costs to be funded through the NHLA program. Such associated costs may include, but are not limited to, closing costs, appraisals, property surveys, environmental assessments, hazardous materials reports and demolition of existing structures. Demolition may be particularly critical in the County's urban areas where existing structures need to be removed to allow construction of fair and affordable units. Funds can be used in all municipalities. This is a general fund, specific projects are subject to a Capital Budget Amendment.

Current Year Description

The current year request funds the continuation of this project.

Current Year Financing Plan

Year	Bonds	Cash	Non County Shares	Total
2021	10,000,000			10,000,000

Impact on Operating Budget

The impact on the Operating Budget is the debt service associated with the issuance of bonds.

٩	D	D	r	O	D	ri	a	ti	a	n	ŀ	łi	S	to	ry	,

	Year	Amount	Description	Status
	2014	5,000,000	Continuation of this project	IN PROGRESS
	2016	2,500,000	Continuation of this project	IN PROGRESS
	2017		Land acquisition for Mt Hope Plaza for Mt Hope Community Redevelopment Corp, located at 65 Lake St. White Plains and continuation of this project.	IN PROGRESS
ļ	2018	8,000,000	Continuation of this project.	IN PROGRESS
	2019	5,000,000	Continuation of this project	IN PROGRESS
	2020	10,000,000	Continuation of this project	PARTIALLY IN PROGRESS
	Total	37,700,000		

NEW HOMES LAND ACQUISITION II (BPL30)

Prior Appropriations			
	Appropriated	Collected	Uncollected
Bond Proceeds	37,700,000	22,780,784	14,919,216
Others		289,010	(289,010)
Total	37,700,000	23,069,794	14,630,206

			d	horize	onds Aut
Balance	Amount Sold	Date Sold	Amount	ct	Bond A
(609)	388,647	12/15/17	460,000	15	204
	71,360	12/15/17			
	603	12/15/17			
10,000	1,830,000	12/15/16	1,840,000	15	235
				15	240
(376)	239,947	12/15/17	284,000	15	267
	44,057	12/15/17			
	372	12/15/17			
385,000			385,000	16	18
5,341	191,659	12/15/16	197,000	16	21
62,268	290,732	12/15/16	353,000	16	24
11,679	327,838	12/15/17	400,220	16	56
	60,194	12/15/17			
	509	12/15/17			
(279)	178,102	12/15/17	210,800	16	59
	32,701	12/15/17			
	276	12/15/17			
21,513	174,902	12/15/17	228,800	16	50
	32,114	12/15/17			
	271	12/15/17			
219,050			219,050	16	53
10,000	1,999,980	12/15/16	2,009,980	16	231
2,600,000			2,600,000	17	142
	1,250,000	12/10/18	1,250,000	17	172
				17	209
657,000	1,205,036	12/10/19	2,100,000	18	77
	237,964	12/10/19			
(26,696)	690,728	10/28/20	787,500	18	123
	96,780	10/28/20			
	26,688	10/28/20			
				18	155
	835,090	12/10/19	1,000,000	18	159
	164,910	12/10/19			

NEW HOMES LAND ACQUISITION II (BPL30)

206	20	-,,			
	20	5,000,000			5,000,000
182	19	1,375,000			1,375,000
171	19	306,000			306,000
			10/28/20	79,302	
			10/28/20	287,575	
150	19	2,340,000	10/28/20	2,052,449	(79,325)
			12/10/19	861,652	
70	19	5,225,000	12/10/19	4,363,348	
			12/10/19	291,065	
68	19	1,765,000	12/10/19	1,473,935	
			12/10/19	494,729	
186	18	3,000,000	12/10/19	2,505,271	
	68 70 150	68 19 70 19 150 19 171 19	68 19 1,765,000 70 19 5,225,000 150 19 2,340,000 171 19 306,000	12/10/19 68 19 1,765,000 12/10/19 12/10/19 70 19 5,225,000 12/10/19 12/10/19 150 19 2,340,000 10/28/20 10/28/20 10/28/20 171 19 306,000	12/10/19 494,729 12/10/19 1,473,935 12/10/19 291,065 12/10/19 291,065 12/10/19 4,363,348 12/10/19 861,652 150 19 2,340,000 10/28/20 2,052,449 10/28/20 287,575 10/28/20 79,302

50 & 60 Point Street; 47-51 Ravine Avenue; 48-50 Ravine Avenue; 63-75 Ravine Avenue; 78-80 Ravine Avenue; 80-85 Ravine Avenue; Yonkers, New York 10701

Development:	50 & 60 Point Street; 47-51 Ravine Avenue; 48-50 Ravine Avenue; 63-75 Ravine Avenue; 78-80 Ravine Avenue; and 80-85 Ravine Avenue; Yonkers, New York 10701
Applicant:	Point and Ravine, LLC C/O Conifer Realty, LLC 1000 University Avenue, Suite 500 Rochester, New York 14607
Development Overviewi	Point and Ravine, LLC, its successors or assigns, (the "Developer") proposes to construct four new buildings on the approximately 2.83 acre site at 50 & 60 Point Street; 47-51 Ravine Avenue; 48-50 Ravine Avenue; 63-75 Ravine Avenue; 78-80 Ravine Avenue; and 80-85 Ravine Avenue; in the City of Yonkers (the "Property"). This Developer will construct a new 6-story building and three townhouse style buildings, each 3 stories in height that together will have 146 units with approximately 179 parking spaces located either under or in the rear of the residential buildings (the "Development"). A portion of these units, 44, will be set aside for seniors aged 55 and older.
	The Development will include 3 studio, 88 one-bedroom; 51 two-bedroom and 4 three-bedroom units. All 145-rental units will be available to eligible households that earn at or below 40% and up to 80% of AMI; all of the units will affirmatively further fair housing ("AFFH"). One unit will be a superintendent's unit (collectively the "Affordable AFFH Units"). The Development will also include two community rooms (one for family residents and one for the senior residents), lounge, gym, outdoor rooftop seating area, management/maintenance offices and on-site laundry services. Approximately 179 parking spaces will be constructed on-site.
	The Developer is purchasing several of the lots from the City of Yonkers (the "City"). Per the Land Disposition Agreement ("LDA") with the City for several of the parcels that make up the Development site, the Development will be responsible for the rehabilitation of the adjacent Irving Park, which will include walking paths, seating areas and areas for the future development of community gardens. In addition, the Developer is required to construct approximately 52 municipal parking spaces on city owned property at 47 and 48 Ravine Avenue and within the right of way on Barthold and View Street adjacent to Irving Park. These approximately 52 spaces will be financed separately and will be operated and maintained by the Yonkers Parking Authority.
	Environmental remediation of the site will occur and will include the removal of all contaminated soils. Thereafter, construction will begin on the new 6-story building along with the three new 3-story buildings with a total of 161,701 square feet.
	The Development will be constructed with sustainable materials/renewable resources and designed to incorporate high efficiency building systems, appliances

50 & 60 Point Street; 47-51 Ravine Avenue; 48-50 Ravine Avenue; 63-75 Ravine Avenue; 78-80 Ravine Avenue; 80-85 Ravine Avenue; Yonkers, New York 10701

lighting and water-conserving fixtures to reduce operating and maintenance costs, minimize energy consumption and conserve natural resources. The Development is designed to meet the green building standards of both LEED v4 and EPA Energy Star Multifamily New Construction Program.

To support the creation of the Affordable AFFH Units, Westchester County (the "County") will provide a total not to exceed amount of \$5,000,000 through Capital Project BPL30 New Homes Land Acquisition II ("NHLA II") to fund a portion of the acquisition costs.

The County will file a Declaration of Restrictive Covenants to require that the Affordable AFFH Units be marketed and leased pursuant to an approved affirmative fair housing marketing plan to households earning at or below 40% and up to 80% of AMI and will remain affordable for a minimum of 50 years. The average affordability of the units will be approximately 54.93% of AMI.

The Development is finalizing its financing with New York State Homes and Community Renewal ("HCR"), and it will likely be funded with a New York State Housing Finance Agency ("HFA") issuance of tax-exempt and taxable bonds, federal low income housing tax credits, and HFA subsidy loans. The Development will also benefit from brownfields tax credit and City HOME funds. The Development is also expected to benefit from 24 Project Based Section 8 Vouchers allocated by the Municipal Housing Authority for the City of Yonkers. The estimated total Development cost is expected to be approximately \$76.90 Million.

	Program	Amount	Per Unit Cost
County Funds Requested:	BPL30 New Homes Land Acquisition II (NHLA)	\$5,000,000	\$34,247
	TOTAL:	\$5,000,000	\$34,247
Proposed Total Funding:	Sources	Total Project	Per Affordable Unit
	NYS HFA First Mortgage	\$14,400,000	\$98,630
	NYS HCR Subsidy	\$15,435,000	\$105,719
	Federal Low Income Housing Tax Credits	\$32,531,439	\$222,818
	Westchester County New Homes Land Acquisition II	\$5,000,000	\$34,247
	Brownfield Tax Credits	\$5,344,415	\$36,606
	Accrued Interest on HCR Subsidy during Construction	\$1,016,163	\$6,960
	Deferred Developer Fee	\$3,172,615	\$21,730
	Total Sources	\$76,899,632	\$526,710

50 & 60 Point Street; 47-51 Ravine Avenue; 48-50 Ravine Avenue; 63-75 Ravine Avenue; 78-80 Ravine Avenue; 80-85 Ravine Avenue; Yonkers, New York 10701

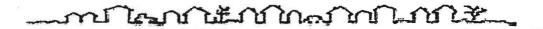
Uses	Total Project	Per Affordable Unit
Acquisition Cost	\$8,845,204	\$60,584
Hard Construction Costs	\$44,457,868	\$304,506
Soft Costs	\$11,682,657	\$81,540
Contingency	\$2,329,226	\$15,099
Reserves and Escrows	\$356,721	\$2,443
Developer Fee	\$9,227,956	\$63,205
Total Uses	\$76,899,632	\$526,710

Universal Design:	The Affordable AFFH Units will comply will identified in Board of Legislators Act #2011		sign Requirements as
Proposed Rents:	Affordable Units - Income Levels	Number of Units	Expected Monthly Rent/Unit
	1-Bedroom @ 40% AMI	21	\$944
	2-Bedroom @ 40% AMI	9	\$1,133
	1-Bedroom @ 50% AMI	21	\$1,180
	1-Bedroom @ 50% AMI (PB Section 8)	9	\$1,619
	2-Bedroom @ 50% AMI	9	\$1,416
	2-Bedroom @ 50% AMI (PB Section 8)	11	\$1,943
	3-Bedroom @ 50% AMI (PB Section 8)	4	\$2,484
	0 Bedroom @ 60% AMI	3	\$1,321
	1-Bedroom @ 60% AMI	30	\$1,416
	2-Bedroom @ 60% AMI	9	\$1,699
	1-Bedroom @ 80% AMI	7	\$1,888
	2-Bedroom @ 80% AMI	12	\$2,266
	1 Bedroom Superintendent @ 80% AMI	1	N/A
	Total Units 40%-80%:	146	
Access to Recreation, Shopping, Transportation and Public Schools	The Development site is conveniently located within a short walk to retail, parks, educational and healthcare facilities and is located near major roadways including U.S. Route 9, the Saw Mill River Parkway and the New York State Thruway (Interstate 87). The Glenwood Train Station, located approximately 0.3 miles from the Development, provides service via the MTA Metro-North Railroad Hudson Line. The Westchester County Bee-Line Bus System provides local transit. The following Bee Line bus routes have stops within one half mile of the Development: 1, 1C,1T, 1W, 2 and 6. The City of Yonkers Department of Parks and Recreation maintains several		
17_11_21	nearby parks and open spaces and offers a vari		

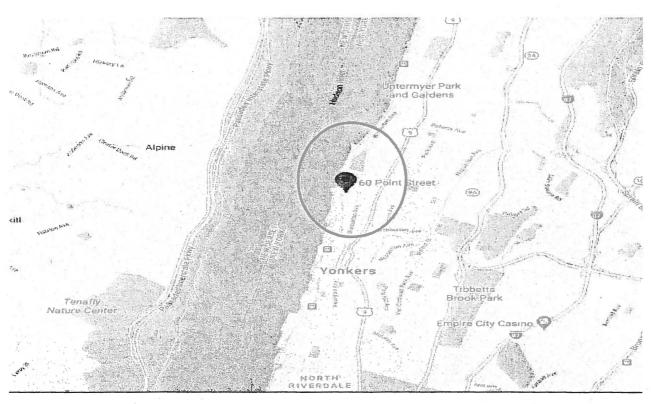
50 & 60 Point Street; 47-51 Ravine Avenue; 48-50 Ravine Avenue; 63-75 Ravine Avenue; 78-80 Ravine Avenue; 80-85 Ravine Avenue; Yonkers, New York 10701


W				
	of these locations are within a short distan	or centers located throughout the City. Two ace of the Development. The Development is located adjacent to Irving Park that will nt.		
	district has thirty-two elementary schools			
Tax Map ID:	Section 2, Block 2114, Lots: 3.51, 17, 20, 20.35, 36, 37, 38, 41, 42, 43, 45 and 53 Section 2, Block 2115, Lots: 1, 2, 5, 6, 7, 8, 10, 11, 12, 13, 14, 16, 17 and 24			
Zoning:	The mid-rise portion of the Development site is located in an A zone (apartment houses, high-density). The low-rise portion of the Development site is located in an MG zone (apartment			
	houses, low-density).			
Variance/Zoning Change:	The City of Yonkers City Council granted a zoning change on February 11, 2020. The City of Yonkers Zoning Board of Appeals granted zoning variances on August 18, 2020.			
Site Plan Approval:	The City of Yonkers Planning Board granted site plan approval on October 14, 2020.			
SEQRA:	The City of Yonkers Zoning Board of Appeals classified the Proposed Development as an Unlisted action, conducted coordinated review and issued a Negative Declaration for the Development on August 18, 2020.			
Flood Plain:	This Development is not located in a designated flood zone, per FEMA FIRM Map #36119C0309F, effective September 28, 2007.			
Site Control:	Point and Ravine LLC is under contract to purchase the property.			
Appraised Value:	Newmark Knight Frank Valuation & Advisory, LLC is preparing an appraisal certified to the County.			
Purchase Price:	\$8,240,204			
Development Site Owner:	City of Yonkers, One Point Street, Inc. and	d Ravine 33 LLC		
Development Team:	Developer:	Attorney/Architect/Engineer:		
Came	Point and Ravine, LLC C/O Conifer Realty, LLC 1000 University Avenue, Suite 500 Rochester, New York 14607 585-324-0500	SLCE Architects 1359 Broadway New York, New York 10018 212-979-8400		
	Attorney:	Marketing Consultant:		
	Susan S. Jennings C/O Conifer Realty, LLC 1000 University Avenue, Suite 500 Rochester, New York 14607 585-324-0500	Housing Action Council, Inc. 55 South Broadway Tarrytown, New York 10591 Rosemarie Noonan, Executive Director 914-332-4144		

50 & 60 Point Street; 47-51 Ravine Avenue; 48-50 Ravine Avenue; 63-75 Ravine Avenue; 78-80 Ravine Avenue; 80-85 Ravine Avenue; Yonkers, New York 10701



Location Map






50 & 60 Point Street; 47-51 Ravine Avenue; 48-50 Ravine Avenue; 63-75 Ravine Avenue; 78-80 Ravine Avenue; 80-85 Ravine Avenue; Yonkers, New York 10701



50 & 60 Point Street; 47-51 Ravine Avenue; 48-50 Ravine Avenue; 63-75 Ravine Avenue; 78-80 Ravine Avenue; 80-85 Ravine Avenue; Yonkers, New York 10701




Site Photographs






50 & 60 Point Street; 47-51 Ravine Avenue; 48-50 Ravine Avenue; 63-75 Ravine Avenue; 78-80 Ravine Avenue; 80-85 Ravine Avenue; Yonkers, New York 10701




Low Rise Development Site with Irving Park in Background and unimproved Barthold Place and View Street (future municipal parking)




50 & 60 Point Street; 47-51 Ravine Avenue; 48-50 Ravine Avenue; 63-75 Ravine Avenue; 78-80 Ravine Avenue; 80-85 Ravine Avenue; Yonkers, New York 10701


__TOURONTAINED


Parking Sites





Proposed Yonkers Municipal Parking Authority Lots (16 spaces & 10 spaces)

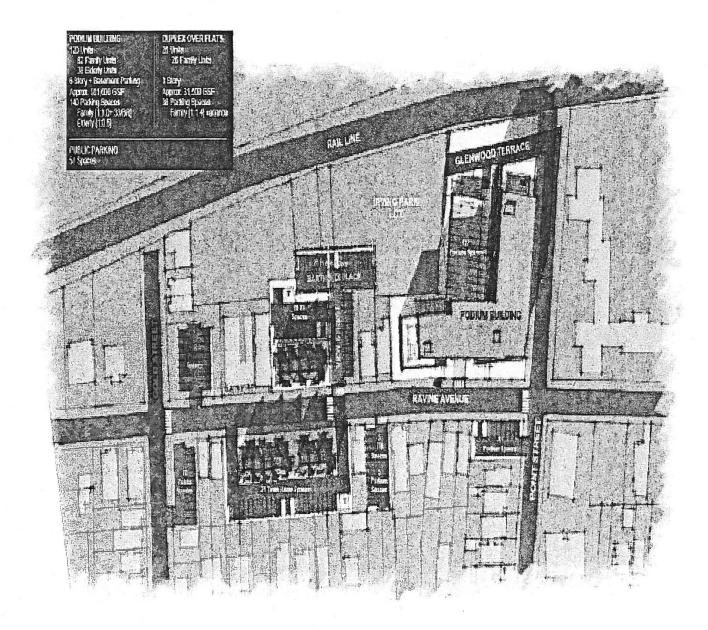




50 & 60 Point Street; 47-51 Ravine Avenue; 48-50 Ravine Avenue; 63-75 Ravine Avenue; 78-80 Ravine Avenue; 80-85 Ravine Avenue; Yonkers, New York 10701



Site Plan



50 & 60 Point Street; 47-51 Ravine Avenue; 48-50 Ravine Avenue; 63-75 Ravine Avenue; 78-80 Ravine Avenue; 80-85 Ravine Avenue; Yonkers, New York 10701



Aerial View / Rendering



STATE OF NEW YORK
)
COUNTY OF WESTCHESTER)

I, the undersigned Clerk of the Board of Legislators of the County of Westchester, New York, DO HEREBY CERTIFY:

That I have compared the annexed extract of the minutes of the meeting of the Board of Legislators of said County, including the Bond Act contained therein, held on April 12, 2021 with the original thereof on file in my office, and that the same is a true and correct transcript therefrom and of the whole of said original so far as the same relates to the subject matters therein referred to.

I FURTHER CERTIFY that all members of said Board had due notice of said meeting.

I FURTHER CERTIFY that, pursuant to Section 103 of the Public Officers Law (Open Meetings Law), said meeting was open to the general public.

I FURTHER CERTIFY that, PRIOR to the time of said meeting, I duly caused a public notice of the time and place of said meeting to be to be given to the following newspapers and/or other news media as follows:

Newspaper and/or other news media

Date Given
April 7, 2021

WVOX FIOS1 News Channel 12 The Journal News Pluma Libre Hometown Media

I FURTHER CERTIFY that PRIOR to the time of said meeting, I duly caused public notice of the time and place of said meeting to be conspicuously posted in the following designated public location(s)on the following dates:

Designated Location(s) of posted notice

Date of Posting April 7, 2021

Sunday Vanderberg, Clerk
Westchester County Board of Legislators

www.westchesterlegislators.com

IN WITNESS WHEREOF, I have hereunto set my hand and affixed the seal of said County Board of Legislators on April 13, 2021.

TEONED OF LEGISLES OF LEGISLES

The foregoing Bond Act was duly put to a vote which resulted as follows:

AYES:

Legislator Jose Alvarado Legislator Nancy Barr Legislator Catherine Borgia Legislator Benjamin Boykin Legislator Terry Clements Legislator Kitley Covill Legislator Margaret Cunzio Legislator Vedat Gashi Legislator Christopher Johnson Legislator Damon Maher Legislator Catherine Parker Legislator MaryJane Shimsky Legislator Colin Smith Legislator David Tubiolo Legislator Ruth Walter Legislator Alfreda Williams Legislator Tyrae Woodson-Samuels

NOES:

ABSENT:

The Bond Act was thereupon declared duly adopted.

APPROVED BY THE COUNTY EXECUTIVE

Date:

STATE OF NEW YORK)	
)	SS
COUNTY OF WESTCHESTER)	

I HEREBY CERTIFY that I have compared the foregoing Act No. 46 - 2021, and (Bond) Act No. 47 - 2021, with the originals on file in my office, and that the same are correct transcripts therefrom, and of the whole, of said original Act, and (Bond) Act, which were duly adopted by the Westchester County Board of Legislators, of the County of Westchester on April 12, 2021, and approved by the County Executive on April 13, 2021.

IN WITNESS WHEREOF, I have hereunto set my hand and affixed the Corporate Seal of said County Board of Legislators on this 15th day of April, 2021.

Malika Vanderberg

The Clerk of the Westchester County Board of Legislators

County of Westchester, New York

