AN ACT to increase and improve Westchester County Water District No. 3 facilities to carry out capital project WD309 at a maximum estimated cost of \$9,800,000 in accordance with the recommendation of the District Report of the Department of Environmental Facilities subject to the permission of the Comptroller of the State of New York

**NOW, THEREFORE, BE IT ENACTED** by the members of the Board of Legislators of the County of Westchester as follows:

Section 1. This Board finds, after holding a public hearing pursuant to Section 268 of Article 5-A of the New York County Law, that the proposed increase in improvement to Westchester County Water District No. 3 ("District"), described as capital project WD309 – Water Storage Facilities and Maintenance Program ("WD309") as set forth in the District Report of the Department of Environmental Facilities dated January 5, 2021("District Report"), at a maximum estimated cost of Nine Million Eight Hundred Thousand Dollars (\$9,800,000), is in the public interest as it is necessary and desirable for the proper maintenance and service of District facilities to ensure the District's continued effective operation in order to provide a continuous, uninterrupted supply of drinking water in compliance with federal, state and local regulatory requirements.

§2. The County of Westchester (the "County"), on behalf of the District is hereby authorized and empowered to proceed with the increase and improvement for the District substantially in accordance with the District Report and the expense shall be assessed against all of the taxable parcels of the County as the District is wholly County owned, subject to the permission of the Comptroller of the State of New York.

- §3. The Clerk of the Board of Legislators shall, within ten (10) days of the enactment of this Act, cause certified copies of this Act to be filed with and recorded in the Office of the County Clerk and shall also file certified copies of this Act with the State Department of Audit and Control in Albany, New York.
- §4. The County Executive or his duly authorized designee is hereby authorized and empowered to execute all instruments and to take all action necessary and appropriate to effectuate the purposes hereof.
  - §5. This Act shall take effect immediately.

## AVERAGE ESTIMATED COSTS FOR COUNTY AND TOWN SPECIAL IMPROVEMENT DISTRICTS

## (EFFECTIVE FOR PROCEEDINGS FOR WHICH A NOTICE OF HEARING IS PUBLISHED FROM JANUARY 1, 2021 THROUGH DECEMBER 31, 2021)

The Comptroller's approval is required if debt is proposed to be issued by a town or county and the "cost of the district or extension" to the "typical property" or, if different, the "typical one or two family home" as stated in the notice of hearing, is above the average estimated cost thresholds listed below.

"Costs" include amounts required to be paid for debt service, operation and maintenance and other charges, including user fees, related to the improvement in the first year following formation of the district or extension, or the increase and improvement of facilities in counties (or, if greater, the first year in which both principal and interest and operation and maintenance will be paid). To ensure accurate calculations of estimated costs, towns and counties should not assume the receipt of federal or state aid in the absence of firm commitments from the appropriate agency. In addition, estimated borrowing costs should be based on the proposed maturity of the obligations and interest rate assumptions derived from market surveys or a letter of commitment. Charges imposed by other governmental entities, such as public authorities or other municipalities, should also be included in the computation. Costs, for this purpose, do not include hook-up fees.

#### TOWN DISTRICTS

The following average estimated costs apply to town special district establishments, extensions or increases in the maximum amount to be expended.<sup>2</sup>

Sewer \$ 696 Water \$ 887

## COUNTY DISTRICT INCREASES AND IMPROVEMENTS

<sup>&</sup>lt;sup>1</sup> For those proceedings that are subject to a permissive referendum requirement, the Comptroller's Office will accept the filing of an application prior to the expiration of the time for filing a petition requesting a referendum or, if a petition is filed, the vote on the proposition. However, no approval order will be granted until after the completion of all such requirements.

<sup>&</sup>lt;sup>2</sup> The Comptroller's approval, if required in the case of an increase in the maximum amount to be expended, may be given only after a public hearing and, in the case of Article 12-A districts, permissive referendum requirements are met.

The following average estimated cost applies to county special district increases and improvements of facilities. Please note that this figure represents only the increased cost to the typical property as a result of the increase and improvement.

Sewer \$ 11

#### OTHER DISTRICTS

For county water and sewer establishments, county water increases and improvements and all other types of districts, there was insufficient data to calculate meaningful average estimated costs. Therefore, any type of district not listed above will be subject to applicable requirements for obtaining the Comptroller's approval, irrespective of the cost to the typical property or home, if debt is proposed to be issued to finance the improvement.

Note that proceedings under Town Law § 202-b to, among other things, repair, improve or replace facilities within an existing town district do not require the Comptroller's consent, except in certain cases within the Adirondack Park (see Town Law § 202-b[5] and Local Finance Law § 104.10[3]).

# County of Westchester Department of Environmental Facilities

# Westchester County Water District No. 3 Capital Project WD309 Water Storage Facilities and Maintenance Program

## **DISTRICT REPORT**

Vincent F. Kopicki, P.E. Commissioner

Dated: January 5, 2021

## I. INTRODUCTION

The Department of Environmental Facilities (the "Department"), on behalf of Westchester County Water District No. 3 (the "District"), previously proposed in its District Report dated August 24, 2015, an increase and improvement of District facilities, which is necessary for the proper maintenance and service of District facilities to ensure the District's continued effective operation in order to provide a continuous, uninterrupted supply of drinking water in compliance with federal, state and local regulatory requirements. At that time, the County Board of Legislators, by Act No. 193-2015, authorized a bond act of the County in an amount not-to-exceed \$500,000 to finance design and construction management for capital project WD309 ("WD309" or "Project") described below. The Department at this time, is seeking to increase the authorized bonding amount by \$9,300,000 to finance the construction portion of WD309. This would bring the total authorized not-to-exceed amount of the bond to \$9,800,000 which is the maximum estimated cost of the Project.

#### WD309 - Water Storage Facilities and Maintenance Program

This capital project provides for maintenance, including but not limited to the inspection, cleaning, repair, recoating and painting of the existing 1.5 million gallon water storage tower for the Grasslands Reservation ("Grasslands") in the District. In addition to the water storage tower rehabilitation and maintenance, other work shall include but not be limited to, asphalt paving of the existing service roadway and required drainage remediation work, housekeeping site work, electrical improvements, piping and valve work and instrumentation.

## II. BACKGROUND

By Act No. 63-1977, the District was duly established pursuant to Article 5-A of the New York County Law ("Article 5-A"). It comprises the territorial limits of the Valhalla Campus at Grasslands. The District provides water to over fifty separate County, State, and private facilities including, but not limited to, the Westchester Medical Center, County Departments of Correction, Public Works and Transportation, Social Services and Emergency Services, the New York Medical College, and the New York State Department of Transportation. The average daily consumption rate for the District is approximately 0.65 million gallons. Consumers of District water are both County and non-County users and are billed for their water consumption and related District costs.

#### III. THE RECOMMENDED PROJECT

This report recommends approval of the construction portion of WD309, which represents an increase and improvement to the facilities of the District.

In 2015, bonding was authorized for design and construction management costs for rehabilitation and capital maintenance of the existing 1.5 million gallon water storage tower at Grasslands, in and for the District. The design is now complete and, pending bonding approval, it is

anticipated that construction will start in 2021 and will take approximately twelve (12) months to complete.

The current bond authorization request, in the amount of \$9,300,000, will finance the construction component of WD309, including rehabilitation and repainting of the District water tower serving Grasslands. Work will also include paving of the existing service roadway, drainage improvements to the existing roadway, miscellaneous site improvements such as fencing and asphalt, electrical improvements, instrumentation and controls, and piping and valve work.

The existing water storage tower was last recoated in 1997 and at that time a cathodic protection system was installed. The life expectancy of a recoated water storage tower with cathodic protection is approximately twenty (20) years. The Department has advised that the outside of the water tank itself has started to rust. In order to maintain the integrity of the tower, it is necessary to address the rusting of the tank. Further, the County Department of Health has determined that it is imperative that the Department complete this rehabilitation Project.

## IV. EFFECT ON COST OF OPERATION

The Department anticipates that WD309 will involve on-going operating costs above the current operating budget for additional power consumption and regular equipment maintenance. The anticipated additional cost is \$5,000 annually. It should also be noted that additional infrastructure improvements to the District will be necessary in the future to comply with regulations and establish the required redundancy.

The District is not a typical district, as it does not consist of any private one or two family homes. It does not include any property owned by individual private property owners, but rather it is a district substantially owned by the County. Accordingly, the typical District property is owned by the County and district improvements are not taxed to or paid for by private property owners or the "Typical One- or Two-Family Home" as defined in 2 NYCRR Section 85.2. Therefore the cost to the "typical property" must be calculated over all taxable parcels in the County. The Finance Department has advised that debt issuances associated with the District capital expenses are expensed through bills to the County's General Fund and are a contributing factor to the County's tax levy. The District's operating budget is also a contributing factor to the County's tax levy.

The Department, in conjunction with the Finance Department, has calculated that the average cost that will result from the increase and improvement to the facilities of the District in connection with WD309 equates to a single year debt payment of approximately \$376,000, which, if distributed over the 256,792 taxable parcels in the County, equates to an estimated average increase in tax assessment of \$1.46 per parcel.<sup>1</sup>

The cost was calculated, per §278 of Article 5-A of the County Law, based on debt service, operation and maintenance ("O&M") and other charges, related to the improvements in the first year in which both principal and interest on any indebtedness and O&M will be paid.

## V. FINDINGS AND RECOMMENDATIONS

The Department has carefully reviewed the proposed increase and improvement of District facilities and recommends approval of WD309. The existing 1.5 million gallon water tower and related infrastructure maintenance and improvements are essential for the County to ensure continuous, uninterrupted supply of drinking water in compliance with federal, state and local regulatory requirements. Based on its review, the Department has determined that the proposed Project is the best, most cost effective option available to the County for this purpose.

In the Matter of the Application of the County of Westchester to the State of New York State Comptroller pursuant to Section 268, subsection 3, of Article 5-A of the New York County Law for permission for an increase and improvement of Westchester County Water District No. 3 facilities to proceed with capital project WD309 (Water Storage Facilities and Maintenance Program) as it is necessary and desirable for the proper maintenance and service of District facilities and to ensure the continued effective operation of the District by issuing an amount not-to-exceed \$9,800,000 in bonds, notes or other evidences of indebtedness of the County.	VERIFIED APPLICATION
X	
Benjamin Boykin II, being duly sworn, hereby deposes and says:	•
1. I am the Chairman of the Board of Legislators of Westchester (	County (the "Board of
Legislators") and am making this application to the Comptroller of the Sta	ate of New York ("State
Comptroller") on behalf of Westchester County (the "County") pursuant t	o Section 268,
subsection 3, of the New York County Law for permission for an increas	e and improvement of
Westchester County Water District No. 3 ("Water District No. 3" or the "	District") facilities in
order to proceed with a capital project identified as WD309 (Water Storag	ge Facilities and
Maintenance Program) (hereafter "WD309" or "Project") which is necess	ary and desirable for
the proper maintenance and service of District facilities to ensure the cont	
operation of the District to provide a continuous, uninterrupted supply of	drinking water in
compliance with federal, state and local regulatory requirements to the Di	=
to-exceed \$9,800,000 in bonds, notes, certificates or other evidences of in	
County.	
I have been directed by Sectionof Act No2021 whi	ich was duly adopted

on \_\_\_\_\_\_,2021 to execute all instruments and take all actions reasonable, necessary

and appropriate to petition the State Comptroller pursuant to Section 268 of the New York

County Law for an order approving the issuance of bonds in a maximum amount not-to-exceed \$9,800,000 by the County for the proposed increase and improvement of facilities of Water District No. 3, substantially in accordance with the district report dated January 5, 2021 (the "District Report") submitted by the Westchester County Department of Environmental Facilities ("Environmental Facilities") on behalf of the District. This application is being made in accordance with the regulations of the State Comptroller which are contained in Title 2, Part 85 of the New York Code of Rules and Regulations ("NYCRR"). For convenience, references will be made in brackets at the end of each point in this application to the applicable provision of the State Comptroller's regulations, which that particular point is addressing. A copy of the Committee Report, a certified copy of Resolution No. 2021 (which was adopted to set the public hearing required by Section 268 of the New York County Law) and a certified copy of Act No. 2021 are annexed hereto and made a part hereof as Exhibit "A". A copy of the District Report for Water District No. 3 is annexed hereto and made a part hereof as Exhibit "B". [Part 85.3]

- 3. By Act No. \_\_\_\_\_\_-2021, the Board of Legislators determined that the proposed increase and improvement of facilities of Water District No. 3 set forth in the District Report is in the public interest, as it is necessary and desirable for the proper maintenance and service of District facilities to ensure the continued effective operation of the District to provide a continuous, uninterrupted supply of drinking water in compliance with federal, state and local regulatory requirements to the District. (See Exhibit "A"). [Part 85.4(a)]
- 4. Pursuant to a memorandum from the Westchester County Department of Planning ("Planning Department"), and in accordance with SEQRA regulations, the proposed improvements can be classified as an Unlisted Action. The Planning Department prepared a Short Environmental Assessment Form to assist the County Board of Legislators in determining whether the proposed improvements would have a significant impact on the environment. The Board of Legislators determined that the proposed project would not result in a significant impact on the environment. Said memorandum and Resolution No. -2021 are annexed hereto and made a part hereof as Exhibit "C". [Part 85.3]

- 5. By Resolution No. \_\_\_\_\_\_-2021, which was duly adopted on \_\_\_\_\_\_\_\_, the Board of Legislators directed that this application be prepared, found that the proposed increase and improvement of facilities of Water District No. 3 is in the public interest and will not constitute an undue burden on the property which will bear the cost thereof, that the cost of the proposed improvements will be assessed against all benefited properties in said District and that no benefited property will be excluded, and that said Board of Legislators believes that the contents of this application are accurate. A certified copy of Resolution No. \_\_\_\_\_-2021 is annexed hereto and made a part hereof as Exhibit "D" ("State Regulations Resolution"). [Part 85.3(b) (1)]
- 6. The opinion of legal counsel is annexed hereto and made a part hereof as Exhibit "E". [Part 85.3(b) (2) and Part 85.5]
- 7. All statements below are made upon information and belief. I believe that the following statements are true based upon the exhibits which are annexed hereto and made a part of this application and upon information provided to me by various County officials, including staff of the County Departments of Environmental Facilities, Planning, Budget and Finance.
- 9. A description of the proposed improvements is contained in the District Report (See Exhibit "B"). [Part 85.4 (b)].

- 10. The statement setting forth the maximum cost of the proposed improvements is contained in the District Report (see Exhibit "B"). [Part 85.4 (c)].
- 11. The statement containing the factors, which the Board of Legislators considered can be found in Act No. \_\_\_\_\_\_-2021 and the accompanying Committee Report (see Exhibit "A"), which references the District Report (see Exhibit "B"). The Board of Legislators determined that the proposed improvements are necessary and desirable for the proper maintenance and service of District facilities and to ensure the continued effective operation of the District to provide a continuous, uninterrupted supply of drinking water in compliance with federal, state and local regulatory requirements to the District. [Part 85.4 (d)].
- 12. The statement describing the proposed manner of financing the cost of the improvement is attached hereto as Exhibit "G". [Part 85.4 (e) (1)]. There is no proposed State or Federal aid in connection with the proposed improvements. [Part 85.4 (e) (2)].
- 13. An estimate of the cost of operating and maintaining the proposed improvements can be found in Section IV of the District Report (see Exhibit "B"). [Part 85.4 (f)].
- 14. The statements detailing the manner in which it is proposed to raise the cost of debt service and operation and maintenance is contained in Section IV of the District Report (see Exhibit "B"). [Part 85.4(g)].

(Parts 85.4 (h) and (i) do not apply to this application.)

15. While this application is being made pursuant to Section 268 of the County Law, it is not proposing to establish two or more zones of assessment within the District. [Part 85.4 (j)].

- 16. A statement of the average full valuation of the taxable real property of the County computed pursuant to the first paragraph of subdivision seven-a of Section 2.00 of the Local Finance Law is annexed hereto and made a part hereof as Exhibit "H". [Part 85.4 (k)].
- 17. In lieu of the statements required by subdivisions (l) and (m), the County has submitted its most recent Constitutional Debt Statement which is annexed hereto and made a part hereof as Exhibit "I". [Part 85.4 (n)].
- 18. The current tax rates and assessments applicable to the taxable real property which will bear the cost of the improvements is annexed hereto and made a part hereof as Exhibit "J". [Part 85.4 (o)].
- 19. The District is not a typical district, as it does not consist of any "typical property" or "typical one or two family homes". Rather, it is a District substantially owned by the County. Accordingly, where District property is owned by the County and district improvements are not taxed to or paid for by "typical property" or "typical one or two family home" owners as defined in 2 N.Y.C.R.R. Section 85.2, the cost of the proposed increase and improvement must be calculated over all taxable parcels in the County as described in the District Report (See Exhibit "B"). [Part 85.4 (p)].
- 20. The statement setting forth the amount it is estimated that each owner of each taxable parcel in the County will be required to pay in the first year following approval of the application, if granted, for debt service, operation and maintenance and other charges, related to the proposed improvements, together with an explanation of how such costs have been computed, can be found in the District Report (see Exhibit "B"). The average cost that will result from the increase and improvement to the facilities of the District equates to a single year debt payment of approximately \$376,000 which, if distributed over the 256,792 taxable parcels in the County equates to an estimated average increase in tax assessment of \$1.46 per parcel. [Part 85.4 (q)].
- 21. The maximum amount any real property owner will be required to pay in the first year following approval of the application, if granted, for debt service, operation, maintenance


and other charges related to the improvements is \$12,784. The largest property owner in the County is Consolidated Edison, owns 3.4% of the equalized full value of all property in the County. Please see Exhibit "K" annexed hereto and made a part hereof. [Part 85.4 (r)].

- 22. Upon information and belief, the only State lands in Water District No. 3 are as set forth in Exhibit "L," which is attached hereto and forms a part hereof. No costs will be borne by the aforementioned State lands, which are exempt. [Part 85.4 (s)].
- 23. Upon information and belief, there are no areas of the District that are located in an existing or proposed agricultural district. [Part 85.4 (t)].
- 24. The statement setting forth the population of the County, which will bear the costs of the improvements including the total assessed value thereof is annexed hereto and made a part hereof as Exhibit "M." [Part 85.4 (u)].
- 25. It has been determined by the governing board that the proposed improvements may benefit vacant land within the District. The status of any proposals for the development of such land was not a factor in the governing board's determination that the cost of the proposed improvements will not constitute an undue burden on the area which will bear the cost of those improvements. That is, that determination is not dependent, in whole or in part, on the development of vacant land. Any such future development will only serve to reduce the cost of the proposed improvements in future years below the maximum cost contained in the District Report (see Exhibit "B"). [Part 85.4 (v)].

(Part 85.4 (w) does not apply to this application.)
(Part 85.4 (x) does not apply to this application.)

26. No other actions have been taken by the Board of Legislators, other than those actions required by the applicable provisions of the New York County Law, to apprise the owners of properties which will bear the cost of the proposed improvements of the cost, including estimated first year costs. [Part 85.4 (y)]

27. Upon information and belief, no objections have been received from the owners of real property that will bear the cost of the proposed improvements relating to such costs. [Part 85.4 (z)]



## **VERIFICATION**

STATE OF NEW YORK	)
	)
COUNTY OF WESTCHESTI	ER)

Benjamin Boykin II, being duly sworn, deposes and says that he is the Chairman of the County Board of Legislators of the County of Westchester, the applicant named in the above caption; and that he has read the foregoing application and knows the contents thereof; and that the same is true to his own knowledge, except as to those matters therein stated to be alleged upon information and belief, and as to those matters he believes it to be true.


Sworn to before me this

\_\_\_\_\_\_\_day of \_\_\_\_\_\_\_, 2021.

Notary Public

## Exhibit "A"


Committee Report and Certified Copy of Act No. \_\_\_\_\_-2021



## Exhibit "B"

## District Report for Water District No. 3

## Attached hereto



# County of Westchester Department of Environmental Facilities

Westchester County Water District No. 3

Capital Project WD309

Water Storage Facilities and Maintenance Program

## **DISTRICT REPORT**

Vincent F. Kopicki, P.E. Commissioner

Dated: January 5, 2021

## I. INTRODUCTION

The Department of Environmental Facilities (the "Department"), on behalf of Westchester County Water District No. 3 (the "District"), previously proposed in its District Report dated August 24, 2015, an increase and improvement of District facilities, which is necessary for the proper maintenance and service of District facilities to ensure the District's continued effective operation in order to provide a continuous, uninterrupted supply of drinking water in compliance with federal, state and local regulatory requirements. At that time, the County Board of Legislators, by Act No. 193-2015, authorized a bond act of the County in an amount not-to-exceed \$500,000 to finance design and construction management for capital project WD309 ("WD309" or "Project") described below. The Department at this time, is seeking to increase the authorized bonding amount by \$9,300,000 to finance the construction portion of WD309. This would bring the total authorized not-to-exceed amount of the bond to \$9,800,000 which is the maximum estimated cost of the Project.

## WD309 - Water Storage Facilities and Maintenance Program

This capital project provides for maintenance, including but not limited to the inspection, cleaning, repair, recoating and painting of the existing 1.5 million gallon water storage tower for the Grasslands Reservation ("Grasslands") in the District. In addition to the water storage tower rehabilitation and maintenance, other work shall include but not be limited to, asphalt paving of the existing service roadway and required drainage remediation work, housekeeping site work, electrical improvements, piping and valve work and instrumentation.

## II. BACKGROUND

By Act No. 63-1977, the District was duly established pursuant to Article 5-A of the New York County Law ("Article 5-A"). It comprises the territorial limits of the Valhalla Campus at Grasslands. The District provides water to over fifty separate County, State, and private facilities including, but not limited to, the Westchester Medical Center, County Departments of Correction, Public Works and Transportation, Social Services and Emergency Services, the New York Medical College, and the New York State Department of Transportation. The average daily consumption rate for the District is approximately 0.65 million gallons. Consumers of District water are both County and non-County users and are billed for their water consumption and related District costs.

## III. THE RECOMMENDED PROJECT

This report recommends approval of the construction portion of WD309, which represents an increase and improvement to the facilities of the District.

In 2015, bonding was authorized for design and construction management costs for rehabilitation and capital maintenance of the existing 1.5 million gallon water storage tower at Grasslands, in and for the District. The design is now complete and, pending bonding approval, it is

anticipated that construction will start in 2021 and will take approximately twelve (12) months to complete.

The current bond authorization request, in the amount of \$9,300,000, will finance the construction component of WD309, including rehabilitation and repainting of the District water tower serving Grasslands. Work will also include paving of the existing service roadway, drainage improvements to the existing roadway, miscellaneous site improvements such as fencing and asphalt, electrical improvements, instrumentation and controls, and piping and valve work.

The existing water storage tower was last recoated in 1997 and at that time a cathodic protection system was installed. The life expectancy of a recoated water storage tower with cathodic protection is approximately twenty (20) years. The Department has advised that the outside of the water tank itself has started to rust. In order to maintain the integrity of the tower, it is necessary to address the rusting of the tank. Further, the County Department of Health has determined that it is imperative that the Department complete this rehabilitation Project.

## IV. EFFECT ON COST OF OPERATION

The Department anticipates that WD309 will involve on-going operating costs above the current operating budget for additional power consumption and regular equipment maintenance. The anticipated additional cost is \$5,000 annually. It should also be noted that additional infrastructure improvements to the District will be necessary in the future to comply with regulations and establish the required redundancy.

The District is not a typical district, as it does not consist of any private one or two family homes. It does not include any property owned by individual private property owners, but rather it is a district substantially owned by the County. Accordingly, the typical District property is owned by the County and district improvements are not taxed to or paid for by private property owners or the "Typical One- or Two-Family Home" as defined in 2 NYCRR Section 85.2. Therefore the cost to the "typical property" must be calculated over all taxable parcels in the County. The Finance Department has advised that debt issuances associated with the District capital expenses are expensed through bills to the County's General Fund and are a contributing factor to the County's tax levy. The District's operating budget is also a contributing factor to the County's tax levy.

The Department, in conjunction with the Finance Department, has calculated that the average cost that will result from the increase and improvement to the facilities of the District in connection with WD309 equates to a single year debt payment of approximately \$376,000, which, if distributed over the 256,792 taxable parcels in the County, equates to an estimated average increase in tax assessment of \$1.46 per parcel.<sup>1</sup>

The cost was calculated, per §278 of Article 5-A of the County Law, based on debt service, operation and maintenance ("O&M") and other charges, related to the improvements in the first year in which both principal and interest on any indebtedness and O&M will be paid.

## V. FINDINGS AND RECOMMENDATIONS

The Department has carefully reviewed the proposed increase and improvement of District facilities and recommends approval of WD309. The existing 1.5 million gallon water tower and related infrastructure maintenance and improvements are essential for the County to ensure continuous, uninterrupted supply of drinking water in compliance with federal, state and local regulatory requirements. Based on its review, the Department has determined that the proposed Project is the best, most cost effective option available to the County for this purpose.

## Exhibit "C"

SEQRA Memorandum and Short Environmental Assessment Form from the County Department of Planning and

Certified Copy of Resolution No. \_\_\_\_\_-2021





Exhibit "D"

Certified copy of Resolution No. \_\_\_\_-2021


[State Regulations Resolution]



## Exhibit "E"

## Opinion of Legal Counsel

## To be Attached



## Exhibit "F"

Certified Copy of Resolution No. \_\_\_\_\_-2021


[Public Hearing Resolution]

and Proof of publication of the Notice of Public Hearing Published on \_

## Exhibit "G"

## Statement Describing the Proposed Manner of Financing


According to the Westchester County Department of Finance, it is estimated that \$9,800,000 of General Obligation Bonds could be bonded by the County of Westchester over a forty (40) year period of probable usefulness as an anticipated Net Interest cost of 1.15%. It is believed that the proposed financing is reasonable under current market conditions.



## Exhibit "H"


## Statement of the Full Valuation of the Taxable Real Property of the County

The average full valuation of the taxable real property of the County computed in accordance the first paragraph of subdivision seven-a of section 2.00 of the Local Finance Law is \$187,487,527,225.



## Exhibit "I"

## Constitutional Debt Statement





George Latimer County Executive

Department of Finance

Ann Marie Berg Commissioner

September 28, 2020

Ed Burgess
Office of the State Comptroller
Division of Local Govt & School Accountability
110 State Street
12th Floor
Albany, NY 12236

Re: County of Westchester 2020 Debt

Dear Mr. Burgess,

The County of Westchester intends to price approximately \$126,827,882 of General Obligation Bonds on October 15, 2020. The breakdown is as follows

Series A \$71,865,612 General Obligation
Series B \$3,757,270 General Obligation (Federally Taxable)
Series C \$51,205,000 General Obligation-Refunding Bonds (Federally Taxable)

The Series A & B transactions are scheduled to close on October 28. The Series C transaction is scheduled to close on November 5. Please find attached a Debt Statement as of September 30, 2020.

If you have any questions, please call me at 914-995-3670.

Thank you

Sincerely

Mário Arena

**Director of Fiscal Operations** 

148 Martine Avenue, Room 720

White Plains, NY 10601

Telephone: 914-995-2757 Fax: 914-995-3230



AC 973 (Rev. 7/85) Cities under 125,000 population Counties Towns Villages

•

# STATE OF NEW YORK OFFICE OF THE STATE COMPTROLLER ALBANY, NEW YORK 12236

DEBT STATEMENT OF

WESTCHESTER COUNTY
Name of Municipality

WESTCHESTER COUNTY, NEW YORK

PREPARED AS OF

September 30, 2020

FORWARD TO: State of New York

Office of the State Comptroller

Director, Municipal Research and Statistics Alfred E. Smith State Office Building

Albany, New York 12236

ā

AC 973 (Rev. 7/85) Cities under 125,000 population Counties Towns Villages

## STATE OF NEW YORK OFFICE OF THE STATE COMPTROLLER

This is the official debt statement form prescribed by the State Comptroller pursuant to section 141.00 of the Local Finance Law for use by counties, towns, villages and cities having a population of less than 125,000 inhabitants.

Thomas P. DiNapoli State Comptroller

## INSTRUCTIONS

- 1. STATUTORY REFERENCE. A statutory reference can be found after each item of indebtedness to be included and excluded in the debt statement. For example, \$135.00 (a)(1) "means" subdivision 1 of paragraph (a) of section 135.00 of the Local Finance Law". Wherever a reference appears, that section of the Local Finance Law should be consulted.
- 2. DATE OF PREPARATION. This statement must not be prepared more than thirty days previous to the date of sale of bonds. Local Finance Law, section 109.00
- 3. FILING. A debt statement must be filed between three and fifteen days before a municipality sells any bonds which are required to be sold at public sale. The statement must be filed with the State Comptroller and a duplicate copy must be filed with the clerk or corresponding officer of the municipality. It is not necessary to file a copy in the county clerk's office. Local Finance Law, section 109.00.
- 4. AVERAGE FULL VALUATION OF TAXABLE REAL ESTATE. In computing "Average Full Valuation of Taxable Real. Estate" on page 3, use last completed assessment roll and four preceding rolls. An assessment roll is one which has been completed, verified and filed by the assessors and for which a state equalization rate has been finalized. The words "For Fiscal Year Ending" refers to the year for which taxes have been or will be extended on the assessment roll rather than the year in which the roll was completed.

The amounts to be used in Column I should be the amounts shown on such rolls after the hearing of grievances and the filing of the final completed assessment rolls, regardless of subsequent changes. In Column 1, include the assessed valuations of special franchises but exclude the assessed valuations of all exempt properties to the extent they are exempt from general taxation. Full valuation (Column 3) is determined as follows: Divide the taxable assessed valuations (Column 1) by the final equalization rate (Column 2) established by the State Board of Equalization and Assessment for such valuation. Where boundary changes have occurred and in the case of newly-created municipalities, see section 2.00 (7)(a) of the Local Finance Law. In the case of counties, average full valuation is computed by dividing the taxable assessed valuations on the last completed and four preceding assessment rolls for each of the cities and towns therein by the final equalization rates established for such rolls; provided, however, in a county having a county department of assessment the state equalization rates established for the cities and towns therein on the basis of the county roll shall be applied to the appropriate portions of the county roll. The sum of the quotients thus obtained must then be divided by five.

5. INCLUSIONS: Re item 8, Page 4. Include the respective amounts of all several indebtedness and allocated or apportioned joint indebtedness contracted or incurred pursuant to Article II, Title 1-A of the Local Finance Law in relation to a joint service or a joint water, sewage or drainage project. The amount of joint indebtedness to be so included should not exceed the amount of such indebtedness allocated and apportioned to the municipality in the bond or note resolution authorizing such indebtedness to be contracted.

Joint indebtedness to be included arising out of real property liabilities and contract liabilities should not exceed the amount of such indebtedness required to be allocated and apportioned to the municipality in the agreement of the participating municipalities in relation to such joint service or project. Where the agreement does not provide for any such allocation or apportionment, or in the case of involuntary joint indebtedness, the amount to be allocated and apportioned and included in the debt statement of a participating municipality should be in the same proportion as the full valuation of the real estate subject to taxation or assessment by such municipality for such joint service or project bears to the full valuation of the real estate subject to taxation or assessment by all of the participating municipalities for such joint service or project. See Local Finance Law, section 15.10. However, if the State Comptroller has issued a certificate allocating and apportioning such joint indebtedness pursuant to the provisions of section 15.10 of the Local Finance Law, the amounts so allocated and apportioned by the State Comptroller should be included in the debt statements of each respective municipality as indebtedness.

6. GROSS JOINT INDEBTEDNESS. The aggregate gross amount of all joint indebtedness including borrowings, real property liabilities, contract liabilities, judgments, claims, awards and determinations contracted or incurred and before any apportionment or allocation should be stated at page 4 of the debt statement.

#### 7. EXCLUSIONS:

. .

- a) Item 1, Page 4. Do not include any tax or revenue obligations, or renewals thereof, which have not been retired within five years after the date such original obligations were issued.
- b) Item 2, Page 4. Include only obligations issued for objects or purposes other than the financing of capital improvements and contracted to be redeemed in one of the two fiscal years immediately succeeding the year of their issue. Do not include bonds, bond anticipation notes, capital notes, budget notes or obligations which have been issued for the direct financing of improvements or equipment. Do not include serial bonds of an issue having a maximum maturity of more than two years.
- c) Item 3, Page 4. Do not include joint or several indebtedness contracted pursuant to Article II, Title 1-A of the Local Finance Law to finance a joint water project. Such indebtedness is to be included in Item 14, page 6.
- d) Items 4 and 5, Page 4. Do not include any indebtedness contracted pursuant to Article II, Title 1-A of the Local Finance Law in relation to a joint service or a joint water, sewage or drainage project. Such indebtedness is to be included in either Item 15 or 16 at page 5.
- e) Item 13, Page 5. Include city indebtedness for education purposes, if any, allocated to the city school district by the State Comptroller pursuant to section 1 of chapter 831 of the Laws of 1951.
- f) Item 14, Page 5. State the respective amounts of any several indebtedness and the allocated or apportioned amounts of any joint indebtedness contracted or incurred in relation to the financing of a joint water project pursuant to Article II, Title 1-A of the local Finance Law.
- g) Item 15 and 16, Page 5. State the respective amounts of any several indebtedness and allocated or apportioned amounts of any joint indebtedness contracted or incurred in relation to the financing of a joint service and a joint sewage or drainage project pursuant to Article II, Title 1-A of the Local Finance Law and excluded pursuant to the provisions of section 15.20, 123.00 and 124.10 of such law.
- 8) VERIFICATION. Page 8. This debt statement must be verified by the chief fiscal officer of the municipality. See definition of the term "chief fiscal officer in the Local Finance Law, section 2.00 (5). If a municipality has no chief fiscal officer, then this statement must be verified by the finance board.

The following is a statement of the County of Westchester, New York, to contract indebtedness, and is prepared as of Sept. 30,2020

, pursuant to Title 8, Article II of the Local Finance Law.

#### **DEBT LIMIT**

Counties (except Nassau), cities, towns and villages	\$12,196,586,968
Multiply "Average Full Valuation" (Page 4), Line 7 by .07	
(Nassai County 10)	

#### TOTAL NET INDEBTEDNESS

Total Inclusions (Page 4)	\$1,283,885,958
Less: Total Exclusions (Page 5)	393,294,043
Total Net Indebtedness	\$ <u>890,591,915</u>

#### **NET DEBT-CONTRACTING MARGIN**

Debt Limit (Above)	11,789,544,391
Less: Total Net Indebtedness (Above)	<u>890,591,915</u>
Net Debt-Contracting Margin	\$11,305,995,053

## PERCENTAGE OF DEBT-CONTACTING POWER EXHAUSTED

Divide "Total Net Indebtedness" by "Debt Limit" and enter result here	lebtedness" by "Debt Limit" and enter result here
---	---

#### PROPOSED BOND ISSUE

In connection with which this statement is made and filed is	\$ <u>126,827,882</u>

The amount of bond anticipation notes heretofore issued in anticipation of the sale and issuance of such bonds and notes and included at "Borrowings" at Item 1 of Inclusions at page 4 is ................\$\_\_\_\_

#### STATEMENT OF TOTAL DEBT

## AVERAGE FULL VALUATION OF TAXABLE REAL ESTATE

	AVERAGE FULL VALUATION OF TAXABLE REAL ESTATE				
Computation of Average Full Valuation Based on Last Five Completed Assessment Rolls					
Line	For	(1)	(2)	(3)	
No.	Fiscal	Taxable Assessed Valuation	Final State	Full Valuation of Taxable Real	
	Year	of	Equalization Rate	-Estate	
	Ending	Real Estate		(Column 1 ÷ Column 2)	
ī	2016			163,815,785,746	
2	2017			167,758,214,049	
3	2018			174,189,428,026	
4	2019			180,383,474,053	
5	2020		e e	185,037,881,544	
6	6 Total of Lines 1 to 5 Inclusive		*********	\$871,184,783,418	
7			n 3)	\$ 174,236,956,684	

NOTE: See Instructions 4, Page 1.

## INCLUSIONS

1.	Borrowings. §135.00(a)(1)	\$ <u>1,283,885,958</u>
2.	Real Property Liabilities. §135.00(a)(2), §142.00.	·
3.	Contract Liabilities. §135.00(a)(3)	
4.	Cities, Towns and Villages: Contract Liabilities: Housing Guarantees; Subsidies. §135.00(a)(4), (a)(4-a), (a)(4-b)	to the tracking to
5.	Cities, Towns and Villages: State Loans to Certain Housing Authorities and Municipalities. §135.00(a)(5)	
6.	Judgments, Claims, Awards and Determination. §135.00(a)(6)	
7.	Cities, Towns, and Villages: Indebtedness Contracted by Certain District Corporations. §135.00(a)(7)	
8.	Indebtedness Contracted or Incurred Pursuant to Article II, Title 1-A of the Local Finance Law in relation to a Joint Service or Joint Water, Sewage or Drainage Project: (See Instruction 5, Page 2.) a) Borrowings: Several Indebtedness	
	Total InclusionsGROSS JOINT INDEBTEDNESS	\$ <u>1,283,885,958</u>
	e aggregate gross amount of all joint indebtedness before apportionment or allocation is\$se Instruction 6, page 2.)	

## **EXCLUSIONS**

1.	Tax and Revenue Obligations. §136.00(1)\$\$	
	Obligations Issued for other than Capital Improvements. §136.00(1-a)e Instruction 7(b), page 2.)	
	Water Indebtedness. §136.00(2)e Instruction 7(c), page 2.)	<u>22,475,334</u>
(50		
4.	Indebtedness Contracted for Self-Liquidating Projects. §136.00(3)	4
5.	Sewer Indebtedness Contracted on or after January 1, 1962, and prior to January 1, 1994. §136.00(4-a).	anna paparing i minimo no oriente e oriente e de aprila minimo estaturi un recommente.
6.	Bonds for Pensions. §136.00(4)	······································
Ind	Cities and Villages with Population of 5,000 or More: ebtedness for Housing and urban Renewal Purposes. §136.00(8)	
(S	e also, if applicable, indebtedness for housing or urban renewal purposes (§136.00(8-a)).	•
8. Sul	Towns and Villages with Population of Less than 5,000: osidies or Guarantees for Housing Purposes. §136.00(9)	
	Assets of Sinking Funds. §136.00(10)	
10.	Refunded and Refunding bonds, §136.00(10-a)(10-b),	<u> </u>
11.	Cash on Hand for Debts. §136.00(11)	
12.	Appropriation. §136.00(12)	<u>32,088,266</u>
13.	Cities Only: School Indebtedness. §136.00(13)	HE OF THE PROPERTY OF THE PROP
14.	(a) Several Indebtedness Contracted in relation to a Joint Water Project. §15.20	
15	(a) Several Indebtedness Contracted for a Joint Service and Excluded Pursuant to Local  Finance Law, §15.20 and §123.00	
	(b) The Apportioned or Allocated Amount of any such Joint Indebtedness so Excluded (b) (See Instruction 7(g), page 2.)	
16	(a) Several Indebtedness Contracted for a Joint Sewage and/or Drainage Project and Excluded Pursuant to Local Finance Law, §15.20, §123.00, and §124.10.(a)	338,730,443
	(b) The Apportioned or Allocated Amount of any such Joint Indebtedness so Excluded (b) (See Instruction 7(g), page 2.)	
	Total Exclusions	\$393,294,043

#### SCHEDULE A

PART 1. The following obligations will be sold at the sale in connection with which this debt statement is filed:

Date of Authorization	Type of Obligation	Amount to be Sold	Object or Purpose for which Authorized
Please see attached			
			<del>   </del>
			4
	<del></del>		
			· · · · · · · · · · · · · · · · · · ·
			· · · · · · · · · · · · · · · · · · ·
	Total		

PART 2. The following bond anticipation notes have been issued in anticipation of the bonds listed in PART 1 above, and are now outstanding.

Date of Note	Amount	Object or Purpose for which Authorized
	\$	
Tota	i \$	

The following symbols may be used: Serial Bond-SB; Statutory Installment Bond-SIB; Anticipation Note BAN; Capital Note-CN; Tax Anticipation Note-TAN; Revenue Anticipation Note-RAN; Budget Note-BN; Certificate of Indebtedness-CI; Sinking Fund Bonds-SFB.

PART 1. The following obligations are authorized, unissued and will be sold prior to the sale of the obligations listed in Schedule A, PART 1.

Date of _ Authorization	Type of Obligation	Amount to be Issued	Object or Purpose for which Authorized
	Total	\$	

PART 2. The following obligations are authorized, unissued and will not be sold prior to the sale of the obligations listed in Schedule A, PART 1.

Date of Authorization	Type of Obligation	Amount to be Issued	Object or Purpose for which Authorized
		\$	See attached
Tota	31	\$	

#### VERIFICATION BY CHIEF FISCAL OFFICER

State of New York ) ) ss County of Westchester )	
being duly sworn, deposes and says: I fiscal officer of the County of Westchester, New York; that she knows the contents thereof; that the same is true to her own know upon information and belief, and that as to those matters she believ	prepared and has read the foregoing debt statement and ledge except as to the matters therein stated to be alleged
Subscribed and sworn to before me this day of 2016 Notaky Public	Am Marie Berg Commissioner of Finance Michaelian Office Building 148 Martine Avenua White Plains, New York 10601
YVETTE P SCARDERA Notary Public, State of New York No. 01SC4903410 Qualified in Putnam County	

#### Series A page 1 of 2

	Date Adopted	Type of Obligation	Til Bond	Object or Pun	pose for which Authorized
Single 2017   Serial Bond   2,112,587   BES13-02   Fire Training Yard Building Improvements   Grisport   Serial Bond   25,124   BiT35-05   Serial Bond   25,124   BiT35-05   Serial Bond   74,978   BiT36-01   Serial Bond   74,978   BiT36-01   Serial Bond   29,879   BiT36-01   Serial Bond   314,569   BiT46-01   Serial Bond   529,123   BiT40-01   Serial Bond   529,123   BiT40-01   Serial Bond   529,123   BiT40-01   Serial Bond   555,593   BiT40-01   Serial Bond   555,593   BiT40-01   Serial Bond   54,000   Serial Bond   555,593   BiT40-01   Serial Bond   54,000   Serial Bond   555,266   BPL14-09   Serial Bond   555,266   BPL14-09   Serial Bond   57,000   Serial Bond   57,000   Serial Bond   57,000   Serial Bond   58,000   Serial Bond   58,000   Serial Bond   58,000   Serial Bond   59,000   WCC58-00   Serial Bond   59,000   WCC58-00   Serial Bond   59,000   WCC58-00   Serial Bond   59,000   WCC58-00   Serial Bond   59,000   Serial Bond   59,000   WCC58-00   Serial Bond   59,000   WCC58-00   Serial Bond   59,000   WCC58-00   Serial Bond   59,000   Serial Bond   59,000   Serial Bond   59,000   WCC58-00   Serial Bond   59,000   Serial Bo	5/8/2017	Serial Rond	169 604	BES13-01	Fire Training Site improvements Phase II
6/19/2017   Serial Bond   47.588   BIT34-04   Serial Bond   296,124   BIT35-05   2019 Appropriation   296,124   BIT35-05   2019 Appropriation   296,124   BIT35-05   2019 Appropriation   296,124   BIT35-05   2019 Appropriation   296,2017   Serial Bond   29,878   BIT30-01   Serial Bond   529,878   BIT30-01   Serial Bond   535,893   BIT60-04   Serial Bond   535,893   BIT60-04   Serial Bond   535,893   BIT60-04   Serial Bond   535,893   BIT60-04   Serial Bond   30,840   BIT34-01   Serial Bond   30,840   BIT34-01   Serial Bond   1123,554   BPL1A-04   Serial Bond   1123,554   BPL1A-04   Serial Bond   1123,554   BPL1A-04   Serial Bond   123,000   Serial Bond   787,500   BPL30-02   Serial Bond   20,300   BR20-04   Serial Bond   20,300   Ser					
Siz0/2019   Sarjal Bond   296,124   BiT35-05   2019 Appropriation   Gis/2017   Sarial Bond   734,647   BiT39-01   Telecom Replace Phase II   Replacement or Virtualization of Systems   Gis/2017   Sarial Bond   314,569   BiT36-01   Basemap Update Data Access Tools & Software   Building Access Control & Video Surveillance Systems Upgrade   Employee Productivity Systems 2016-2022   2019 approp					
September   Sept					
4/4/2017 Serial Bond 74,978 BIT3C-01 Replacement or Virtualization of Systems (9/5/2017 Serial Bond 314,569 BIT4G-01 Building Access Control & Video Surveillance Systems Upgrade (9/17/2019 Serial Bond 559,193 BIT4C-01 Employee Productivity Systems 2018-2022 2019 approp 4/4/2017 Serial Bond 30,640 BIT9A-03 Geographic Info Systems (9/25/2017 Serial Bond 444,490 BPL1A-01 Ref Hidden Meadow at Somers 9/25/2017 Serial Bond 555,266 BPL1A-01 Ref Hidden Meadow at Somers 1847 Compond Rd, Peckskill 30/22/2018 Serial Bond 577,500 BPL3A-20 Serial Bond 20,301 BPL3D-20 Serial Bond 20,301 BPL3D-30 S					
September   Sept					
Sizio   Serial Bond   Serial					
6/17/2018   Serial Bond   529,123   BIT4C-01   Employee Productivity Systems 2018-2022     4/3/2017   Serial Bond   30,840   BIT9A-03   Geographic Info Systems   R15   Hidden Meadow at Somers     6/17/2018   Serial Bond   1,23,554   BPL1,4-04   BPL1,4-01     1/22/2018   Serial Bond   787,500   BPL3,0-20   Serial Bond   2,340,000   BPL3,0-20   Serial Bond   2,340,000   BPL3,0-20   Serial Bond   2,340,000   BPL3,0-20   Serial Bond   20,340   BPL3,0-20   Serial Bond   20,340   BPL3,0-20   Serial Bond   30,2312   BPL3,0-21   Serial Bond   800,130   BSS14-03   Serial Bond   800,130   BSS14-03   Serial Bond   99,050   BLR2,0-04   Serial Bond   99,050   BLR2,0-04   Serial Bond   99,050   BLR2,0-04   Serial Bond   4,276,361   BCR5,0-01   Serial Bond   4,280   BCR5,0-01   Serial Bond   4,241,000   BPS,3-07   Serial Bond   1,241,000   BPS,3-07   Serial Bond   1,241,000   BPS,3-07   Serial Bond   1,13,142   Seria		Serial Bond			Building Access Control & Video Surveillance Systems Upgrade
94/2018   Serial Bond   36,849   BITGC-04   2019 approp		Serial Bond			
Serial Bond   444,490   SPL1A-01   Rt G Hidden Meadow at Somers	9/4/2018	Serial Bond			2019 approp
10/22/2018   Serial Bond   555,266   BPL14-04   Serial Bond   578,266   BPL14-09   Serial Bond   787,500   BPL30-20   Serial Bond   787,500   BPL30-20   Serial Bond   2,340,000   BPL30-20   Serial Bond   2,090   BLR09-01   Serial Bond   39,050   BLR2D-04   Serial Bond   19,068   WCC68-00   Serial Bond   9,000   WCC68-00   Serial Bond   807,918   WCC79-03   Serial Bond   4,276,361   BCR50-01   Serial Bond   4,276,361   BCR50-01   Serial Bond   4,276,361   BCR50-01   Serial Bond   4,276,361   BCR50-01   Serial Bond   1,244,000   BPS23-07   Serial Bond   1,134,240   RG618-01   Serial Bond   1,134,	4/3/2017	Serial Bond	30,640	BIT9A-03	Geographic Info Systems
10/12/2018	6/11/2018	Serial Bond	444,490	BPL1A-01	Rt 6 Hidden Meadow at Somers
787,500 BP1,30-20   5 Hudson St, Yonkers   8/6/2019   Serial Bond   2,340,000 BP1,30-22   8/6/2016   Serial Bond   20,312 BP1,40-01   Bronx River Stabilization @ Harney Rd   8/6/2016   Serial Bond   20,900 BLR2D-04   Bronx River Stabilization @ Harney Rd   Roof & Facade   Serial Bond   19,068 WC67-00   Serial Bond   19,068 WC67-00   10/4/2018   Serial Bond   807,918 WC79-03   Administration Bidg-Renovation   A/18/2018   Serial Bond   4,276,361 BCRS2-01   Infrastructure   Infr	9/25/2017	Serial Bond	1,123,554	BPL1A-04	1847 Crompond Rd, Peekskiii
8/5/2019 Serial Bond 2,340,000 BPL,30-22 G45 Main St., Paekskill Broxx River Stabilization @ Harney Rd 6/6/2016 Serial Bond 20,900 BLR09-01 Staff Facade 99,050 BLR09-01 Facade 99,050 BLR		Serial Bond			
3/3/2014   Serial Bond   Bond   Bol,130   BS\$14-03   Staff Facilities Rehab   Sol,130   BS\$14-03   Staff Facilities Rehab   Sol,130	7/30/2018	Serial Bond			
Serial Bond	8/5/2019	Serial Bond			
37/2016   Serial Bond   20,900   BLR2D-04   Staff Facilities Rehab   4/23/2019   Serial Bond   99,050   BLR2D-04   2019 Equipment   Health Science Renovation/Improvements   Administration Bidg-Renovation   Administration Bidg-Ren					
A 23/2019	6/6/2016				
10/3/2011					
10/4/2018					
4/16/2018   Serial Bond   Se					
6/12/2018   Serial Bond   4,276,361   BCR52-01   Serial Bond   228,640   BCR5D-01   Infrastructure Improvements 2016-20   Infrastructure Improvements Imprementation 2016-201   Infrastructure					
10/18/2019					
10/16/2017   Serial Bond   10,286   BDA01-04   BDA01-05   BDA01-					
2/25/2019   Serial Bond   1,241,000   BPS23-07   Police Vehicles & Accessories   1/14/2019   Serial Bond   3,126,419   RBM66-01   A/5/2012   Serial Bond   7,000   RGC18-01   Cart Path Rehab Maple Moor   Cart Path Rehab   Maple Moor   Cart Path Rehab Maple Moor   Cart Path Rehab   Maple Moor   Cart Path Rehab   Maple Moor   Cart Pat					
1/23/2019   Serial Bond   1,241,000   BPS23-07   Briss Bond   3,126,419   RBM06-01   Cart Path Rehab Maple Moor   Cart Path Rehab   Moor   Cart Path R					
1/14/2019					
A/5/2012   Serial Bond   7,000   RGC18-01   Cart Path Rehab Maple Moor   7/31/2012   Serial Bond   15,000   RGC18-01   George's Island Site Work   9/25/2019   Serial Bond   1,184,240   RGHI-1-01   Hudson Hills Improvements   3/28/2011   Serial Bond   1,000   RG(03-01   Glen Island Bridge Rehabilitation II   4/3/2018   Serial Bond   1,113,142   RGI05-01   Glen Island Seawall Reconstruction   S/15/2020   Serial Bond   55,263   RLAS5-01   Main House & Chinese Friendship Pavillion   Merestead Main House Rehab   Derby Racer   Carousel   Serial Bond   4,103,307   RP006-03   RP006-04   Carousel   Serial Bond   108,426   RP040-01   Admin Building Rehab   S/2/2016   Serial Bond   49,286   RP047-01   Playland Parking Lot Improvements   S8/6/2020   Serial Bond   251,733   RP054-01   Playland Parking Lot Improvement   RS/2019   Serial Bond   303,238   RSW01-02   RSW04-01   A/8/2019   Serial Bond   1,837,885   RTB10-01   A/8/2019   Serial Bond   1,837,885   RTB10-01   A/8/2019   Serial Bond   36,609   T0044-01   Tot Playground & Pathway Improvement Picnic Pavilion   Saxon Woods Balifield Rehab   Name					
7/31/2012 Serial Bond 15,000 RGC18-01 Cart Path Rehab Maple Moor 5/21/2018 Serial Bond 711,579 RGE03-01 George's Island Site Work 9/25/2019 Serial Bond 1,184,240 RGHH1-01 Hudson Hills Improvements 9/25/2011 Serial Bond 10,000 RGI03-01 Glen Island Bridge Rehabilitation II 4/3/2018 Serial Bond 1,113,142 RGI05-01 Glen Island Seawall Reconstruction Main House & Chinese Friendship Pavillion Marestead Main House & Chinese Friendship Pavillion Marestead Main House Rehab 7/15/2019 Serial Bond 4,103,307 RP006-03 Parby Racer 7/15/2019 Serial Bond 4,105,819 RP006-04 Carousel Sci/2/2016 Serial Bond 72,000 RP028-03 Bathrooms 8/6/2020 Serial Bond 49,286 RP040-01 Admin Building Rehab 9/2/2016 Serial Bond 49,286 RP040-01 Admin Building Rehab 9/2/2019 Serial Bond 592,590 RP053-01 Playland Parking Lot Improvements 9/2/3019 Serial Bond 644,606 RSW04-01 Saxon Woods Baltifield Rehab 9/2/2019 Serial Bond 1,837,885 RTB10-01 Tibbetts Brook Ballifield Rehab 9/2/2016 Serial Bond 812,192 T0048-01 Dynometer 7/17/2017 Serial Bond 812,192 T0048-01 HVAC at CMF					
5/21/2018         Serial Bond         711,579         RGE03-01         George's Island Site Work           9/25/2019         Serial Bond         1,184,240         RGHH1-01         Hudson Hills Improvements           3/28/2011         Serial Bond         10,000         RGI03-01         Glen Island Bridge Rehabilitation II           4/3/2018         Serial Bond         1,113,142         RGI05-01         Glen Island Seawall Reconstruction           5/15/2020         Serial Bond         55,263         RLAS5-01         Main House & Chinese Friendship Pavillion           10/18/2019         Serial Bond         1,724,681         RMS01-01         Merestead Main House Rehab           7/15/2019         Serial Bond         4,105,819         RP006-04         Carousel           5/2/2016         Serial Bond         72,000         RP028-03         Bathrooms           5/2/2016         Serial Bond         49,286         RP047-01         Playland Parking Lot Improvements           8/6/2020         Serial Bond         592,590         RP053-01         Playland Parking Lot Improvements           1/14/2019         Serial Bond         251,793         RP054-01         Playland Bathhouse Canopy Replacement           10/18/2019         Serial Bond         644,606         RSW01-02         Tot Playground & Pathwa					
9/25/2019					
3/28/2011   Serial Bond   10,000   RGI03-01   Glen Island Bridge Rehabilitation II					
4/3/2018         Serial Bond         1,113,142         RGI05-01         Glen Island Seawall Reconstruction           5/15/2020         Serial Bond         55,263         RLAS5-01         Main House & Chinese Friendship Pavillion           10/18/2019         Serial Bond         1,724,681         RMS01-01         Merestead Main House Rehab           7/15/2019         Serial Bond         4,103,307         RP006-03         Derby Racer           5/12/2016         Serial Bond         72,000         RP028-03         Bathrooms           5/12/2016         Serial Bond         108,426         RP040-01         Admin Building Rehab           5/12/2016         Serial Bond         49,286         RP047-01         Playland Parking Lot Improvements           8/6/2020         Serial Bond         251,733         RP053-01         Playland Parking Lot Improvements           10/18/2019         Serial Bond         251,733         RP054-01         Playland Baithhouse Canopy Replacement           10/18/2019         Serial Bond         303,238         RSW01-02         Tot Playground & Pathway Improvement Plonic Pavillon           4/8/2019         Serial Bond         1,837,885         RTB10-01         Runway 16/34 Rehab           3/11/2019         Serial Bond         96,609         T0044-01         Playland Poun					
5/15/2020         Serial Bond         55,263         RLAS5-01         Main House & Chinese Friendship Pavillion           10/18/2019         Serial Bond         1,724,681         RMS01-01         Merestead Main House Rehab           7/15/2019         Serial Bond         4,103,307         RP006-04         Carousel           7/15/2019         Serial Bond         72,000         RP028-03         Bathrooms           5/2/2016         Serial Bond         108,426         RP040-01         Admin Building Rehab           5/2/2016         Serial Bond         49,286         RP047-01         Playland Parking Lot Improvements           8/6/2020         Serial Bond         592,590         RP053-01         Playland Parking Lot Improvements           1/14/2019         Serial Bond         251,733         RP054-01         Playland Bathhouse Canopy Replacement           10/18/2019         Serial Bond         303,238         RSW01-02         Saxon Woods Ballfield Rehab           4/8/2019         Serial Bond         1,837,885         RTB10-01         Runway 16/34 Rehab           3/71/2019         Serial Bond         96,609         T0044-01         Relocation of Overhead Utilities           3/71/2017         Serial Bond         812,192         T0048-01         Relocation of Overhead Utilities		T T			
10/18/2019					
7/15/2019					
7/15/2019 Serial Bond 4,105,819 RP006-04 5/2/2016 Serial Bond 72,000 RP028-03 5/2/2016 Serial Bond 108,426 RP040-01 5/2/2016 Serial Bond 49,286 RP047-01 8/6/2020 Serial Bond 592,590 RP053-01 1/14/2019 Serial Bond 251,733 RP054-01 10/18/2019 Serial Bond 303,238 RSW01-02 4/8/2019 Serial Bond 644,606 RSW04-01 4/8/2019 Serial Bond 644,606 RSW04-01 3/11/2019 Serial Bond 1,837,885 RTB10-01 3/11/2019 Serial Bond 96,609 T0044-01 3/7/2016 Serial Bond 812,192 T0048-01 7/17/2017 Serial Bond 1,094,720 T0050-01 HVAC at CMF					
5/2/2016         Serial Bond         72,000         RP028-03         Bathrooms           5/2/2016         Serial Bond         108,426         RP040-01         Admin Building Rehab           5/2/2016         Serial Bond         49,286         RP047-01         Playland Parking Lot Improvements           8/6/2020         Serial Bond         592,590         RP053-01         Playland Pool Rehab           1/14/2019         Serial Bond         251,733         RP054-01         Playland Bathhouse Canopy Replacement           10/18/2019         Serial Bond         303,238         RSW01-02         Tot Playground & Pathway Improvement Plonic Pavilion           4/8/2019         Serial Bond         644,606         RSW04-01         Saxon Woods Ballfield Rehab           3/11/2019         Serial Bond         1,837,885         RTB10-01         Tibbetts Grook Ballfield Rehab           3/7/2016         Serial Bond         96,609         T0044-01         Dynometer           7/17/2017         Serial Bond         812,192         T0048-01         Relocation of Overhead Utilities           5/28/2020         Serial Bond         1,094,720         T0050-01         HVAC at CMF					
5/2/2016         Serial Bond         108,426         RP040-01         Admin Building Rehab           5/2/2016         Serial Bond         49,286         RP047-01         Playland Parking Lot Improvements           8/6/2020         Serial Bond         592,590         RP054-01         Playland Parking Lot Improvements           1/14/2019         Serial Bond         251,733         RP054-01         Playland Bathhouse Canopy Replacement           10/18/2019         Serial Bond         644,606         RSW01-02         Tot Playground & Pathway Improvement Picnic Pavilion           4/8/2019         Serial Bond         644,606         RSW04-01         Saxon Woods Ballfield Rehab           3/11/2019         Serial Bond         - A0118-01         Runway 16/34 Rehab           3/7/2016         Serial Bond         96,609         T0044-01         Dynometer           7/17/2017         Serial Bond         812,192         T0048-01         Relocation of Overhead Utilities           5/28/2020         Serial Bond         1,094,720         T0050-01         HVAC at CMF					
5/2/2016         Serial Bond 8/6/2020         Serial Bond 592,590         RP047-01 RP053-01         Playland Parking Lot Improvements           1/14/2019         Serial Bond 251,733         RP053-01         Playland Paol Rehab           10/18/2019         Serial Bond 303,238         RSW01-02         Tot Playland Bathhouse Canopy Replacement           4/8/2019         Serial Bond 644,606         RSW04-01         Tot Playland Bathhouse Canopy Replacement           4/8/2019         Serial Bond 54,606         RSW04-01         Saxon Woods Ballfield Rehab           3/11/2019         Serial Bond 7/10/2015         Serial Bond 812,192         Toud8-01         Dynometer           7/17/2017         Serial Bond 812,192         T0048-01         Relocation of Overhead Utilities           5/28/2020         Serial Bond 1,094,720         T0050-01         HVAC at CMF					
8/6/2020         Serial Bond         592,590         RP053-01         Playland Pool Rehab           1/14/2019         Serial Bond         251,733         RP054-01         Playland Bathhouse Canopy Replacement           10/18/2019         Serial Bond         303,238         RSW01-02         Tot Playground & Pathway Improvement Plonic Pavilion           4/8/2019         Serial Bond         644,606         RSW04-01         Saxon Woods Ballfield Rehab           3/11/2019         Serial Bond         80,509         T0044-01         Runway 16/34 Rehab           3/7/2016         Serial Bond         96,609         T0044-01         Dynometer           7/17/2017         Serial Bond         812,192         T0048-01         Relocation of Overhead Utilities           5/28/2020         Serial Bond         1,094,720         T0050-01         HVAC at CMF					
1/14/2019         Serial Bond         251,733         RP054-01         Playland Bathhouse Canopy Replacement           10/18/2019         Serial Bond         303,238         RSW01-02         Tot Playground & Pathway Improvement Plcnic Pavilion           4/8/2019         Serial Bond         644,606         RSW04-01         Saxon Woods Ballfield Rehab           3/11/2019         Serial Bond         1,837,885         RTB10-01         Tibbetts Brook Ballfield Rehab           3/11/2019         Serial Bond         96,509         T0044-01         Runway 16/34 Rehab           3/7/2016         Serial Bond         96,509         T0044-01         Dynometer           7/17/2017         Serial Bond         812,192         T0048-01         Relocation of Overhead Utilities           5/28/2020         Serial Bond         1,094,720         T0050-01         HVAC at CMF					
10/18/2019         Serial Bond         303,238         RSW01-02         Tot Playground & Pathway Improvement Picnic Pavilion           4/8/2019         Serial Bond         644,606         RSW04-01         Saxon Woods Ballfield Rehab           3/11/2019         Serial Bond         1,837,885         RTB10-01         Tibbetts Brook Ballfield Rehab           3/11/2019         Serial Bond         96,609         T0044-01         Dynometer           7/17/2017         Serial Bond         812,192         T0048-01         Relocation of Overhead Utilities           5/28/2020         Serial Bond         1,094,720         T0050-01         HVAC at CMF					
4/8/2019 Serial Bond 644,606 RSW04-01 Saxon Woods Ballfield Rehab 4/8/2019 Serial Bond 1,837,885 RTB10-01 Tibbetts Brook Ballfield Rehab 3/11/2019 Serial Bond - A0118-01 Runway 16/34 Rehab 3/7/2016 Serial Bond 96,609 T0044-01 Dynometer 7/17/2017 Serial Bond 812,192 T0048-01 Relocation of Overhead Utilities 5/28/2020 Serial Bond 1,094,720 T0050-01 HVAC at CMF					
4/8/2019         Serial Bond         1,837,885         RTB10-01         Tibbetts Brook Ballfield Rehab           3/11/2019         Serial Bond         - A0118-01         Runway 16/34 Rehab           3/7/2016         Serial Bond         96,609         T0044-01         Dynometer           7/17/2017         Serial Bond         812,192         T0048-01         Relocation of Overhead Utilities           5/28/2020         Serial Bond         1,094,720         T0050-01         HVAC at CMF					
3/11/2019 Serial Bond - A0118-01 Runway 16/34 Rehab 3/7/2016 Serial Bond 96,609 T0044-01 Dynometer 7/17/2017 Serial Bond 812,192 T0048-01 Relocation of Overhead Utilities 5/28/2020 Serial Bond 1,094,720 T0050-01 HVAC at CMF					Tibbelts Brook Ballfield Rehab
3/7/2015 Serial Bond 96,609 T0044-01 Dynometer 7/17/2017 Serial Bond 812,192 T0048-01 Relocation of Overhead Utilities 5/28/2020 Serial Bond 1,094,720 T0050-01 HVAC at CMF		Serial Bond			Runway 16/34 Rehab
5/28/2020 Serial Bond 1,094,720 T0050-01 HVAC at CMF	3/7/2016	Serial Bond			
5/28/2020 Serial Bond 1,094,720 T0050-01 HVAC at CMF	7/17/2017	Serial Bond	812,192	T0048-01	Relocation of Overhead Utilities
5/2/2016 Serial Bond 247,896 T0051-01 Bus Exhaust System at CMF	5/28/2020	Serial Bond	1,094,720	T0050-01	
	5/2/2016	Serial Bond	247,896	T0051-01	Bus Exhaust System at CMF

#### Series A page 2 of 2

Date Adopted	Type of Obligation	Tti Bond	Object or Pur	pose for which Authorized
11/18/2019	Serial Bond	1,524,428		Bus Voice & Data System
11/1/2016	Serial Bond		T016B-01	Maintenance & Supervisory Vehicles III
7/16/2018	Serial Bond		B0081-08	Record Center Renovations
3/18/2014	Serial Bond		B0086-01	Condensate & Energy Savings Controls Infrastructure Repairs, Parking Garage, White Plains 2012-16
1/29/2013	Serial Bond		BPF32-01	BRP over Bronx River (N & S of Leewood Dr) Eastchester
9/25/2019	Senal Bond		P0029-01 RB03C-01	June Rd (Rte124) Over Titicus River, North Salem BIN1037480
6/11/2018	Serial Bond Serial Bond		RB03D-01	Palmer Road Over Bronx River, Yonkers and Bronxville
4/9/2018 9/25/2019	Senai Bond Serial Bond		RB03Q-01	Grant Ave over Cent. West. Pkwy, White Plains
9/25/2019	Serial Bond		RB03U-01	Sherwood Ave over Bx River Pkwy, Yonkers
9/25/2019	Serial Bond		RB03Y-01	Main St over Bronx River, White Plains
7/15/2019	Serial Bond		RB131-01	Theo Fremd Ave, CR 64, Rye
10/18/2019	Serial Bond		RB133-01	Bedford Rd, CR 27 & 106, Pleasantville
1/14/2019	Serial Bond		RB141-01	Overhead Sign Replacement
6/11/2018	Serial Bond		RB145-01	Guiderali Replacement
6/11/2018	Serial Bond		RB148-01	Columbus Ave. CR 64, Mt Pleasant
7/15/2019	Serial Bond		RB171-01	Main St. CR 37 & 69II, Eastchester
7/15/2019	Serial Bond		RB172-01	Mamaroneck Ave, CR 8/8D, Mamaroneck
7/15/2019	Serial Bond		RB173-01	Marriaroneck Ave, CR 8A/8B, Harrison
1/14/2019	Serial Bond		RB188-01	Seven Bridges Rd, CR 21, New Castle
1/14/2019	Serial Bond		RB189-01	Westchester Avenue (EB), CR 62 White Plains
1/14/2019	Serial Bond		RB191-01	Union Avenue, CR 94, Harrison
1/14/2019	Serial Bond	887,405	RB192-01	Long Ridge Rd, CR 3, Pound Ridge
9/4/2018	Serial Bond		BIT36-03	2018 Approp
5/2/2016	Serial Bond		BIT38-01	Comm Log System Phase 1
10/30/2017	Serial Bond		BIT38-02	Comm Log System Phase 2
5/16/2016	Serial Bond		RBR01-05	Green Acres to Crane Rd
5/16/2016	Serial Bond		RBR02-02	Turf Recreation Field
5/6/2019	Serial Bond		RGP09-07	Vehicle Replacement
2/14/2020	Serial Bond		B035D-04	Various Equipment
9/18/2018	Serial Bond		RB03M-01	Mamaroneck Ave over Mineck
3/16/2015	Serial Bond		RB03R-02	Pier Rehab
9/25/2019	Serial Bond		RB03V-01	Oak St over Branx River, Yonkers
10/18/19	Serial Bond		P0024 - 02	P0024-02 Bronx River Parkway Rehab Program
10/18/19	Serial Bond		RB03N-01	Rehab of 9 Bridges
05/08/17	Serial Bond		RB03P-01	Old Albany Post over Sprout Brook Overhead Signs
01/14/19	Serial Bond		RB141-01	Overnead Signs Probation vehicles
06/11/18	Serial Bond	60,000	BPR01-02	Lionaroli Adiriciaz

Total Series A \$ 71,909,716

#### Series B

Date Adopted	Type of Obligation	Ttl Bond	Object or Purpose for which Authorized
12/5/2018 4/22/2020	Serial Bond Serial Bond	2,878,656,25	2019 Tax Certiorari judgements - Due & Payable 2020 Tax Certiorari judgements - Due & Payable
	Ttl Certs	\$ 3,757,270	-
Series Ć	Type of	•	
Date Adopted	Obligation	Ttl Bond	Object or Purpose for which Authorized
4/7/2014	Serial Bond	\$ 51,205,000	refund 2011A, 2011B, 2011C, 2012A, 2013B Authorization

Date	Typ <del>e</del>	Amount		
of	of	to be		
<u>Authorization</u>	<u>Obligation</u>	Issued	Object or I	Purpose for which Authorized
10/27/2014	G.O. Bond	40,007,920	SLI01	Reconstruction of Mamaroneck and New Rochelle Waste Water
8/6/2020	G.O. Bond	38,414,000	SY038	Pre-purchase and installation of last two NG/ADG gase fired engine generators at YJWTP
5/28/2020	G.O. Bond	18,700,000	A069A	Cost of compliance for Aircraft Deicing System Implementation
6/11/2020	G.O. Bond	18,000,000	SBB07	Cost of process equipment improvements at Blind Brook Waste Water Treatment Plant
8/6/2020	G.O. Bond	17,965,651	RP025	Design & construction of various store fronts along south boardwalk at Playland Park
6/11/2020	G.O. Bond	14,959,000	SNR20	Relining and Reconstruction of Mamaroneck/New Rochelle Twin Sludge Forcemain
4/22/2020	G.O. Bond	13,800,000	SY018	Cost of Sluice Gate replacement at Yonkers Joint Treatment Plant
8/6/2020	G.O. Bond	12,191,000	SY009	Construction associated with odor control and HVAC upgrades at YJWTP
7/23/2020	G.O. Bond	11,250,000	SM002	Rehab of outfall jetty bulkhead from Mantaroneck Wastewater Treatment Plant
10/18/2019	G.O. Bond	10,350,000	SOS95	Pumping Station Improvements - Ossining Sanitary Sewer District
5/28/2020	ĢG.O. Bond	10,304,031	T0050	Replacement of heating units and ventilation fans at Central Maintenance Facility, Yonkers
5/15/2020	G.O. Bond	10,000,000	T001X	Acquisition of various buses at Central Maintenance Facility, Yonkers
10/18/2019	G.O. Bond	9,812,654	P0024	Bronx River Pkwy Rehabilitation Program
8/6/2020	G.O. Bond	8,833,354	RP053	Remove 'rehabilitation of brick facade' and 'locker room renovations' from 114-2017
9/25/2019	,G.O. Bond	8,700,000	RB03U	Reconstruction of Sherwood Ave Bridge over Bronx River Pkwy in City of Yonkers
6/17/2019	G.O. Bond	8,200,000	SNR85	Rehabilitation of Drake Ave and Hudson Park Siphon Chambers
4/22/2020	G.O. Bond	8,172,000	SY024	Rehab of Yonkers Joint Treatment Plant Secondary System
6/11/2018	G.O. Bond	7,826,926	RB148	Rehabilitation of Columbus Ave from Lakeview Ave to Nanny Hagen Road
2/28/2020	G.O. Bond	7,800,000		Various roof work at Yonkers Joint Water Resource Recovery Facility
7/17/2017	G.O. Bond	7,700,000		Yonekrs Joint Wastewater Treatment Plant Grit Handling Improvements
4/22/2020	G.O. Bond	7,105,000		Cost of design, construction & roof replacement at Mamaroneck Wastewater Treatment Plant
9/18/2018	G.O. Bond	7,093,377		Design & construction for replacement of Mamaroneck Avenue bridge over Mamaroneck River
5/28/2020	G.O. Bond	7,020,000		Cost of reconstruction of three dams at Mountain Lakes Park in North Salem & Lewisboro
4/18/2016	G.O. Bond	6,800,000		SS Eval Survey, & capacity assurance, mgt, operation, rehab work Saw Mill Valley
7/15/2019	G.O. Bond	6,430,000	RB174	Rehabilitation of Mamaroneck Ave, C.R. 8C, White Plains - Bryant Ave to White Plains/Harrison Lin
6/3/2019	G.O. Bond	6,403,003		Design/construction for leachate collection system at MRF in Yonkers
1/14/2019	G.O. Bond	6,335,894		Replacement of overhead sign structures on County roadways
	G.O. Bond	6,200,000		Hudson River Museum Improvments
9/25/2019	G.O. Bond	6,000,000		Reconstruction of Oak St Bridge over Bronx River Pkwy in City of Yonkers
7/23/2020	.G.O. Bond,	5,900,000		Rehab of Primary Settling Tank at Port Chester Water Resource Recovery Facility
8/5/2019	G.O. Bond	5,760,000		Construction of affordable rental units at 645 Main Street in Peekskill
	G.O. Bond	5,750,000		Additional Steel Cells for Celular Bulkhead System at Hudson River Yonkers JWWTP
5/15/2020	G.O. Bond ,,	5,698,000		Acquisition of various buses at Cerrato Bus Garage, Valhalla
3/11/2019	G.O. Bond	5,617,981	A0118 🦼	Runway 16/34 Rehabilitation at Westchester County Airport
	G.O. Bond	5,588,818		Structural rehabilitation of the parking structure at County's White Plains Complex
9/25/2019	G.O. Bond	5,540,000	RB03Q	Reconstruction of Grant Avenue Bridge over Central Westchester Pkwy in City of White Plains

Date	Туре	Amount	2	
. of	of	to be		
<u>Authorization</u>	<b>Obligation</b>	Issued	Object or	Purpose for which Authorized
4/22/2020	G.O. Bond	5,398,000		Portion of the cost of running track and bleacher seating installation at Memorial Field, Mt Vernon
4/22/2020	G.O. Bond	5,398,000	RMF02	Portion of the cost of synthetic turf field installation at Memorial Field, Mt Vernon
4/22/2020	G.O. Bond	5,398,000	RMF02	Portion of the cost of building constructions at Memorial Field, Mt Vernon
5/15/2020	G.O. Bond	5,300,000	RPA03	Rehab of South County Trailway portion
5/2/2016	G.O. Bond	5,248,792	RP047	Playland Parking Lot Imp
6/24/2020	G.O. Bond	5,130,000	RĽEN2	Cost of renovating Lenoir Preserve buildings
6/11/2020	G.O. Bond	5,000,000	BPL1A	Cost of infrastructure improvements of affordable housing units in Yonkers
4/22/2020	G.O. Bond	5,000,000	BPL1A	Cost of infrastructure improvements of affordable housing units in New Rochelle
8/7/2017	G.O. Bond	5,000,000	SSM74	Additional Contrauction Management and Construction Cost Tarrytown Pump Station
12/12/2013		5,000,000	B0095	375 Executive Blvd, Elmsford rehabilitation (2012-2016)
1/14/2019	G.O. Bond	4,949,571	RBM06	Blue Mountain Reservation Dam project - Town of Cortlandt and Peekskill
7/16/2018	G.O. Bond	4,787,286	BIT32	Replacement of mobile (vehicle-mounted) radios used by emergency personnel
3/27/2020	G.O. Bond	4,750,000	BIT50	Cost of acquisition & installation of servers, equipment, software & implementation for DolT
	G.O. Bond	4,750,000	SY031	Rehabilitation or replacement of combined storm & sewer flow regulators and tide gates
8/6/2020	G.O. Bond	4,743,000	RCP7B	Construction for a new beach bathhouse at Croton Point Park
	G.O. Bond	4,725,967	BIT32	Replacement of portable and base station radios used by emergency personnel
5/28/2020	G.O. Bond	4,700,000		Rehab of 1.23 miles of roadway from Stevens Ave to Liberty Street in Mt Pleasant
10/18/2019	G.O. Bond	4,669,278		Rehabilitation of various bridges
6/12/2018	G.O. Bond	4,654,842		Rehabilitation of the Jail Kitchen at the Correctional Facility in Valhalla
9/25/2019	G.O. Bond	4,610,000		Reconstruction of Bronx River Pkwy Bridge (North and South of Leewood Drive)
8/6/2020	G.O. Bond	4,550,000		Replacement of roof at Bus Maintenance Facility at Valhalla Campus
10/18/2019		4,500,000		Sewer System Rehabilitation - Mamaroneck Sanitary Sewer District
7/15/2019		4,494,061		Design & construction of the rehabilitation of the Derby Racer Building and associated site work
7/23/2020		4,475,000		Purchase of 6 electric transit buses, along with related equipment and services
7/15/2019		4,410,000		Rehabilitation of Midland Ave, C.R. 72 - Playland Parkway to Port Chester/Rye Line
10/22/2018		4,400,000		Infrastructure associated with affordable housing at 135 S. Lexington Ave in White Plains
6/11/2018		4,349,516		Replacement of ASTM A 588 steel guide rail and related work on various county roads
7/15/2019		4,314,741		Design & construction of the rehabilitation of the Carousel Building and associated site work
3/13/2020		4,120,000		Rehabilitation of roadway from North Broadway to the Grant Ave Bridge
	G.O. Bond	4,108,842		Elimination of Various Structural Deficiencies at the North Yonkers Pump Station
2/13/2017		4,050,000		Leachate Collection System - overnight haulage vehicle staging area
4/30/2013		4,007,245		Airport terminal systems upgrade
10/18/2019		4,000,000		Yonkers Joint Water Resource Recovery Facility - Plant Wide Flood Mitigation
4/21/2014		4,000,000		Yonkers Joint Wastewater Treatment Plant - Cellular Bulkhead rehabilitation
7/15/2019		3,930,000		Rehabilitation of Mamaroneck Ave, C.R. 8/8D, Mamaroneck-Mamaroneck Ave Bridge to Mt. Please
3/13/2020	G.U. BOND	3,900,000	KR188	Rehab of 1.5 miles of roadway from Cassilis Ave to southbound 187 in Yonkers

Date	Type	Amount		
of	of	to be		
<u>Authorization</u>	<b>Obligation</b>	<u>Issued</u>		Purpose for which Authorized
4/27/2015	G.O. Bond	3,803,610		Port Chester wastewater treatment plant rotating biological contractor units
3/2/2015	G.O. Bond	3,797,273		Design contruction and contruction management of baggage screening area
10/18/2019	G.O. Bond	3,765,058		Restoration of Merestead Site Development/Buildings - Restoration of Main House
10/18/2019	G.O. Bond	3,750,000		Port Chester Water Recovery Facility - Plant Wide Flood Mitigation
4/8/2019	G.O. Bond	3,714,307		Rehabilitation of Tibbetts Brooks Park Ballfield in Yonkers
5/9/2011	G.O. Bond	3,710,000	BPL10	Acq. of land in Mt Vernon for Fair and Affordable Housing Units
3/31/2014	G.O. Bond	3,705,520		Ashford Avenue Bridge over I-87 and Saw Mill River Parkway
4/9/2018	G.O. Bond	3,600,000		Acquisition of various articulated buses for the Central Ave routes
5/15/2020	G.O. Bond	3,554,588		Rehab Main House at Lasdon Park & Arboretum, Somers
10/25/2019	G.O. Bond	3,508,407		Replacement of Playland Switchgear Bldg and Mechanisms
9/24/2018	G.O. Bond	3,500,000		Design & construction mgmt of new trunk sewer extension in the Saw Mill Sewer District
9/21/2015	G.O. Bond	3,375,222		Ground support equipment facility hangar C-1 Westchester County Airport
4/24/2017	G.O. Bond	3,328,000		Construction Management Cost for Thickeners and Sludge Handling Equipment
4/3/2018	G.O. Bond	3,325,978	RGI05	Reconstruction of the seawall at Glen Island Park
5/2/2016	G.O. Bond	3,310,145		Food Structures - Playland
9/25/2019	G.O. Bond	3,240,090		Reconstruction of Main St Bridge over Bronx River Pkwy in City of White Plains
7/15/2019	G.O. Bond	3,070,000		Rehab of Mamaroneck Ave, C.R. 8A/8B, Harrison - White Plains/Harrison Line to Mamaroneck Ave
12/14/2015	G.O. Bond	3,038,213		Kensico Dam Plaza reflecting pool restoration
7/17/2013	G.O. Bond	3,037,000		Yonkers Joint Treatment plant - odor control and HVAC upgrades
8/6/2020	G.O. Bond	3,028,000		Purchase of voting machines
10/22/2012	G.O. Bond	3,025,700		Construction costs for rehabilitation of pumping stations at Croton Point Park
10/18/2019	G.O. Bond	2,965,462		Construction and rehabilitation of Bedford Road, C.R. 27 and 106, Pleasantville
11/1/2016	G.O. Bond	2,900,000		Peekskill WWTP Secondary Process & Heating upgrades
7/17/2013	G.O. Bond	2,900,000	SPK12	Peekskill wastewater treatment plant mechanical, sludge handling upgrade
7/16/2018	G.O. Bond	2,847,668		Integrate Trunked Radio System with Transportation Communication system
4/21/2014	G.O. Bond	2,832,000		Ossining WWTP Boiler and Generator Replacement
7/15/2019	G.O. Bond	2,772,460		Replacement of Trunked Radio System for emergency service communication
8/21/2012	G.O. Bond	2,750,000		Cost of acquisition of Larkin Plaza supporting Warburton Riverview Affordable Housing
5/2/2016	G.O. Bond	2,705,257		Rehab Admin Bidg at Playland
7/16/2018	G.O. Bond	2,640,170		Replacement of County's wireless radio system for fire, EMS, police, and other emergency personne
3/13/2020	G.O. Bond	2,625,000	BES18	Renovations to Fire Training Yard at Dept of Emergency Services Fire Training Center in Valhalla
7/17/2017	G.O. Bond	2,600,000		Acquisition of Land Located on Route 22 in Lewisboro
6/28/2011	G.O. Bond	2,550,000	SY085	Design/constr mgtperm. slope stabiliz'n No. Yonkers Trunk Sewer
9/25/2019	G.O. Bond	2,544,721		Construction improvements of the Hudson Hills Golf Course
3/12/2012	G.O. Bond	2,512,792		Partial reconstruction Warburton Ave over Factory Lane
3/27/2020	G.O. Bond	2,500,000	BIT41	Cost of services & equipment for renovations at Guard Hill radio site in Bedford

Date	Type	Amount	*	
of	of	to be		
<u>Authorization</u>	<u>Obligation</u>	<u>issued</u>	Object or	Purpose for which Authorized
10/25/2019	G.O. Bond	2,500,000	SY085	Relining of various city-owned sewer lines - Yonkers Joint Treatment Plant
9/25/2019	G.O. Bond	2,500,000	BPL1A	Construction of affordable rental units at 11 Graden Street, New Rochelle
5/6/2013	G.O. Bond	2,500,000	A0097	Domestic water system improvements at County Airport
9/15/2014	G.O. Bond	2,468,838	B077C	Reconstruction of Mt Vernon office and Mt Vernon Annex building
6/11/2020	G.O. Bond	2,450,000	RD019	Cost of constructing food scrap composting and education facility in Valhalla
4/22/2020	G.O. Bond	2,450,000	SW011	Rehab of DEF Yorktown maintenance facility
5/16/2016	G.O. Bond	2,443,310	RBR01	Portion of Bronx River Reservation Pathway
3/30/2015	G.O. Bond	2,430,964	SBB06	Blind Brook WWTP - Performance maintenance
· · ·	G.O. Bond	2,400,000		Rehab of 1.12 miles of roadway from West Street to Route 127
9/26/2016	G.O. Bond	2,400,000	RGSL2	Sprain Lake Fairways - golfcourse renovations
5/6/2019	G.O. Bond	2,389,086		Rehabilitation of Inmate Showers and Floors at Westchester County Jail in Valhalla
3/13/2020	G.O. Bond	2,370,000	RB175	Rehab of .46 miles of roadway from the New Rochelle/Pelham Line to First Avenue
3/16/2015	G.O. Bond	2,342,192		Pier rehabilitation, Ashford Avenue Bridge, Ardsley/Dobbs Ferry
	G.O. Bond	2,340,000	BPL30	Purchase of real property located at 645 Main Street in Peekskill, for Fair Housing
	G.O. Bond	2,334,763		Fire Training Yard Renovation and Alteration
4/21/2014	G.O. Bond	2,300,000		Pump station rehabilitation program - Mamaroneck SSD
	G.O. Bond	2,265,000		Rehabilitation of Theodore Fremd Avenue, C.R. 54 - North Street to Purchase Street
	G.O. Bond	2,263,276		Miscellaneous restoration and rehabilitation (2011 - 2015)
	G.O. Bond	2,214,086		Replacement of voice radio paging system used to dispach fire departments & EMS agencies
4/22/2020	G.O. Bond	2,190,000	SPK30	Cost of roof replacement of various buildings at Peekskill Wastewater Treatment Plant
	G.O. Bond	2,150,000		Port Chester WWTP - Electrical System upgrade
	G.O. Bond	2,150,000		Passenger Elevator rehabilitation, Mount Vernon District Office
	G.O. Bond	2,125,585		Restrooms - Playland
· ·	G.O. Bond	2,100,000	•	Reĥab of .94 miles of roadway from Highland Ave to Cortlandt/Peekskill Line in Peekskill
	G.O. Bond	2,020,210		Design Construction and management of Eastvlew Pumping Station and Transmission Main
	G.O. Bond	2,014,639		Constr & Repairs for Pocantico Lake Dam with NYDEC order
4/22/2020	G.O. Bond	2,000,000	SY028	Cost of design and construction of electric & lighting systems of Yonkers Joint Treatment Plant
10/18/2019	G.O. Bond	2,000,000		Improvements to the County Correctional Facility Valhalla Campus
10/18/2019	G.O. Bond	2,000,000	SOS41	Ossining Water Resource Recovery Facility - Plant Wide Flood Mitigation
7/27/2015	G.O. Bond	1,938,310		Sewer system rehabilitation - Blind Brook SSD
	G.O. Bond	1,880,085		Construction of Infrastructure improvements to 1847 Crompond Road Peekskill
6/28/2011	G.O. Bond	1,872,340	RD004	Final closure - open areas Sprout Brook Disposal Facility
11/18/2019	·	1,872,332		New voice and data communications system for the Bee-Line bus system
	G.O. Bond	1,860,000		Fire Training Yard Renovation and Alteration
** * *	G.O. Bond	1,800,000	•	Rehab of roadway - Anderson Hill Road to Corporate Park Drive
6/19/2017	G.O. Bond	1,800,000	B0103	Cost of Planning Improvements to the Woodfield Cottage Detention Center at Valhalla

Date	Туре	Amount		
of	of	to be		
Authorization	Obligation	<u>Issued</u>	Object or I	Purpose for which Authorized
	G.O. Bond	1,790,203	RBR02	Bronx River Reservation - Scout Field
	G.O. Bond	1,773,174		Construction of Twin Lakes Dam thru NYSDEC Order
7/15/2019	G.O. Bond	1,725,000	RB171	Rehabilitation of Main Street, C.R. 37 & C.R. 69ll, Eastchester - various sections
	G.O. Bond	1,720,347	RP033	Imp/Repair Fire Suppression Systems at Playland
10/18/2019	G.O. Bond	1,700,000	SPK41	Peekskill Water Resource Recovery Facility - Plant Wide Flood Mitigation
12/3/2014	G.O. Bond	1,672,419	B042B	Roof replacement program (2012 - 2017) Norwood E Jackson Correctional Center
3/13/2020	G.O. Bond	1,650,000	RB178	Rehab of .64 miles of roadway from Harrison Ave to Boston Post Road
3/13/2020	G.O. Bond	1,650,000	RB204	Rehab of .86 miles of roadway from NYS Rt 120 to Airport entrance in North Castle
3/13/2020	G.O. Bond	1,635,000	RB164	Rehab of roadway on Westchester Ave from South Kensico Ave to Main Street in White Plains
4/9/2018	G.O. Bond	1,611,197	RB020	Reconstruction of Warburton Ave from Hastings/Yonkers Line to Broadway in Hastings
5/21/2018	G.O. Bond	1,602,860	RGE03	Rehabilitation of various sections of George's Island Park
5/8/2017	G.O. Bond	1,585,992	RB03P	Replacement Bridge Over Sprout Brook on Old Albany Post Rd
9/25/2019	G.O. Bond	1,550,000	P0028	Planning construction of Bronx River Pkwy Bridge
8/21/2012	G.O. Bond	1,536,937	SPK20	Forcemain replacement and installation for Peekskill Sanitary Sewer District
6/6/2016	G.O. Bond	1,533,446	BSS14	Coachman Family Center White Plains Improvements
	G.O. Bond	1,530,000	SY009	Yonkers Joint Treatment Plant Odor Control HVAC Upgrades Design, Conts, Pase III LEED
8/6/2020	G.O. Bond	1,524,000	BEL01	Purchase of equipment necessary to facilitate voting - poll pad units, print tablets, & accessories
6/11/2018	G.O. Bond	1,515,390	BPL1A	Construction of certain public infrastruction improvements in support of Hidden Meadows developme
5/21/2018	G.O. Bond	1,510,563	RPA01	Improvements to the Playland pathway
6/11/2020	G.O. Bond	1,500,000	SSM21	Cost of new relief sewer for section of Saw Mill Section B sanitary trunk sewer in New Castle
2/26/2018	G.O. Bond	1,500,000		Upgrade to Mamaroneck Wastewater treatment plant
3/16/2015	G.O. Bond	1,500,000		Access ramp to the Northbound Saw Mill River Parkway Ashford Avenue Bridge
5/2/2016	G.O. Bond	1,484,176	RP028	Garning Structures - Playland
7/15/2019	G.O. Bond	1,455,000	RB146	Rehabilitation of South Broadway & Post Road, C.R. 108 - Main Street to Mamaroneck Ave
3/13/2020	G.O. Bond	1,450,000	RB185	Rehab of roadway from Charles Point Ave to Route 9/9A
5/21/2013	G.O. Bond	1,447,954	A083A	Cost to upgrade County Airport terminal systems
5/2/2016	G.O. Bond	1,443,845	RP042	site improvements at Playland
	G.O. Bond	1,439,931		Replacement of various vehicles and equipment for the Department of Public Safety
7/16/2018	G.O. Bond	1,414,532		Renov conf rm, kitchen, restroom, exterior facade, warehouse, loading dock floor rehab and related
3/13/2020	G.O. Bond	1,400,000		Rehab .7 miles of roadway from King Street to Putnam Ave in Port Chester
9/25/2019	G.O. Bond	1,400,000	RB202	Construction rehabilitation of roadway from Farragut Pkwy to Hillside Ave, Hastings on Hudson
9/25/2019	G.O. Bond	1,375,000		Property Acquisition
	G.O. Bond	1,342,489		Exterior infrastructure repairs, White Plains (2011 - 2015)
5/2/2016	G.O. Bond	1,327,321		Playland Employee Areas
6/11/2020	G.O. Bond	1,300,000	T034A	Cost of replacing underground diesel tanks with above ground tanks in Valhalla
10/22/2018	G.O. Bond	1,272,813	BPL1A	Infrastructure assocated with construction of affordable units at 25 Sout Regent St in Port Chester

Date	Туре	Amount		
of	of	to be		7
<u>Authorization</u>	<b>Obligation</b>	<u>Issued</u>	Object or l	Purpose for which Authorized
1/14/2019	G.O. Bond	1,250,000	RB192	Rehab of roadway - Pine Brook Road to Fox Hill Road
6/15/2015	G.O. Bond	1,250,000	SPK14	Peekskill wastewater treatment plant - secondary process and heating systems upgrade
12/6/2010	G.O. Bond	1,215,585	RGIP9	Improvements to Blue Mountain Reservation, George Island Park + Gorge Prk
7/15/2019	G.O. Bond	1,205,000	RB137	Rehabilitation of Pelham Parkway, C.R. 70 - Fulton Ave Bridge to Boston Post Road
9/25/2019	G.O. Bond	1,200,000	P0027	Planning construction of Bronx River Pkwy Bridge (North of Greenacres Ave) over Bronx River Pkw
7/15/2019	G.O. Bond	1,200,000	RGI03	Design of rehabilitation of below deck elements of Glen Island Bridge
6/19/2017	G.O. Bond	1,200,000	SM095	Design Contruction Management of Rehabilitation Fenimore Rd and Weaver St Pumping
1/14/2013	G.O. Bond	1,197,838	RP010	Playland storm reconstructionH
4/27/2015	G.O. Bond	1,172,584	T0047	Replacement HVAC system at Cerrato maintenance facility
7/15/2019	G.O. Bond	1,170,546	BIT32	Replacement of radio dispatch & communication systems used by County Police
5/23/2011	G.O. Bond	1,153,969	RB107	Repair to NorthSt White Plains from Hutch Pkwy to W.P. Rd
8/17/2017	G.O. Bond	1,150,000	BSS15	Construction Upgrades to North Wing of County Owned Voulunteers of America Shelter Valhalla
3/27/2013	G.O. Bond	1,140,000	BPL10	Land acquisition at 150 Lake Street, White Plains for Fair Affordable Housing
4/8/2019	G.O. Bond	1,100,000		Final phase of rehabilitation of the Westchester County Dept of Emerg Serv Main Facility
6/2/2014	G.O. Bond	1,098,530	BIT31	Health inspections system replacement at Department of Health
5/5/2014	G.O. Bond	1,098,458	X10-19	Clean Air Quality Service Inc & West Fair Elec. Contractors settlement
9/19/2011	G.O. Bond	1,086,000		Repair of additional steel cells for bulkhead sys. on Hudson River at Yonkers Joint Treatment Plant
12/3/2014	G.O. Bond	1,077,781		Roof replacement program (2007 - 2011) Norwood E Jackson Correctional Center
	G.O. Bond	1,075,242		Replacement of the wearing surface of existing ballfield at Saxon Woods Park in White Plains
	G.O. Bond	1,072,507		Reçonstruction of access road
	G.O. Bond	1,050,000		Design of rehabilitation of above deck elements of Glen Island Bridge
	G.O. Bond	1,050,000		HVAC System Upgrade at Labs & Research Building Equipment Upgrade
	G.O. Bond	1,030,000		Pondfield Road Bridge Planning Reconstructions
•	G.O. Bond	1,005,000		Rehabilitation of Highland Road, C.R. 308 - East Purchase Street to Harrison/Rye Town Line
	G.O. Bond	1,000,000		Installation of Electric vehicle charging stations across county
	G.O. Bond	1,000,000		Cost of planning storm water management in Westchester County Airport
	G.O. Bond	1,000,000		Acquisition of various equpment associated with maintenance of County roadway system & facilities
12/17/2019		1,000,000		Sewer System Rehabilitation - Blind Brook Sanitary Sewer District
	G.O. Bond	1,000,000		Reconstruct the Hillside Avenue bridge in the Village of Mamaroneck
10/18/2019		1,000,000		New Rochelle Water Resource Recovery Facility - Plant Wide Flood Mitigation
10/18/2019		1,000,000		Pumping Station Improvements - Ossining Sanitary Sewer District
10/18/2019		1,000,000		Rehabilitation of pump stations - Main St Pumping Station, Ludlow Street Pumping Station
	G.O. Bond	1,000,000		Construction of new Greenwich Road bridge over Mianus River in Town of Bedford
	G.O. Bond	1,000,000		Structural Rehab of Historic Towers at Playland
10/22/2012		1,000,000		Construction and repair costs to Mamaroneck's sanitary sewer district
5/28/2020	G.O. Bond	980,000	BH3C	Acquisition of computer equipment, hardware and software For DolT

Date	Туре	Amount ;		
of	of	to be		
<u>Authorization</u>	<u>Obtigation</u>	<u>issued</u>		Purpose for which Authorized
11/23/2015		975,829	7	Kingsland Point Park infrastructure
10/18/2019	G.O. Bond	950,000	>	Partial reconstruction of existing maintenance garage on Valhalla WCC campus
9/4/2018	G.O. Bond	950,000		Design, construction & construction mgmt for rehab of loading dock, lobby, & reception area
7/17/2017	G.O. Bond	947,685		Cost of Relocation of Overhead Utilities at the Bus Maintenenace in Yonkers Facility
	G.O. Bond	940,000		Improvements to General Maintenance Facility for Parks Thompson St in Crestwood
2/14/2020	G.O. Bond	925,000		Design for replacement of the existing Boston Post Road bridge over Playland Parkway
9/17/2018	G.O. Bond	918,154	RPA03	Construction of improvements to the North County Trailway
12/10/2012	G.O. Bond	905,456		System-wide Post Storm Reconstruction and Rehabilitation
4/22/2020	G.O. Bond	900,000		Cost of design, construction & roof replacement at Blind Brook Wastewater Treatment Plant
4/22/2020	G.O. Bond	900,000	SPS30	Cost of design, construction & roof replacement at North Yonkers Pump Station
7/17 <b>/</b> 2017	G.O. Bond	900,000	SNY95	Rehabilitation of Hastings Pumping Station
6/15/2015	G.O. Bond	900,000		Pump station rehabilitation program - sewer district
6/6/2016	G.O. Bond	893,030		Putnam Right-of-Way/ South County Trailway Pedestrian and bicycle pathway
2/14/2020	G.O. Bond	875,000		Design for reconstruction of the Louisa Street Bridge in Peekskill
	G.O. Bond	867,136		Purchase of Equipment to Replace Telephones and Associated Equipment
9/12/2016	G.O. Bond	860,000	BPL50	Property aquistion
6/17/2019	G.O. Bond	850,180		Acquisition and installation of software and appliances for IT
3/13/2020	G.O. Bond	850,000		Rehab of .42 miles of roadway from Buchanan/Peekskill line to Louisa Street in Peekskill
3/13/2020	G.O. Bond	850,000	RB196	Rehab of .36 miles of roadway from Sunnybrook Road to BRP Entrance Ramp in Yonkers
4/18/2016	G.O. Bond	850,000	S0S91	Design & Construction Crotonville Pump Station
10/18/2019	G.O. Bond	845,000		Sewer System Rehabilitation - Peekskill Sanitary Sewer District
5/20/2019	G.O. Bond	831,423		Purchase of equipment and related services for overhaul of storage system
5/16/2016	G.O. Band	825,000		Planning recreational area improvements to WW parks in Mount Vernon
5/20/2019	G.O. Bond	822,247	BIT45	Purchase of equipment and other services for upgrade of surveillance systems at WC office building
4/16/2018	G.O. Bond	821,954	WCC79	Roof Replacement Various Buildings - WCC
4/20/2015	G.O. Bond	815,000	BES14	Equipment storage building for DES
10/25/2019	G.O. Bond	800,000	SNY95	Design and construction - Dobbs Ferry Pumping Station in North Yonkers Sanitary Sewer District
5/28/2013	G.O. Bond	800,000	SW023	Prelim.: improvemts to Briarcliff Pump Stn.
7/30/2018	G.O. Bond	787,500	BPL30	Purchase property at 5 Hudson Street in Yonkers to preserve affordable AFFH rental units
5/9/2011	G.O. Bond	784,000	BPL01	Mt Vernon - La Porte
6/6/2016	G.O. Bond	782,420	BPL50	98 Washington Avenue Village of Pleasantville - Development Cost
6/15/2015	G.O. Bond	769,701	SW070	Flow Monitoring Program
7/11/2011	G.O. Bond	755,328	RB2YY	Rehabilitation of bridge located on Old Post Road over Playland Parkway
10/18/2019	G.O. Bond	750,000		Mamaroneck Water Resource Recovery Facility - Plant Wide Flood Mitigation
12/12/2011	G.O. Bond	750,000		Improvements to 4th St Playground in Mount Vemon
5/23/2011	G.O. Bond	750,000	B014B	White Plains complex bldg exteriors rehap & repairs 2006-2010

Date	Туре	Amount	) 	
of	of	to be		
<u>Authorization</u>	<b>Obligation</b>	<u>Issued</u>	Object or l	Purpose for which Authorized
3/13/2020	G.O. Bond	725,000		Rehab of .4 miles of roadway from NYS Rt 22 to Kensico Park entrance in North Castle
1/14/2019	G.O. Bond	718,570	BPL40	Stormwater Management- Various County Facilities II
1/22/2013	G.O. Bond	703,886	RWPR1	Replacement-Pleasantville Road Bridge over Pocantico River
4/16/2013	G.O. Bond	700,000	SBB85	Sewer system rehabilitation - Blind Brook sanitary sewer district
11/24/2014	G.O. Bond	694,237	BPL50	Construction and improvements to 54 Hunts Place, New Castle
4/20/2015	G.O. Bond	690,000	BES15	FTC instructor & locker facilities additions
11/9/2015	G.O. Bond	688,410	BSS15	Infrastructure improvements to shelter facilities - Volunteers of America shelter
8/7/2017	G.O. Bond	685,000	BPS26	Roof Replacement of the Special Operations Division Garage at Valhalla Campus
1/14/2019	G.O. Bond	681,149	RP054	Replacement of existing canopy system on Playland Bathhouse
	G.O. Bond	675,000		Rehab and improvements of Hilltop Hanover Farm in Yorktown Heights
	G.O. Bond	670,000	BLR10	Cost of Partial Reconstruction of the Dept of Labs and Research Facility
3/11/2013	G.O. Bond	662,909	BCR24	Installation of tele-corrections video visitation systems and associated equipment
	G.O. Bond	657,000	BPL30	Purchase of land located at 65 Lake Street in White Plains for Fair Housing
	G.O. Bond	651,425	SY016	Yonkers Joint wastewater treatment plant - additional water service
	G.O. Bond	650,000	BIT47	Cost of network & security infrastructure upgrades in various county department's locations
	G.O. Bond	650,000		Design in connection with replacement of existing fire suppression system
12/12/2013		650,000	RBR04	Bronx River reservation pathway - preperation and design
	G.O. Bond	649,417		Impreovements to East Main Street in the city of Peakskill , CR 25I and 25
	G.O. Bond	639,020		Fort Hill Road (C.R. 142 ) rehabilitation in City of Yonkers
	G.O. Bond	632,521		Replacement of cooling tower and piping at New Jall Valhalla Campus
	G.O. Bond	625,000		County Center Roofs
	G.O. Bond	602,337		DOIT fund acquisition of equipment, software & Implementation for business & disaster recovery
	G.O. Bond	600,000		Humidity control in the microbiology division at the Dept of Labs & Research facility in Valhalla
	G.O. Bond	600,000		Lasdon Infrastructure/Site work !!
	G.O. Bond	600,000		Sewer District Heavy Equipment Replacement
	G.O. Bond	600,000		Sewer System Rehabilitation - Ossining Sanitary Sewer District
	G.O. Bond	600,000		Infirmary / Suicide Prevention Area facility at Westchester County Corrections facility
6/28/2011		580,000		Columbus Park, Port Chester
	G.O. Bond	579,686		
	G.O. Bond	569,718		Repairs and upgrade of the Alexander Street influent Structure
6/11/2020		561,000		Cost of reconstruction of two forcemains from Mamaroneck WWTP to New Rochelle WWP
7/17/2017		560,440		New Vehicle Storage Facility for Special Operations Division Valhalla
	G.O. Bond	560,000		Purchase of equipment to uprade the Repository for Intergrated Criminal Information
6/11/2013		544,097		Relocation of Hastings Forcemain, North Yonkers Sewer Disctrict
4/30/2013		542,800	SW006	Vulnerability assessment studies
9/18/2018	G.U. Bond	539,776	RB134	Rehab of roadway from Welcher Ave to South St - milling, resurfacing, curbing, sidwalk ramps, etc

Date	Туре	Amount		
of	of	to be		•
<u>Authorization</u>	<u>Obligation</u>	<u>lssued</u>		Purpose for which Authorized
4/22/2020	G.O. Bond	525,000		Portion of the cost of skate park installation at Memorial Field, Mt Vernon
12/7/2018	G.O. Bond	520,373		Design & construction associated with replacement of AC system at WCC Library
11/1/2016	G.O. Bond	519,982		Infrastructure rehab Mt Kisco Dist Office
6/24/2020	G.O. Bond	500,000		Cost of purchasing and installing software and appliances for employee productivity systems
6/24/2020	G.O. Bond	500,000		Cost of purchasing equipments & services for overhauling the data storage systems
2/28/2020	G.O. Bond	500,000		First phase of upgrades to technology equipment, software, and systems for DA's Office
10/18/2019	G.O. Bond	500,000		WCC Technology Upgrades (new kiosk PC's, PC, laptop, MAC replacements, phones, routers)
6/6/2016	G.O. Bond	500,000		Studies to Evaluate Design of Cap Imprv at Wastewater Treatment Plants or other for Transp
4/18/2016	G.O. Bond	500,000		Design & c/m Rehab of Steel and Stone Bulkheads along Byram Riv - Portchester
4/4/2016	G.O. Bond	500,000		E911 replacement equipment phase II
10/19/2015	G.O. Bond	500,000		Water storage facilities and maintenance program
6/27/2011	G.O. Bond	500,000		Improvements and repair to dam at Woodlands Lake at VE Macy Park
	G.O. Bond	490,083		Cost of design of improvements to Palmer Road over Bronx River Parkway in Yonkers
1/23/2017	G.O. Bond	472,636		County portion of flood mitigation project in County (ammended)
4/19/2012	G.O. Bond	460,000		Partial reconstruction of buildings at Blue Mountain Reservation in City of Peekskill and Cortlandt
6/6/2011	G.O. Bond	452,955		Infrastructure Impr - Fair & Affordable Housing - Heritage Homes
10/15/2013	G.O. Bond	450,000		Blue Mountain reservation site work in Town of Cortlandt and Peekskill
1/22/2013	G.O. Bond	450,000		Rehabilitation of bridges over Ardsley Road over Bronx River and Bronx River Parkway over Scarsc
6/8/2015	G.O. Bond	445,965		Property Aquisition
	G.O. Bond	443,471		Replacement of Tarrytown forcemain for sewage system
5/20/2019	G.O. Bond	442,029		IT upgrade and replacement of obsolete network, security, software, and hardware components
10/8/2010	G.O. Bond	433,000		Improv to Phys Ed fields
2/28/2020	G.O. Bond	425,000		Design, construction management, & costs for replacement of roofs - Port Chester WWTP
10/18/2019	G.O. Bond	425,000		Interior Infrastructer Repairs, White Plains Complex - 112 East Post Road & 85 Court Street
6/15/2015	G.O. Bond	425,000	* * *	Port Chester Wastewater treatment plant - roof replacements
5/15/2020	G.O. Bond	423,000		Acquisition of vehicles & equipment for Parks Dept
6/15/2015	G.O. Bond	420,000		Forcemain replacement, various districts
10/19/2015	G.O. Bond	417,890		Emergency communications center renovations
	G.O. Bond	415,626		Purchase of replacement paratransit vehicles and associated equipment
4/24/2017	G.O. Bond	413,137		Acquisition of Computer Server Equipment
12/3/2014		408,947		Roof replacement program (2012 - 2017) Valhalla Campus Mount Pleasant
10/18/2019	G.O. Bond	400,000		Recreational area improvements to the County's Saxon Woods Park
9/25/2019		400,000		Stormwater Management
11/27/2017		400,000		Preparation of Sumeys Preliminary and Detailed Plans Tarrytown Kensico Trailway/Bikeway
6/19/2017	G.O. Bond	400,000		Cost of Planning Salt Storage Facilities For Dept of Parks
6/9/2014	G.O. Bond	400,000	BPS15	Renovations to Public Safety headquarters

Date	Туре	Amount		
of	of	to be	1	±
<u>Authorization</u>	<b>Obligation</b>	Issued	Object or	Purpose for which Authorized
12/12/2013	G.O. Bond	400,000	RWW03	Wilson's Woods, Mount Vernon site work
4/19/2012	G.O. Bond	400,000	RBM05	Blue Muontain Sports Center rehabilitation located in Cortlandt
6/13/2011	G.O. Bond	399,083	RML01	Emergency Electric & Pool Rehab
	G.O. Bond	393,000	WCC83	Infrastructure Upgrade Various Buildings - WCC
3/7/2016	G.O. Bond	385,000	BPL30	164 Phyllis Court, Yorktown - Cost of acquisition
	G.O. Bond	384,688	SW022	Sewer district heavy equipment replacement
	G.O. Bond	381,000		Rehab 10 West Main Hastings
	G.O. Bond	380,000	BLR2D	New and replacement equipment for Labs - public health, forensic, toxicology, medical examiner lab
3/13/2020	G.O. Bond	380,000	RB198	Rehab of .25 miles of roadway from Route 22 to Byram Lake Road in North Castle
	G.O. Bond	375,000		Rehab of roadway - Cedar Lane to McKesson Hill Road
	G.O. Bond	375,000		Merestead Park / Site Development in Town of Bedford
	G.O. Bond	370,000		Cost of Planning Recreational Are Improvements at Kingsland Point Park - Tarry Town
	G.O. Bond	369,991		Interior infrastructure repairs, White Plains Complex (2011-2015)
	G.O. Bond	365,430		Rehabilitiation of bridge fascia - June Road Over Titicus River
	G.O. Bond	365,000		Cost of tennis courts construction at Memorial Field, Mt Vernon
	G.O. Bond	363,769		Cost of new computerized probation criminal court offender management system
	G.O. Bond	354,887		Reconstruction of Bloomer Road, CR 39, North Salem
	G.O. Bond	350,000		Cost to repair & replace electrical duct banks that serves Glen Island Pumping Station, New Rochell
	G.O. Bond	350,000		Purchase and installation of new diesel exhaust storage tank dispenser system at Cerrato bus garac
	G.O. Bond	350,000		Improvements to Christopher Ridley Plaza at 85 Court Street in White Plains
	G.O. Bond	350,000		Replacement of mental health case management billing system
	G.O. Bond	350,000		Mohansic maintenance facility
	G.O. Bond	350,000		Dunwoodie Golf course, Yonkers facility improvements
	G.O. Bond	350,000		County-wide boiler replacement
	G.O. Bond	343,934	and the second second	Yorkers Jolint Wastewater treatement plant - secondary system rehab
	G.O. Bond	340,743		Acquisition of new and replacement equipment for the Department of Labs and Research
	G.O. Bond	340,000		Nature Center renovations at Marshlands Building
12/12/2013		340,000		Cranberry Lake - Nature Center and other associated site work
	G.O. Bond	334,974		Design constructions management for Greenacres Avenue over Bronx River
7/18/2016		334,443		County-owned transit facilities and passengers on transit vehicles Security and Safety Imprv
	G.O. Bond	325,000		Radio Site infrastructure impreovements at various WC factilities
	G.O. Bond	320,737		General Infrastructure - roofing systems at various Parks locations
	G.O. Bond	320,000		Mount Vernon District Office building - partrial reconstruction
	G.O. Bond	320,000		Butlerville Road over Croton River, Somers
9/19/2011		313,423		Partial reconstruction of various buildings at WCC
7/17/2017	G.O. Bona	310,000	BUK55	Replacement of the Security Window and Associated Masonry and Farade in the G Block of Jail

Date	Туре	Amount	. •	
of	of	to be	<b>2</b> ;	ş
Authorization	Obligation	Issued	Object or F	Purpose for which Authorized
11/14/2016	G.O. Bond	310,000	RMAC3	Planning Recreational Area Improvements
	G.O. Bond	309,832	B0109	Salt storage shed at Public Works Operations are in Valhalla
	G.O. Bond	308,392	RCC10	County Center Site Work - Prelimenary/ detailed plans and survery preperations
9/25/2019	G.O. Bond	306,000	BPL30	Finance the purchase of real property, including three unit rental building at 162 Lincoln
10/7/2014	G.O. Bond	301,640	BPL50	Construction and improvements for 425 Saw Mill River Road
10/18/2019		301,000	WCC79	WCC roof replacements - various locations
5/28/2020	G.O. Bond	300,000	RD017	Cost of study to evaluate all building systems and equipments at Material Recovery Facility, Yonken
10/18/2019	G.O. Bond	300,000	SNR85	Sewer System Rehabilitation - New Rochelle Sanitary Sewer District
6/3/2019	G.O. Bond	300,000	BPL26	Initial design of project to mitigate flooding along the Hutchinson River
3/23/2015	G,O. Bond	300,000		Quaker Bridge Road over Croton River
10/15/2014	G,O, Bond	300,000		General Infrastructure - Parks Dams & Bridges II
9/21/2015	G.O. Bond	298,562		Low rise building renovation, White Plains
4/21/2014	G.O. Bond	298,000		Mamaroneck Wastewater treatment plant, primary, secondary, heating and chemical handling upgra
3/26/2012	G.O. Bond	296,352		Finance cost of farade repairs at MOB in WP
3/23/2015	G.O. Bond	280,000		Tuckahoe Road bridge over Bronx River, Yonkers and Tuckahoe
9/25/2017	G.O. Bond	278,671		Roof Replacement and Exterior Improvements of the Automotive Garage at Hawthome
5/21/2018	G.O. Bond	277,553		Maple Moor Golf Course - construction of new maintenance facility
11/30/2015	G.O. Bond	275,967	RB03S	Fulton Ave Bridge
12/12/2013	G.O. Bond	275,934		Scout Field recreational improvements on Bronx River reservation in Mount Vernon and Yonkers
1/14/2019	G.O. Bond	275,000		Rehab of roadway - Marnaroneck Ave to West Street
12/12/2011	G.O. Band	270,490		Muscoot Farm, Somers area improvements for planning recreational area
1/23/2017	G.O. Bond	269,183		Contrauction Improvement to Lenoir Preserve
2/28/2020	G.O. Bond	268,000		Design, construction management, & costs for sewer lines & manholes in Ossining Sewer District
6/6/2016	G.O. Bond	266,273		22 Pierce Street Town of Cortlandt - Acquisition
4/7/2014	G.O. Bond	265,890		Peekskill District Office building - partrial reconstruction
7/17/2017	G.O. Bond	265,000	BPS28	Replacement of Emergency Generator and Associated Work for Dpt of Public Safety
10/18/2019	G.O. Bond		RWW03	Design in connection with planning playground improvements to Willson's Woods Park
5/2/2016	G.O. Bond	256,049		New Bus Exhaust System
10/30/2017	G.O. Bond	255,940		Acquisition of Capital Improvements for The Country's Critical Communication Logging System
5/20/2013	G.O. Bond	255,449		Infrastructure Route 6 & Clayton - Somers
9/21/2015	G.O. Bond	253,541		Radio site infractructure
6/24/2020	G.O. Bond	250,000		Cost of purchasing equipments & software necessary for data storage and backup system
5/28/2020	G.O. Bond	250,000		Acquisition of custom-designed tractor trailer for food scrap recovery
5/28/2020	G.O. Bond	250,000	~ 1	Cost of feasibility study of automated parking payment system for Parks Dept
********	G.O. Bond	250,000		Rehab of .11 miles of roadway from east end of 1684 bridge overpass to Daniel Road in North Salen
5/6/2019	G.O. Bond	250,000	BIT36	Purchasing necessary software for Department of Information technology

Date	Туре	Amount		
of	of	to be		
<u>Authorization</u>	Obligation	<u>Issued</u>		Purpose for which Authorized
6/19/2017	G.O. Bond	250,000		Cost of Phase IV of The Video Surveillance Equipment Upgrade Program
6/5/2017	G.O. Bond	250,000	RCL02	Cost of Planning Recreational Area Improvements to Cranberry Lake Preserve, North White Plains
9/12/2016	G.O. Bond	250,000		41,42 Old Bedford Rd Lewisboro
9/21/2015	G.O. Bond	250,000		Low rise building improvements, White Plains (2015-2019)
11/9/2015	G.O. Bond	249,624		Roadway lightning
12/2/2011	G.O. Bond	245,156	SM087	North Castle Quarry Heights sewer system design and construction management
	G.O. Bond	241,575	BLR2D	Acquisition of Lab Equipment for Department of Labs and Research
4/9/2018	G.O. Bond	237,226		Harding Avenue - Cost of design, construction management, and construction for rehab
8/31/2015	G.O. Bond	228,764		Additional funding for Wilmot Road CR 113, Eastchester
9/23/2013	G.O. Bond	228,401		Winbrook Phase I Affordable Housing Development in White Plains
6/1/2015	G.O. Bond	227,595		County Center seating
5/22/2017		225,000		Cost of Preparation for Water and Electric Upgrades at Georges Island
5/22/2017			RWPR4	Cost of Planning Recreational Area Improvements at Ward Pound Ridge Reservation
11/18/2019			WCC82	WCC construction of parking lot facilities and related site improvements
4/24/2012		222,859		Pump station rehabilitation program for Hutchinson Sewer Disctrct
	G.O. Bond	220,000		Alternative Energy Systems - Design w/ Installation of Internal Heat Recovery System at Labs & Re:
4/18/2016		219,050		18 Minkel Rd Ossining
5/23/2011		211,715		Design & Rehab of Tarrytown Lighthouse
10/30/2017		209,658		Acquisition of E-911 Replacement Equipment
1/14/2019		209,353		Reĥab of roadway - Orchard Drive to Beech Street
7/17/2013		201,985		Data Center upgrades - for County's two primary data centers
6/24/2020		200,000		Cost of study to evaluate long term needs of Hilltop Hanover Farm, Yorktown Heights
	G.O. Bond	200,000		DOIT enterprise GIS hardware & software, consulting, data development, mobile tech & applications
9/25/2017		200,000		Cost of Improvements at Public Safety HQ in Hawthorne
	G.O. Bond	200,000		Yonkers Joint Treatment Plant - Evaluation of Plant Electric and Lighting Systems
	G.O. Bond	200,000		Rehabilitation of staff lounge facility
9/16/2015		200,000		FAH 19 Park Avenue, Goldens Bridge in Town of Lewisboro
4/28/2014	G.O. Bond	200,000		Aerial photos and digital mapping - NYS Capacity Assurance, Management, Operation & Maint. Pro
5/2/2018	G.O. Bond	197,811		Maple Moor Golf Course - construction of complete rehabilitation of the cart path system
12/11/2017		196,820		Improvements to Pleasantville Rd and Adjacent Turn Lane Enhancements
3/3/2014	G.O. Bond	187,813		Stormwater management - both sides of Bronx River by Town of Eastchester and City of Yonkers
10/15/2012	G.O. Bond	184,651		Upgrade for the computerized jall management system
10/17/2016		180,000		2906 Old Yorktown Rd, Yorktown
10/17/2011		179,719		Labs and Research equipment acquisition for forensic and toxicology labs (2006-2010)
7/15/2019		175,000		Acquisition of a community outreach mobile office truck for use by County Clerk
6/2/2014	G.O. Bond	173,990	A066C	Msc Airport rehab

\*\*\*

Date	Туре	Amount		
of	of	to be		
Authorization	Obligation	<u>Issued</u>	Object or l	Purpose for which Authorized
3/3/2014	G.O. Bond	173,150	BPL23	Stormwater management - restoration of floodplain and wetlands in Mamaroneck and Hamson
12/16/2013	G.O. Bond	169,771	RB121	Broad Street Viaduct, CR 132, Yonkers roadway rehabilitation and bridge improvemnets
8/7/2017	G.O. Bond	162,301	RSP03	Construction of Main Pool (Pool#2) at Sprain Ridge Facility
2/8/2013	G.O. Bond	161,996	P0023	BRP Service bridge over Bronx River, Yonkers
4/3/2017	G.O. Bond	160,840	BIT9A	GIS Hardware, Software, Consulting, and Data Products
	G.O. Bond	160,000	RMUS7	Muscoot Farm site work
	G.O. Bond	159,771	WD103	County water district no. 1 improvements
7/18/2016	G.O. Bond	159,361	RB124	North Street and Hammond Rd CR73 Harrison and Rye Rehabilitation
8/14/2014	G.O. Bond	155,657	RB142	Reconstruction of South Division Street - Crompound Road CR 24, Peekskill
5/11/2015	G.O. Bond	155,141	BES05	DES - Main Facility Renovation located in Valhalla
6/8/2015	G.O. Bond	153,997	T035A	Maintenance equipment upgrades II
5/21/2018	G.O. Bond	150,018	RGC17	Design, Construction & Rehab at Maple Moor Golf Course
5/2/2016	G.O. Bond	150,000	BIT7A	Computer Hardware & Software
	G.O. Bond	150,000	BIT7A	Global positioning systems - Phase II - including automated vehicle locator
6/11/2013	G.O. Bond	150,000	RKD02	Kensico Dam Plaza - new maintenance building and outside storage area
11/17/2010	G.O. Bond	149,940	BPL10	Fair and Affordable Housing in Cortlandt
4/18/2016	G.O. Bond	148,554	BPL40	Restore Waterway & Banks-Confluence of Brx Riv & Sprain Br in Bnxvile & Yonk
6/8/2015	G.O. Bond	145,000	T034A	Maintencence facility upgrades II
8/22/2011	G.O. Bond	141,934	T001T	Acquisition of equipment for rehabilitation of central bus maint. Facil. In Yonkers
7/28/2014	G.O. Bond	141,469	RMAC3	V.E. Macy Park Site Work
7/14/2014	G.O. Bond	140,858	RB122	Reconstruction of West Lake Drive, C.R. 144, Mount Pleasant
5/21/2018	G.O. Bond	140,252	RGC14	Planning and Construction of a new water imgation system at Maple Moor Golf Course
5/21/2018	G.O. Bond	138,969	RGMM1	Rehabilitation of the maintenance garage at Maple Moor Golf Course
11/14/2016	G.O. Bond	137,957	WCC76	Tech Upgrade Phase III
2/23/2015	G.O. Bond	137,736	RWW02	Wilson's Woods Pool Modernization, Mt Vernon
11/1/2016	G.O. Bond	137,344	B077B	Security Upgrades - Peekskill D.O.
4/4/2016	G.O. Bond	136,023	BIT34	Video surveillance security upgrade
9/25/2017	G.O. Bond	134,343	T001W	Acquisition of Hydride Energy Storage System for Hybrid Buses
3/23/2015	G.O. Bond	131,716	RB165	Union Avenue, CR 94, Harrison
2/9/2015	G.O. Bond	128,742	BPL10	Land acquisition 125-129 5th St. for affordable housing
2/25/2019	G.O. Bond	127,291	RMH01	Construction associated with restoration of the farmhouse & other structures at Miller House
7/17/2017	G.O. Bond	125,000	T034A	Reconstruction of the Floor in the Central Maintenenace Facility in Yonkers
3/7/2016	G.O. Bond	124,909		Dynamometer .
10/3/2011	G.O. Bond	124,546	WCC67	Health Sciences building renovations and improvements for partial reconstruction
5/27/2015	G.O. Bond	124,527	BiT30	E911 Replacement equipment phase II
2/25/2019	G.O. Bond	123,656	BDA01	Technology upgrades for the District Attoreny's Office at various locations

Date	Туре	Amount		
of	of	to be		
<u>Authorization</u>	Obligation *	<u>Issued</u>	Object or F	Purpose for which Authorized
10/17/2016	G.O. Bond	120,000	BPL50	41 Church St Bedford
3/11/2013	G.O. Bond	118,948	BCR24	Telecorrections Video
4/27/2015	G.O. Bond	118,854	SY030	Yonkers joint treament plant - roof replacement
9/10/2012	G.O. Bond	118,678	RGIP7	Recreational area improvements to Wilson Woods Park in Mount Vernon
9/26/2011	G.O. Bond	117,222	SY030	Yonkers Joint treatment plant roof repairs and replacement
10/19/2015	G.O. Bond	116,836	WD001	Eastview distribution chamber
9/24/2012	G.O. Bond	115,875		Kensico Dam Plaza recreational area improvements - electrical infrastructure
11/29/2010	G.O. Bond	114,337		Infrastructure Improvements for State Street affordable housing in Ossining
7/17/2017	G.O. Bond	112,304	T0066	Acquisition of Portable Bus Lifts
6/11/2018	G.O. Bond	109,468	BES16	Replacement supervisory vehicles for Department of Emergency Services
4/21/2014	G.O. Bond	108,477		Blind Brook Wastewater Treatment Plant - roof replacements
6/5/2017	G.O. Bond	108,217	BIT40	Update County Wide Digital Base Map
6/15/2015	G.O. Bond	107,777		Structural rehabilitation of administration building roof and tower
	G.O. Bond	107,095		Acquire capital Improvements - logging System
	G.O. Bond	106,540		Maintenance & Supervisory Vehicles III
6/11/2018	G.O. Bond	105,000		Replacement supervisory vehicles for Department of Emergency Services
5/22/2017	G.O. Bond	104,583		Cost of Recreation Area Improvement to Sprain Ridge Park - Yonkers
3/18/2014	G.O. Bond	104,493	B0086	Equipment and control systems upgrades, central heating plant, Valhalla Campus
10/17/2011	G.O. Bond	103,066		Recreational area improvements for new Tarrytown-Kensico trailway in Mount Pleasant and Greenb
	G.O. Bond	100,000		Energy Management Program for DEF Facilities
3/27/2013	G.O. Bond		RMUS3	Preperation of surveys and preliminary plans for Muscoot Farm infrastructure
	G.O. Bond	100,000		E-911 emergency communication system equipment and software
9/26/2011	G.O. Bond	100,000		Preliminary costs for Byram River study
	G.O. Bond	100,000		Preliminary costs for reconstruction along Hudson River behind North Yonkers pump station
	G.O. Bond	96,804		Replacement of Gas Mains, Valhalla campus
	G.O. Bond		RGIP8	Bridge Repair in Kingsland Point Park, Ward Pound Ridge and Maple Moor
	G.O. Bond	90,476		Replacement costs of internal pping and station forcemain at Ludlow Street Pumping Station in Saw Mill SSD
	G.O. Bond	-	BPL10	land 57 Route 6 Baldwin Place 10.54 acres
	G.O. Bond	•	RGC20	Golf Course rahabilitation for Mohansic in Yorktown, Sprain in Yonkers and Dunwoodie in Yonkers
	G.O. Bond		RB169	Bridge and Road Urgent Rehabilitation Program (2014 - 2018)
	G.O. Bond		BLR08	Uninterrupted power supply unit
	G.O. Bond		SW015	Upgrade the Alarm Notification System at Wastewater Pumping and Retention Facility No Yonkers
	G.O. Bond		SPK08	Highland Avenue pump station rehabilitation and upgrading for Peekskill sanitary sewer district
	G.O. Bond	į.	BSS13	Planning for partial reconstruction of Vaughn Glanton employment residence at Vernon Plaza
	G.O. Bond		RGC05	Mohansic golf course rehabilitation - design of bathroom facility and new cart storage building
7/14/2014	G.O. Bond	74,960	RB139	Reconstruction of Tuckahoe Road, CR 36, Yonkers

Date	Туре	Amount		
of	of	to be		
<u>Authorization</u>	<u>Obligation</u>	<u>Issued</u>		Purpose for which Authorized
11/29/2010	G.O. Bond		BPL10	Affordable Housing in Ossining / New Homes Land Acquisition
5/2/2016	G.O. Bond		. RP028	Arcades at Playland
5/6/2019	G.O. Bond		RGP09	General Infrastruction Vehicle Acquisition for Parks
2/24/2014	G.O. Bond	71,022	RB03K	Access ramp to the Northbound Saw Mill River Parkway at Ashford Avenue Bridge, Ardsley
10/9/2018	G.O. Bond	70,000	BPL26	Funding for an engineering study to develop a solution for flooding in Rye Brook, Avon Circle area
11/13/2012	G.O. Bond		BIT4A	Employee Productivity Systems 2008 - 2012 for Countywide software upgrades
1/14/2019	G.O. Bond		RB187	Rehab of roadway - Grasslands Rd to Saw Mill Parkway southbound entrance ramp
6/11/2018	G.O. Bond		T034A	Upgrade public address system at Cerrato garage in Valhalla
11/14/2016	G.O. Bond	65,967	WD104	County Water District #1 Shaft 22 & Kensico Dam Performance Maintenance
12/6/2010	G.O. Bond		RB162	Improvements to Ashford Avenue in Village of Dobbs Ferry
6/3/2019	G.O. Bond		T034A	Various improvements at CMF in Yonkers and Bus Facility at Valhalla campus
3/4/2016	G.O. Bond	62,268	BPL30	104 Pine Street, Cortlandt- Cost of acquisition
5/16/2016	G.O. Bond		T009G	Acquisition of Paratransit Vehicles and Associated Equipment For Use County Wide
10/30/2017	G.O. Bond	59,897	RD016	Design Construction of Gas Collector and Storm Water Trench Croton Point
11/9/2015	G.O. Bond		RCC13	County Center informational boards
4/16/2013	G.O. Bond		BIT7A	Global positioning systems - Phase II
5/2/2016	G.O. Bond		T0058	Fire Detection System Central Maint Yonkers
4/23/2018	G.O. Bond		80098	Mechanical equipment upgrade, White Plains Complex
1/11/2011	G.O. Bond		BPL10	New Homes land Aquisition Palmer Ave in Village of Larchmont
5/11/2015	G.O. Bond		BPS23	Vehicle acquisition and replacement
10/18/2019	G.O. Bond		WCC75	WCC Technology Upgrades (PCs, Laptops, printers, scanners and phone replacements)
2/19/2014	G.O. Bond		BPS22	Emergency Response Vehicle for Hazardous Devices Unit
6/3/2013	G.O. Bond		BPS11	Firearms training simulator and a personnel transport vehicle for Dept. Public Safety
9/25/2017	G.O. Bond		T034A	Diesel Exhaust Fuel Storage Tank and Dispenser at Central Maintenance Facility in Yonkers
9/18/2018	G.O. Bond		RGP09	Acquisition of existing heavy equipment including pickup trucks, sanitation vehicles, tractors etca
12/14/2015	G.O. Bond	44,566	BPL50	Rehabilitation cost of 437 Saw Mill River Road, Millwood
4/4/2016	G.O. Bond		WCC76	Technology upgrade on campus - 2011/12-2015/16
4/16/2018	G.O. Bond		WCC76	Technology Upgrade on Campus - WCC
11/5/2018	G.O. Bond	43,355	BCR51	Replacement of aging motor pool vehicles with excessive mileage/rust/deterioration
5/21/2018	G.O. Bond	42,694	BLR2D	Acquisition of new and replacement equipment for Dept of Labs & Research
12/12/2011	G.O. Bond		BLA01	Acquisition of Golbert Property in towns of Yorktown and New Castle under Westchester Legacy pro
10/16/2017	G.O. Bond		BDA01	Acquisition of Information Technology Equipment, Software and Systems for DA's Office
5/16/2016	G.O. Bond		BPL50	3271 Lincoln Drive Yorktown
4/22/2014	G.O. Bond	, 39,915	SW010	Asset Management Program for DEF Facilities
6/11/2018	G.O. Bond		T034A	Relacement of the computer room HVAC system at Cerrato garage in Valhalia
1/22/2013	G.O. Bond	39,086	BCR5B	Design & construct infrastructure improvmts. at Corrections

Date	Туре	Amount		
of	of	to be		
<u>Authorization</u>	<b>Obligation</b>	Issued	Object or	Purpose for which Authorized
6/11/2018	G.O. Bond	37,786	T009G	Purchase of replacement paratransit vehicles and associated equipment
4/18/2016	G.O. Bond	34,991	BPL50	Property Aquisition
12/12/2013	G.O. Bond	32,859	RGC14	Dunwoodie Golf Course water irrigation system replacement
4/27/2015	G.O. Bond	31,456	WCC79	Roof replacement various buildings for WCC (phase I & II)
4/16/2018	G.O. Bond	31,132	WCC73	Technology Infrastructure Improvements - WCC
11/27/2017	G.O. Bond	30,601	WCC75	Phase IV of Technology Upgrade Program at Westchester Community College-Off Campus
7/17/2017	G.O. Bond	29,994	T035A	Acquisition of Bus Jack Stands
12/10/2013	G.O. Bond	29,603	RPA01	Pathways and trails rehab. Including Saxon Woods, Twin Lakes Park, and Nature Study Woods
5/16/2016	G.O. Bond		BPL50	5 Liberty Way
6/20/2016	G.O. Bond		RB163	Hamey Road (CR 2) Eastchester Rehabilitation Amending Bond Act (198-2013)
6/19/2017	G.O. Bond		B035D	Acquisition of Equipment for Dept of Public Works and Transportation
8/1/2016	G.O. Bond	28,000	BPL50	3841 Valleyview Street North Castle - PMC
10/17/2016			BPL50	108 Nottingham Rd, Unit G, Bedford Acquisition and Settlement Cost
11/27/2017	G.O. Bond	-	BPR01	Acquisition of Vehicles for the Department of Probation
	G.O. Bond		BPL50	Property Aquisition
5/8/2017	G.O. Bond		RSW01	Saxon Woods Park Site Work - Playground and Safety Surface
	G.O. Bond	27,064		Purchase of computer equipment 2011-2015
	G.O. Bond	· · · · · · · · · · · · · · · · · · ·	BPL50	3758 Old Jefferson Valley Road Town of Yorktown - Settlement & Property Management Cost
	G.O. Bond		BPS11	Acquisition of new Patrol Boat for Pub. Safety
	G.O. Bond		BPL50	3271 Lincoln Drive Yorklown
	G.O. Bond	•	BPL50	142 Stone Meadow Court North Castle - PMC
10/17/2016		•	BPL50	41 Church St Bedford
	G.O. Bond		BPL50	1633 Strawberry Road Town of Yorktown - Marketing & Property Mgmt
	G.O. Bond		BPL50	Construction improvements 80 Bowman Avenue, Village of Rye Brook
11/14/2016			BCR54	Laundry Equipment - Corrections
	G.O. Bond	1	BPL50	Property Aquistion
	G.O. Bond		B042B	Roof replacement program (2012 - 2017)
	G.O. Bond		BDA01	IT Üpgrade to District Attorney's Office
	G.O. Bond	22,600		3 Maryland Avenue North Castle Poperty Mngmt Cost
	G.O. Bond	1	BPL50	23 General Health Avenue Town of North Castle - Settlement & Property Management Cost
	G.O. Bond	-	B035C	Heavy equipment replacement progam (2012 - 2016)
10/17/2016		-	BPL50	280 Bleakley, Buchanan
	G.O. Bond		BPL50	914 Wynnewood Road Village of Pelham Mano - Settlement & Property Management Cost
2/24/2014			BLR2C	Labs and Research Equipment Acquisition (2011 - 2015)
	G.O. Bond	•	BPL50	104 Pine Street, CortlandT - Property management, maintenance and utilities
4/27/2015	G.O. Bond	21,804	BLR2C	Labs and Research equipment acquisition (2011-2015)

Date	Type	Amount		
of ,	of	to be		
Authorization	<b>Obligation</b>	Issued	Object or Po	urpose for which Authorized
4/9/2018	G.O. Bond	21,696		Rehabilitation of Bronx River Parkway Northbound Ramp over BRP to Cross County Parkway West
4/18/2016	G.O. Bond			17 Broadway Unit 2c Harrison
7/31/2012	G.O. Bond	21,579	RGC18	Maple Moor Golf Course - construction of complete rehabilitation of the cart path system
4/18/2016	G.O. Bond			112 Village Rd Yorklown
12/6/2010	G.O. Bond	21,109		County District #1 Feasability Stuy
2/25/2013	G.O. Bond	21,005	BPL23	Stormwater management - restoration of wetland and river bank in Town of Greenburgh
10/17/2016	G.O. Bond			208 Centre St, Buchanan
10/17/2016	G.O. Bond	21,000		108 Nottingham Rd, Unit G, Bedford Marketing and Management Cost
4/18/2016	G.O. Bond	20,806		Property Aquisition
5/11/2015	G.O. Bond	20,382		Purchase of computer equipment (2011 - 2015)
11/9/2015	G.O. Bond	20,358		Acquisition of 580 Bedford Road, Pleasantville
5/2/2016	G.O. Bond	20,233		In Ground Bus Lifts
6/6/2016	G.O. Bond	20,000		7 Ridge Street Town of Bedford - Marketing & Property Mgmt
11/9/2015	G.O. Bond	20,000		Acquisition of 580 Bedford Road, Pleasantville
4/18/2016	G.O. Bond	19,711		Property Aquisition
3/7/2016	G.O. Bond	19,320		164 Phyllis Court, Yorktown - Property management, maintenance and utilities
7/18/2016	G.O. Bond	19,000		Acquisition at 124 Lake Kitchawan Drive Lewisboro Settlement & Property Management Cost
5/6/2013	G.O. Bond	18,950		Employee productivity systems 2013-2017 - acquisition of reusable software components
3/7/2016	G.O. Bond	18,306		27 Walden Court, Unit #M Yorktown - Property management, maintenance and utilities
2/19/2014	G.O. Bond			Armory/Public Safety Academy upgrade
4/22/2013	G.O. Bond			New maintenance facility at Lasdon Park and Aboretum
11/9/2015	G.O. Bond			Infrastructure improvements to shelter facilities - Coachman family center
9/26/2016	G.O. Bond			Replacement Vehicles for DES
9/12/2016	G.O. Bond	16,600		6 Myrtle Drive Somers
11/9/2015	G.O. Bond	16,211		Acquisition of 25 Oak Street, Montrose, Town of Cortlandt
4/21/2015	G.O. Bond			DES main facility rehabilitation
3/21/2016	G.O. Bond	15,930		Employee productivity systems 2013 - 2017
6/6/2016	G.O. Bond	15,200		194 Ketchum Avenue Village of Buchanan - Markting & Property Mgmt
10/18/2010	G.O. Bond	15,000		Conservation Easement-600 Milton Rd, Rye - Bird Homestead
9/12/2016	G.O. Bond	14,000		Property Aquisition
3/24/2014	G.O. Bond	′ °13,941		Heavy equipment replacement program (2012-2016)
1/5/2015	G.O. Bond	13,825		General Infrastructure Vehicle Replacment II
5/16/2016	G.O. Bond	13,815		3271 Lincoln Drive Yorktown
4/4/2016	G.O. Bond	13,252		Purchase of computer equipment (2016 - 2020)
6/6/2016	G.O. Bond	13,000		22 Pierce Street Town of Cortlandt - Property Mgmt Cost
5/16/2016	G.O. Bond	12,500	BPL50	Property Aquisition

Date	Туре	Amount	ř	
of	of	to be		
<u>Authorization</u>	<b>Obligation</b>	<u>Issued</u>	Object or F	Purpose for which Authorized
5/6/2013	G.O. Bond	12,488	BIT3B	Desktop / laptop systems 2012-2016
1/14/2019	G.O. Bond	12,290	RB03H	Rehab of Bridge- Midland Avenue over Bronx River Parkway, Yonkers
6/6/2016	G.O. Bond	12,261	BPL50	3 Fowler Avenue Town of Cortlandt - Construction Rehab
10/27/2014	G.O. Bond	12,137	RB167	Halstead Avenue, CR80A Harrison
8/6/2012	G.O. Bond	12,019	RB03R	Construction and construction management to surrounding structures at Ashford Avenue Bridge
9/26/2016	G.O. Bond		BCR51	Fleet Vehicle Replacement
7/17/2017	G.O. Bond		BCR51	Cost of Replacement of Motor Pool Vehicles for Corrections Department
4/18/2016	G.O. Bond		BPL30	9 Watson St-Cortlandt
7/17 <b>/</b> 2017	G.O. Bond		T009G	Acquisition of Paratansit Vehicles and Associated Equipment
11/9/2015	G.O. Bond		RGP09	General infrastructure vehicle relpacement II
5/28/2013	G.O. Bond		SSM74	Pump station rehabilitation - Saw Mill SSD
3/28/2011	G.O. Bond		RGI03	Glen Island bridge rehab & construction management for Bridge repair
5/8/2017	G.O. Bond		BES16	Vehicle Replacement Dpt Emergency Services
8/1/2016	G.O. Bond		BPL50	3841 Valleyview Street North Castle - Settlement Construction
6/20/2016	G.O. Bond		BPL30	200 Reader's Digest Road Chappaqua Affirmatively Furthering Affordable Housing Amend
5/16/2016	G.O. Bond		BPL50	Property Aquisition
11/9/2015	G.O. Bond		BPL30	Acquisition of 80 Bowman Avenue, Village of Rye Brook
11/24/2014	G.O. Bond		BPL50	Acquisition and improvements to 54 Hunts Place, New Castle
4/28/2014	G.O. Bond		BIT32	Radio system replacement - Phase I & II of County Wireless system
2/24/2014	G.O. Bond		BIT17	Netwok Infrastructure Upgrade - acquisition and installation of network equipment
11/9/2015	G.O. Bond	•	BPL50	Acquisition of 11 Westview Avenue, North Salem
7/18/2016	G.O. Bond		T0045	Installation of a Bus Wash System at Cerrato Maintenance Facility
5/5/2014	G.O. Bond		BIT4B	Employee Productivity Systems - 2013 - 2017
	G.O. Bond		BPS25	Cost of Installation of New Building Management System for Public Safety
	G.O. Bond		WCC68	Admin Bldg Renovation for WCC
	G.O. Bond		BIT17	Network infrastructure upgrade - including network equipment , management and security software
	G.O. Bond		BIT9A	Geographic information systems (2015 - 2019)
	G.O. Bond		BIT35	Network infrastucture upgrade (2015 - 2019)
= : :	G.O. Bond		BIT34	Video surveillance security upgrade
	G.O. Bond		RB03S	Fulton Avenue Bridge Span Drives, power and control system upgrades
	G.O. Bond		BIT39	Telephone & Associated Equipment - Acquisition
	G.O. Bond	3	BPL50	Acquisition at 124 Lake Kitchawan Drive Lewisboro
	G.O. Bond		RB128	Pleasantville Road, C.R. 40I, 40II and 106, Briarcliff Manor, Mount Pleasant and Pleasantville
	G.O. Bond		BIT42	DOIT purchase & Installation of new and replacement equipment for print/mailing system
	G.O. Bond		BPL10	Acquisition of 7 rental apartments at 37 Wildwid Road Hamlet Katonah
4/5/2012	G.O. Bond	7,110	RGC18	Design - Rehabilitation of cart paths at Maple Moor golf course


Date	Туре	Amount		
of	of	to be		
<u>Authorization</u>	<u>Obligation</u>	<u>Issued</u>	Object or I	Purpose for which Authorized
11/3/2014	G.O. Bond		B077D	Infrastructure rehabilitation Valhalia campus (2014 - 2018)
3/12/2012	G.O. Bond		BPL50	Infrastructure only 445 North State Rd Village of Briarcliff Manor
8/21/2012	G.O. Bond		SM075	East Basin, West Basin and Edgewater Point pump for Mamaroneck Sanitary Sewer District
5/7/2013	G.O. Bond		BIT15	E-911 emergency communication system equipment and software
2/22/2016	G.O. Bond		BLR2D	Labs and Resaearch equipment acquisition (2016 - 2020)
9/4/2018	G.O. Bond		BIT35	DOIT fund network equipment & wiring, implementation services, network mgmt & security software
10/15/2012			BIT3B	Cost of desktop and laptop computers in District Attorney's Office
5/14/2018	G.O. Bond		B0118	Replacement of aging motor pool vehicles with excessive mileage/rust/deterioration
3/21/2013	G.O. Bond	5,706	BCR5B	Video conference .
11/25/2013	G.O. Bond		RB117	Design and construction of Mill Road, CR, 82, Eastchester and New Rochelle
10/19/2015	G.O. Bond		BPL1A	147, 165 and 175 Railroad Avenue, Bedford Hills infrastructure improvements
3/7/2016	G.O. Bond		BPL30	27 Walden Court, Unit #M Yorktown - Cost of acquisition
9/26/2016	G.O. Bond		B077C	Upgrade door hardware at MV DO
11/9/2015	G.O. Bond		BPL50	Acquisition of 25 Oak Street, Montrose, Town of Cortlandt
5/16/2016	G.O. Bond		BPL50	Property Aquisition
8/4/2014	G.O. Bond		RB111	Reconstruction of North Division Street, CR 63II, Peekskill
4/16/2012	G.O. Bond	•	BIT17	Computer network replacements, implementation services, and network management / security soft
11/9/2015	G.O. Bond		BPL50	Acquisition of 580 Bedford Road, Pleasantville
4/7/2014	G.O. Bond		B0085	Rehabilitation of MOB Elevator Infrastructure
	G.O. Bond		B035C	Heavy equipment replacement program (2012-2016)
	G.O. Bond		BPL50	142 Stone Meadow Court North Castle - Acquisition
	G.O. Bond		BPS21	Acquisition of replacement patrol vehicles as well as in-car computer/video systems
12/12/2013	*		RLEN1	Lenoir Preserve, Yonkers infrastructure and site work improvements
	G.O. Bond		WCC75	Technology upgrade off campus - 2011/12-2015/16
9/18/2012	G.O. Bond		BPL50	Property Aquisition
3/12/2018	G.O. Bond		BPS22	Acquisition Tactical Rook Ballistic Barrier Shield Pub Safety
4/16/2012	G.O. Bond		BIT6B	Installation of countywide computer equipment
6/1/2015	G.O. Bond		T0059	Replace three sets of Steril-Koni portable lifts
6/6/2016	G.O. Bond		BPL50	3758 Old Jefferson Valley Road Town of Yorktown - Acquisition
6/2/2014	G.O. Bond		BIT3B	Desktop Systems 2012 - 2016
11/14/2016	G.O. Bond		BPL50	214 Hillside Place Eastchester
11/1/2016	G.O. Bond		BPL50	10 West Main Hastings
11/13/2012			RGIP5	General Infrastructure - Roof replacement/construction at various locations
11/29/2012			RLAS1.	Lasdon infrastructure and site work - Lasdon Park and arboretum in Town of Somers
	G.O. Bond		BCR49	Repair and reconstruction of roads and fencing at County Corrections facility, Valhalla campus
5/5/2014	G.O. Bond	2,914	B015C	Interior infrastructure repairs, White Plains Complex

Date	Туре	Amount	•	
of	of	to be		
<u>Authorization</u>	<u>Obligation</u>	<u>Issued</u>		Purpose for which Authorized
6/8/2015	G.O. Bond		T0049	Replacement of body shop / paint booth air control systems
6/13/2016	G.O. Bond		BPL50	256 Westchester Avenue Town of Pound Ridge - Acquisition
6/1/2015	G.O. Bond		B0107	Fleet vehicle replacement - acquisition
6/6/2016	G.O. Bond		BPL50	23 General Health Avenue Town of North Castle - Acquisition
6/6/2016	G.O. Bond	1	BPL50	7 Ridge Street Town of Bedford - Acquisition
10/17/2016	G.O. Bond	3	BPL50	2906 Old Yorktown Rd, Yorktown
11/10/2014			B0107	Fleet vehicle replacement
2/25/2019	G.O. Bond		B035D	Equipment Replacement Program under Department of Public Works and Transportation
10/21/2014	G.O. Bond		T0054	On board passenger counters for Bee-Line buses
9/12/2016	G.O. Bond		BPL50	70 West St Unit A8 Harrison
9/10/2012	G.O. Bond		B035B	Heavy Equipment Replacement Program (2006 - 2010) - replacement of two dump trucks
7/18/2016	G.O. Bond		B035C	Heavy Equipment Replacement - Acquisition
	G.O. Bond		BCR51	Fleet Vehicle Replacement
	G.O. Bond		RGP09	Acquisition of vehicles & equipment for Parks Dept
	G.O. Bond		BPL50	914 Wynnewood Road Village of Pelham Mano - Acquisition
3/11/2014	G.O. Bond		BDA01	Information Technology installation and improvements for DA Office facilities
	G.O. Bond		T0057	Install new centralized Vacuum System
	G.O. Bond		BPL50	30 Grove Rd N W.P.
4/18/2016	G.O. Bond		BPL50	Acquisition and financing of 72 Croton Ave Cortlandt
10/19/2015	G.O. Bond		BCC05	Licensing division IT upgrades
	G.O. Bond		BDA01	Information Technology upgrades at District Attorney's Office
10/17/2016			BPL50	280 Bleakley, Buchanan
	G.O. Bond	· -	BPL50	17 Broadway Unit 2c Harrison
	G.O. Bond		BPL50	FAH 491 Franklin Street, Village of Rye Brook
	G.O. Bond		BPL50	Land acquisition at 240 Halstead Ave, Town/Village of Harrison
	G.O. Bond		BPL50	20 oregon Ave, Bronxville
	G.O. Bond		BPL50	Acquisition and financing of 208 Harrison Road, Bedford Hills, in Town of Bedford
	G.O. Bond		BPL50	106 Lake Kitchawan Dr, Lewisboro
	G.O. Bond		BPL50	Acquisition and financing of 60 Oregon Avenue, Town of Eastchester
	G.O. Bond		BPL50	Property Aquisition
	G.O. Bond		BPL50	Improvements for a Project Located at 57 Route 6 Baldwin Place
	G.O. Bond		BPL50	734 Warren Avenue Town of Mount Pleasant - Acquisition
	G.O. Bond		BPL50	1633 Strawberry Road Town of Yorktown - Acquisition
	G.O. Bond		BPL50	20 Tigh Rd Somers
	G.O. Bond		BPL50	Unit A-17 70 West Street Harrison
4/18/2016	G.O. Bond	1,000	BPL50	Acquisition of 176 Henry Street, Village of Buchanan

Date	Туре	Amount		
of	of	to be		
<u>Authorization</u>	<u>Obligation</u>	<u>Issued</u>		Purpose for which Authorized
	G.O. Bond		BPL50	Acquisition of 106 Nottingham Road, Unit #B, Bedford Hills
	G.O. Bond		BPL50	Acquisition and settlement cost of 437 Saw Mill River Road, Millwood
	G.O. Bond		BPL50	Acquisition of 11 Westview Avenue, North Salem
**	G.O. Bond		BPL50	Acquisition and financing of 100 Cedar Street in Village of Dobbs Ferry
-,-,	G.O. Bond		BPL50	Land acquisition and financing at 300 King St Town of New Castle
	G.O. Bond		WCC78	Safety and security improvements - Campus Wide Phase III - WCC
	G.O. Bond		SY043	Reconstruction and Rehabilitation
	G.O. Bond	•	BPL50	3 Maryland Avenue North Castle Acquisition
9/10/2012	G.O. Bond		B035C	Skid-Steer and Plow Truck
5/12/2014	G.O. Bond		BES13	Fire training site improvements phase II
10/9/2018	G.O. Bond		BIT46	Purchase of software, hardware, network, and other services needed to upgrade POS system at Pla
4/23/2018	G.O. Bond		B035D	Acquisition of equipment associated with maintenance of roads
5/23/2011	G.O. Bond		B014C	White Plains Complex Bldg exterior rehab and repairs 2011-2015
2/9/2015	G.O. Bond		RCC11	County Center Interior rehabilitation - City of White Plains
4/10/2012	G.O. Bond		BIT3A	Desktop Systems 2007 - 2011
9/12/2016	G.O. Bond		BPL50	Property Aquisition
6/2/2014	G.O. Bond		WCC76	Technology upgrade on Campus (Phase 1) WCC
9/18/2018	G.O. Bond		RB143	Design & construction for rehab of roadway from Grandview Ave to Greeley Ave
6/5/2017	G.O. Bond		BES17	Cost of Acquisition of a Rescue Pumper Vehicle for Emergency Services
4/18/2016	G.O. Bond		BPL50	34 Lockwood Rd, Cortlandt
4/27/2015	G.O. Bond		RB2UU	Fulton Avenue Bridge over Hutchinson River, Mount Vernon and Pelham Manor
4/3/2017	G.O. Bond	458	BIT35	Purchase & Installation of Network Equipment
4/24/2017	G.O. Bond		BIT4B	Employee Productivity Systems 2013-2017
3/7/2016	G.O. Bond	425	BIT3B	Desktop Systems - 2012 - 2016
10/15/2012	G.O. Bond		BPL50	Cost of acquisition for land improvements at 525 Ellendale Avenue in Village of Rye Brook
1/23/2017	G.O. Bond	377	B0107	Replacement Vehicles for Motor Pool
5/5/2014	G.O. Bond	375	BPS23	ACCESSORIES INCL B IN CAR COMPUTER/VIDEO SYSTEMS
4/9/2018	G.O. Bond	368	T001S	Acquisition of various articulated buses for the Non-Central Ave routes
4/18/2016	G.O. Bond		BPL50	106 Lake Kitchawan Dr. Lewisboro
5/16/2016	G.O. Bond		BPL50	Property Aguisition
9/19/2011	G.O. Bond	270	WCC78	Phase 2 costs of security improvements at WCC
3/10/2014	G.O. Bond		BIT34	Video surveillance equipment for various county facilities
10/3/2011	G.O. Bond		WCC63	Improvements at WCC including parking walkways and kiosks
5/5/2014	G.O. Bond		BPS23	Vehicle Acquisition and replacement for Dept of Public Safety
5/14/2018	G.O. Bond		B0107	Replacement of aging motor pool vehicles with excessive mileage/rust/deterioration
7/15/2019	G.O. Bond	197	RP006	Rehab historical sites

Date	Type	Amount		*	
of	of	to be			
<u>Authorization</u>	<u>Obligation</u>	<u>Issued</u>	. 9	Object or f	Purpose for which Authorized
9/14/2014	G.O. Bond	19	96 F	RCC10	County Center Site Work - Construction
3/3/2014	G.O. Bond	- 10	34 E	BIT6B	Purchase of Computer Equipment - 2011-2015
5/6/2013	G.O. Bond	14	48 E	BES12	County public access - automated external defibrillation (AED) equipment
1/23/2013	G.O. Bond	14	43 E	BIT6B	Purchase of computer equipment - 2011-2015
10/20/2014	G.O, Band	1;	30 E	BES10	Smoke House repairs for DES in Grasslands
3/20/2012	G.O. Bond	1:	28 F	RB108	Improvements to CR #87, North Broadway, White Plains
8/22/2011	G.O. Bond	1:	25	T0034	Lift System improvements to central bus - maintenance facilities infrastructure
6/2/2014	G.O. Bond	;	35 Y	WCC75	Technology upgråde Off Campus 2011/12-2015/16 - WCC
6/20/2016	G.O. Bond	{	91 F	RB03J	Halstead Avenue Bridge Mamroneck Reconstruction Amending Bond Act (214-2013)
4/4/2016	G.O. Bond	•	74 E	BIT35	Nelwork infrastructure upgrade (2015 - 2019)
5/16/2016	G.O. Bond		72 E	BPL50	5 Liberty Way-Somers
10/22/2012	G.O. Bond	:	5 <b>7</b> F	RD016	Study and design for existing gas extration wells at Croton Point Park
5/11/2015	G.O. Bond	,	40 E	BIT9A	Geographic information systems (2015 - 2019)
9/26/2016	G.O. Bond		28 F	RGSL1	Replace Irrigation - Sprain Lake Golf
6/7/2011	G.O. Bond	****	27 F	RMH01	Capital Projects for Miller Farmhouse
7/17/2017	G.O. Bond	See a v agent	17 E	BPS24	Acquisition of Body Cameras for County Police
8/31/2015	G.O. Bond	***	16 1	T009G	ParaTransit vehicles
5/11/2015	G.O. Bond	***************************************	4 E	BES05	DES main facility rehabilitation - partial reconstruction
6/27/2011	G.O. Bond	Antonia Antonia	4 E	BIT26	Improvements of existing County wide digital base map
9/26/2016	G.O. Bond	8 4 5 - 0 0 0 0 0 0 0 0 0 0 0 0 0 0 0 0 0 0	1 E	BPS23	Vehicle Aquisition & Replacement
9/26/2016	G.O. Bond	Table And a sec	1 F	RGP09	General Infrastructure Vehicle Replacement II
11/9/2015	G.O. Bond	a a a company of the	1 E	BPL50	Construction improvements of 200 Reader's Digest Road, Chappaqua

## Exhibit "J"





## 2020 City and Town Tax Rates

#### 7/8/2020

Municipality	SWIS Code	Parcels	Unincorporated Taxable Assessed Value	Unincorporated Tax Rate Per \$1,000	General Taxable Assessed Value	General Tax Rate per \$1,000
City of Mount Vernon	550800	11,189	·		\$148,153,163	410.799620
City of New Rochelle	551000	15,762			\$264,405,752	235.432000
City of Peekskill*	551200	6,418			\$63,069,658	273.665670
* There is also a Library Tax		6,418			\$67,033,536	17.573290
City of Rye	551400	4,947			\$140,700,295	180.060000
City of White Plains	551700	14,075		,	\$283,769,745	224.520000
City of Yonkers	551800	34,619			\$456,610,034	300.860000
Town of Bedford	552000	6,296			\$591,460,491	39.467600
Town of Cortlandt**	552200	15,364	\$81,703,141	183.83000	\$109,364,779	31.200000
** There is also a town library tax, which applies to the entire town except Village of Croton-on-Hudson		12,065	`		\$88,633,512	7.170000
Town of Eastchester	552400	9,329	\$54,416,150	306.29990	\$101,100,414	36.885100
Town of Greenburgh	552600	29,104	\$10,442,661,606	6.12112	\$20,593,448,296	0.452432
Town of Harrison	552800	7,030			\$128,671,768	370.782747
Town of Lewisboro	553000	5,870			\$294,084,865	23.940000
Town of Mamaroneck	553200	8,981	\$4,294,625,309	2.30231	\$9,749,092,921	0.493872
Town of Mount Kisco	555600	2, <b>7</b> 97	See Village Tax Rate Table	See Village Tax Rate Table	See Village Tax Rate Table	See Village Tax Rate Table
Town of Mount Pleasant	553400	14,291	\$105,528,963	79.208125	\$143,637,384	8.796471
Town of New Castle	553600	6,732			\$1,065,217,953	15.708382
Town of North Castle	553800	4,815			\$120,980,532	171.840284
Town of North Salem	554000	2,461			\$1,392,891,115	4.615451
Town of Ossining	554200.	10,176	\$963,603,662	5.442916	\$5,000,985,062	0.759922

Town of Pelham – Homestead	554400	3,254			\$2,972,608,121	0.453680
Town of Pelham – Non- Homestead	554400	450			\$464,063,307	0.611000
Town of Pound Ridge	554600	2,488	:		\$376,543,750	14.739500
Town of Rye – Homestead	554800	9,535			\$5,620,203,088	0.092613
Town of Rye – Non- Homestead	554800	1,781			\$1,734,613,493	0.140742
Town of Scarsdale	555000	5,949	See Village Tax Rate Table	See Village Tax Rate Table	See Village Tax Rate Table	See Village Tax Rates
Town of Somers	555200	9,323			\$498,912,953	15.139732
Town of Yorktown	555400	14,403			\$129,403,013	168.347881

Please note that the general town tax rate is charged throughout a town including villages, if any. The unincorporated tax rate is charged in town areas outside of villages in towns that have villages. Therefore, if you live in the unincorporated area of a town that has villages you must add the two rates together to compute your total tax rate. In Green burgh the general town rate is charged only in the villages and the unincorporated rate is charged only outside the villages.



# 2020 Municipal County Tax Rates for the County General Levy

6/9/2020

Municipality	SWIS Code	Parcels	Taxable Assessed Value	Tax Rate Per \$1,000
City of Mount Vernon	550800	11,189	\$147,436,643	121.011096
City of New Rochelle	551000	16,085	\$264,529,775	125.986000
City of Peekskill	551200	6,418	\$63,101,258	96.796500
City of Rye	551400	4,947	\$140,622,000	198.249207
City of White Plains	551700	14,066	\$283,769,745	122.080000
City of Yonkers	551800	36,542	\$462,713,772	136.760000
Town of Bedford	552000	6,296	\$591,129,291	27.818698
Town of Cortlandt	552200	15,364	\$109,397,076	200.190000
Town of Eastchester	552400	9,329	\$101,100,414	278.700300
Town of Green burgh	552600	29,104	\$20,637,704,296	3.095230
Town of Harrison	552800	7,030	\$126,907,207	215.448859
Town of Lewisboro	553000	5,870	\$294,084,865	32.157616
Town of Mamaroneck	553200	8,981	\$9,748,244,585	3.093281
Town of Mount Kisco	555600	2,797	\$291,695,578	19.668388
Town of Mount Pleasant	553400	14,291	\$143,297,178	220.468468
Town of New Castle	553600	6,732	\$1,065,080,953	16.214100
Town of North Castle	553800	4,815	\$120,858,834	134.191722
Town of North Salem	554000	2,461	\$1,392,500,525	3.082666
Town of Ossining	554200	10,176	\$4,975,664,841	3.087031
Town of Pelham	554400	3,704	\$3,407,480,398	2.923780
Town of Pound Ridge	554600	2,488	\$376,543,750	16.732800
Town of Rye	554800	11,316	\$7,311,347,727	3.174954
Town of Scarsdale	555000	5,949	\$8,910,902,479	3.332113
Town of Somers	555200	9,323	\$498,694,818	25.712603
Town of Yorktown	555400	14,403	\$129,602,228	137.998854

# 2020/2021 Village Tax Rates

Town	Village	S W I S Code	Total Parcels	Taxable Assessed Value	Tax Rate per \$1,000
Town of Cortlandt	Village of Buchanan	552201	836	\$7,145,444	449.50
	Village of Croton-on-Hudson	552203	3,311	\$45,062,239	264.731
Town of Eastchester	Village of Bronxville	552401	1,728	\$3,124,976,279	3.3907
	Village of Tuckahoe	552403	1,996	\$14,344,503	580.262600
Town of Green burgh	Village of Ardsley	552601	1,684	\$1,124,335,968	9.941855
	Village of Dobbs Ferry	552603	2,894	\$2,084,100,419	6.915010
	Village of Elmsford	552605	1,460	\$956,647,805	10.832000
	Village of Hastings on Hudson	552607	2,688	\$1,921,047,085	6.034394
	Village of Irvington	552609	1,992	\$1,932,772,659	7.814700
	Village of Tarrytown	552611	3,421	\$2,153,947,713	8.295400
Town/Village of Harrison	Village of Harrison	552800	7,035	\$128,671,768	370.78275
Town of Mamaroneck	Village of Larchmont	553201	1,851	\$2,835,706,221	5.280000
(Village of Mamaroneck is	Village of Mamaroneck - Library	553203	5,289	\$4,281,920,577	0.665300
also partially in Town of Rye)	Village of Mamaroneck - Village	553203	5,289	\$4,281,920,577	6.119520
Town/Village of Mount Kisco	Village of Mount Kisco	555601	2,797	\$291,702,898	105.0675
Town of Mount Pleasant	Village of Briarcliff Manor	553405	264	\$2,557,081	393.080800
•	Village of Pleasantville	553403	2,605	\$120,468,208	96.7924
	Village of Sleepy Hollow (Homestead)	553401	1,542	\$209,468,424	35.632600
	Village of Sleepy Hollow (Non- Homestead)	553401	416	\$57,371,012	88.496600
Town of Ossining	Village of Briarcliff Manor	554201	2,531	\$1,928,481,955	5.503100

Town of Ossining Continued)	Village of Ossining	554203	5,469	\$2,109,379,276	10.849200
Town of Pelham	Village of Pelham (Homestead)	554403	1,689	\$1,356,301,962	7.1126
	Village of Pelham (Non- Homestead)	554403	225	\$197,920,006	9.8831
	Village of Pelham Manor (Homestead)	554405	1,565	\$1,623,751,325	6.5532
· ·	Village of Pelham Manor (Non- Homestead)	554405	225	\$266,398,725	9.4659
Town of Rye	Village of Mamaroneck	See Under "Town of Mamaroneck"			
	Village of Port Chester (Homestead)	554801	4,306	\$1,844,742,217	8.431205
	Village of Port Chester (Non- Homestead)	554801	1,149	\$1,121,720,632	11.31964
	Village of Rye Brook (Homestead)	554805	3,217	\$2,475,749,184	5.361105
·	Village of Rye Brook (Non- Homestead)	554805	238	\$472,788,999	8.530673
Town/Village of Scarsdale	Village of Scarsdale	555000	5,949	\$8,877,795,415	4.709486

## 2020 Special District Tax Rates (Cities and Towns)

Municipality	District Code	Special District name	Parcels	Taxable Assessed Value (\$) or Units	Tax Rate Per \$1,000 or charge per Unit
City of Mount Vernon	CS001	Hutchinson Valley County Sewer District	8,541	149,242,961	Unable to Obtain
	CS002	Bronx River County Sewer District	2,632	41,060,165	Unable to Obtain
	RF001	County Refuse Disposal District #1	11,173	155,690,866	9.920000
City of New Rochelle	CR001	County Refuse District	16,069	285,212,028	10.572000
	CS000	New Rochelle Sewer District	11,819	252,471,725	51.214000
	CS001	Mamaroneck Sewer District	1,789	32,849,305	23.729000
	CS002	Hutchinson Valley Sewer District	2,462	38,199,941	17.012000
	BID01	Business Improvement District	554	13,678,275	19.023000
City of Peekskill	SD001	Peekskill County Sewer District	6,363	122,524,371	21.447330
	CW001	County Refuse Disposal District #1	6,249	70,231,367	8.107960
	PP002	parking District 2 (BID)	158	388,077	25.719660
City of Rye	TXREF	County Refuse Disposal District #1	4,941	141,975,369	16.590533
	TXBBS	Blind Brook County Sewer District	4,331	141,438,611	34.870280
	TXMVS	Mamaroneck Valley County Sewer District	610	19,635,808	37.163940
City of White Plains	GA174	County Refuse Disposal District #1	14,073	290,764,400	9.590000
	SB171	Bronx Valley County Sewer District	8,235	225,766,960	16.510000
	SM172	Mamaroneck Valley County Sewer District	5,866	171,604,697	21.600000
City of Yonkers	CW001	County Refuse Disposal District #1	35,912	543,367,636	11.330000
	CS001	Bronx Valley Sewer District #1	19,521	371,040,383	19.510000
	CS002	South Yonkers County Sewer District #2	3,614	87,644,179	13.190000
	C\$003	Central Yonkers Sewer District #3	3,598	70,855,389	13.590000
	CS004	North Yonkers County Sewer District #4	4,074	66,789,591	23.250000
	CS005	Saw Mill Valley County Sewer District #5	5,158	85,007,913	21.800000
Town of Bedford	AM001	Paramedic District No. 1	6,258	596,344,597	0.572395
	FD030	Bedford Village Fire District	2,065	231,690,592	4.377825
•	PD011	Bedford Village Park District	2,068	232,047,945	3.458409
	LT010	Bedford Village Lighting Dist.	502	42,365,627	0.361557

Town of Bedford (Continued)	· FD031	Bedford Hills Fire District	1,968	176,762,543	12.762008
	PD012	Bedford Hills Park District	2,035	191,644,112	4.227716
	LT011	Bedford Hills Light	941	49,029,662	0.732068
	FD032	Katonah Fire District	-2,225	172,777,160	7.710369
	PD013	Katonah Park District	2,225	172,785,000	4.375534
	LT012	Katonah Light District	937	52,443,850	0.562335
	WD039	Cedar Downs Water District	91	3,432,104	5.472736
	WD040	Consolidated Water District	2,463	131,372,980	9.262702
	WD042	Farms Water District (Cap)	106	6,424,374	0.000000
	WD041	Farms Water District (O&M)	102	5,573,360	0.000000
	WD043	Old Post Road Water District	83	6,048,422	5.129437
	FD033	Fire Protection District No. 1	90	15,252,355	7.385911
Town of Cortlandt	\$D472	Ossining Sanitary Sewer	2,676	18,732,494	47.710000
	SD473	Peekskill Sanitary Sewer	1,555	14,830,571	44.400000
	CW495	County Refuse Disposal #1	14,824	113,861,451	16.560000
	FD411	Montrose Fire District	1,880	16,336,816	49.270000
	FD412	Verplank Fire District	860	4,306,682	50.310000
	FD413	Mohegan Fire District	6,652	48,112,535	94.720000
	WD430	Montrose Water District	865	5,681,844	26.930000
	PK481	Cortlandt Cont. Village Park	252	1,336,290	42.680000
	FD415	Furnace Dock Road Fire Protection	164	1,353,573	40.970000
	FD416	Mt. Airy Quaker Br. Rd. Fire Protection	.655	6,632,679	62.360000
	FD418	Continental Village Fire Protection	605	3,142,997	54.540000
	WD457	Cortlandt Consolidated Water District	9,148	65,583,111	15.500000
	LT460	Montrose Lighting District	865	5,715,029	14.010000
	LT 461	Verplank Lighting District	853	3,786,157	7.930000
	LT462	North Cortlandt Lighting District	20	895,599	0.000000
	SD47 <sub>0</sub>	Fawn Ridge Sewer District	264	3,865,569	2.590000
	SD478	Skytop Sewer District	98	284,614	7.030000
	SD477	Conklin Park Sewer District	38	167,166	5.990000
	SD498	Lafayette Sewer District	145	1,166,997	7.290000
	SD496	Country Woods Sewer District	56	421,212	3.570000

own of Cortlandt	SD493	Waterbury Manor Sewer District	178	1,081,639	1.850000
own of Eastchester	SD492	Hollowbrook Sewer District	51	205 020	14.570000
	SD480	Conklin Park East Sewer District	<u> </u>	· · · · · · · · · · · · · · · · · · ·	6.500000
ŀ		Red Oaks Sewer District	-	<u> </u>	26.540000
				· · · · · · · · · · · · · · · · · · ·	17.020000
			<u> </u>	<del> </del>	6.400000
	PK490			<del></del>	11.380000
	DD485			· · · · · · · · · · · · · · · · · · ·	19.940000
	DD486	Westchester Mall Drain.	<del></del>		5.670000
	DD497	Lafayette Drainage	<u> </u>	·	1.300000
·	DD491	Hollowbrook Drainage	4	<del></del>	22.800000
	DD509	Sunset Ridge Drainage	6	·	9.200000
İ	AD 499	Cortlandt Ambulance	2,851		12.610000
İ	AD501	Cortlandt A.L.S. #2		· · · · · · · · · · · · · · · · · · ·	12.570000
	AD502	Cortlandt A.L.S. #3	6,646	47,801,736	8.370000
own of Eastchester	BV024	Bronx Valley Sanitary Sewer District	6,535	88,833,266	40.161200
	HV024	Hutchinson Valley Sanitary Sewer District		<u> </u>	37.466900
	CW024	County Refuse District #1	9,329	102,879,379	23.291600
•	TS024	Town Sewer District (Town Outside)	5,554	55,383,052	7.262800
	FD024	Eastchester Fire District (Town Wide)	9,324	51       205,939         100       462,070         83       942,087         64       587,774         47       469,205         261       1,516,302         38       501,686         11       1,764,642         144       1,156,305         43       131,622         6       54,350         2,851       24,193,766         1,451       6,925,100         6,646       47,801,736         6,535       88,833,266         2,919       32,973,748         9,329       102,879,379         5,554       55,383,052         9,324       102,515,854         66       3,757,550         18       13,831,614         479       233,587,210         524       245,476,220         648       407,383,869         1,168       1,255,757,025         719       465,567,905         339       344,567,651         4,305       2,833,203,738         2,585       2,655,549,709         3,721       2,208,432,639	172.612400
	GR024	Garth Road Parking District	66		50.002600
SD501   Red Oaks Sewer District   SD482   Emery Ridge Sewer District   64	13,831,614	1.843603			
	FD006	Donald Park Fire Protection District	479	233,587,210	2.482647
	FD002	East Irvington Fire Protection District	524	245,476,220	0.481920
	FD004	Glenville Fire Protection District	648	407,383,869	0.900625
	FD003	North Elmsford Fire Protection District	1,168	1,255,757,025	0.692859
ĺ	FD007	South Ardsley Fire Protection District	719	465,567,905	1.065580
ĺ	FD005	West Elmsford Fire Protection District	339	344,567,651	0.769950
	FD701	Fairview Fire District	4,305	2,833,203,738	4.869795
	FD009	Greenville Fire District	2,585	2,655,549,709	3.687584
		Hartsdale Fire District	3,721	2,208,432,639	5.558349
	WR001	Refuse Disposal District #1	28,223	21,101,582,200	0.258550

own of Green hurah	BV001	Bronx Valley County Sewer District	11.051	0.752.607.736	0.446447
Town of Green burgh Continued)	BVQQ1	Bronx valley County Sewer District	11,051	8,753,687,736	0.446447
	NY001	North Yonkers County Sewer District	6,003	5,885,645,481	0.530641
	SM001	Saw Mill Valley County Sewer District	12,679	9,376,381,067	0.497381
	CM001	Consolidated Sewer Maintenance	12,846	9,034,539,200	0.231070
	PD001	Greenridge Park District	124	122,031,105	0.003483
	PD002	Consolidated Cotwold Park District	180	230,107,900	0.040416
	SD069	F.A. #4 Sprn. Valley Rd-High Pt.	86	82.40 units	124.745146
	SD070	F.A. #7 South Ardsley	67	66.10 units	49.773071
	SD031	F.A. #9 Orchard Hill	95	95 units	62.263158
	SD071	F.A. #11 Ardsley Rd/Sprn Rd	52	50.20 units	31.414343
	SD029	F.A. # 17 Blueberry Hill Road	8	8.00 units	80.875000
	SD823	F.A. # 18 Hartsdale Lawns-Milt	8	8.00 units	39.625000
	SD091	Sheldon Brook Drainage Dist.	1,326	417.47 units	8.285625
own of Harrison	CS282	Mamaroneck Valley County Sewer District	6,000	111,665,845	40.183791
	CS281	Blind Brook County Sewer District	880	32,765,782	38.267117
	CS283	Upper Bronx Valley County Sewer District	49	429,142	28.787674
	DD281 -	County Refuse Disposal Dist. No. 1	7,012	129,532,344	18.021939
	SF281	Water #1 F.P.	1,932	25,191,788	37.038498
	SF282	Water #2 F.P.	3,837	62,988,161	81.507412
	SF283	Water #3 F.P.	142	3,649,480	8.843178
	SF285	Water #5 F.P.	108	1,010,268	38.180958
	SF284	Fire Dist. #4	885	39,887,977	47.693118
	SP027	Meadow Lane Drainage	9	361,470	88.015603

Town of Harrison (Continued)	SP030	Pilgrim Road Drainage	22	677,590	57.105329
vn of Lewisboro	SP031	Lincoln Lane Drainage	10	651,950	47.385536
		Pleasant Ridge Road Sewer #5	3	Special Assessment	107.666667
		Old Well Rd Sewer	17	Special Assessment	1,359.882352
	<u> </u>	Century Trail Sewer	2	Special Assessment	3,847.500000
		Woods End Sewer	6	Special Assessment	4,387.000000
own of Lewisboro	Α,	Goldens Bridge Fire District	1,358	74,448,403	13.710000
	С	South Salem Fire District	2,671	154,018,058	4.830000
	D	Vista Fire District	1,828	70,441,641	14.160000
	В	Wild Oaks Fire Zone	329	7,614,200	0.590000
	В	Wild Oaks Lighting	329	7,667,796	1.880000
	В	Wild Oaks Sewer District	329	7,921,996	17.670000
	E	Oakridge Sewer District (Operational)	430	6,734,600	33.570000
	E	Oakridge Sewer District (Bond)	430	6,734,600	40.520000
wn of Lewisboro wn of Mamaroneck	SW322	Mamaroneck Valley Sewer	6,168	6,963,868,618	0.579330
	SW323	New Rochelle Sewer	2,810	3,468,474,489	1.253286
	AD001	Ambulance District	8,981	9,836,668,541	0.060958
	FD321	Fire District #1	4,019	4,327,051,466	0.961555
	GB321	Garbage District #1	4,019	4,327,051,466	0.508453
	LT321	Street Lighting District #1	4,019	4,327,051,466	0.070319

.:

Town of Mamaroneck (Continued)	RF321	County Refuse Disposal District #1	8,981	9,846,289,733	0.258713
Town of Mount Kisco	DD561	County Refuse District	2,777	297,608,515	1.644341
Town of Mount Pleasant	FD026	So. Hardscrabble Fire Protection District	158	1,850,223	40.113003
	FD013	Bear Ridge Fire Protection District	185	1,721,444	39.649852
	FD024	W. Pleasantville Fire Protection District #1	90	506,527	39.024573
	FD025	W. Pleasantville Fire Protection District #2	28	74,632	35.065388
	FD018	E. Bear Ridge Fire Protection District	157	2,052,442	39.662997
	FD010	No. East Briarcliff Fire Protection District	165	2,424,107	28.943854
	FD012	E. Briarcliff Fire Protection District	72	703,061	44.442801
	FD011	Hardscrabble Fire Protection District	298	4,442,675	19.811938
	FD016	King Street Fire Protection District	69	731,314	74.010617
	FD017	Mt. Pleasant #7 Fire Protection District	79	426,570	145.120379
	FD014	Thornwood Fire Protection District #1	2,153	684,136	39.939427
	AD001	Valhalla Ambulance	1,924	35,529,371	8.705220
-	AD002	Pleasantville Ambulance	6,819	64,043,382	10.204692
·	AD003	Mt. Pleasant West	274	5,098,916	10.783468
	AD004	Hawthorne Ambulance	1,857	20,047,915	7.608322
	AD005	Sleepy Hollow Ambulance	1,806	16,184,150	7.903226
	WD016	Meadowbrook Water	34	180,590	76.875796
	WD015	Old Farm Hill Water	544	7,392,133	85.414724

Town of Mount Pleasant (Continued)	WD018	Pocantico Hills Water Capital	150	3,110,052	115.119297
	WD025	Pocantico Hills Water O&M	106	1,731,885	155.640242
	WD017	Apple Hill Water	70	316,747	116.547276
	WD019	Pleasantville Ext. 1	25	124,919	85.319287
	WD021	Pleasant Ridge Water	39	175,287	98.575479
	WD022	Northeast Pleasantville Water	37	186,981	25.836850
	WD024	Mill River Water	40	224,743	110.917804
	WD026	Kensico Water O&M	5,745	60,419,832	56.099264
	WD027	Kensico Water Capital	29	3,442,910	60.687592
	FD028	Thornwood Fire District	46	18,813,804	41.191863
	F_D020	Pocantico Hills Fire District	326	4,289,377	79.131147
	FD015	Hawthorne Fire District	1,857	19,904,446	99.243734
	FD023	Valhalla Fire District	1,919	35,175,879	39.822226
	FD021	Scarborough Fire District	158	2,917,996	73.906887
	FD019	Pleasantville Fire District	3,750	31,481,711	35.954828
	FD027	New Castle Fire District #1	54	334,584	34.105038
	GB001	Valhalla Refuse District	1,718	18,584,147	26.486715
	GB002	Mount Pleasant Refuse District	7,083	89,390,904	21.510332
	LB001	Mount Pleasant Special Library District	8,788	107,978,989	17.493672

.

Town of Mount Pleasant	LT005	Mount Pleasant Special Consolidated Lighting	8,786	107,965,889	6.244250
Continued)			0,700	107,303,003	0.244250
	CW004	Refuse Disposal District #1	13,378	147,374,515	18.432990
	SD005	Saw Mill Sewer	10,629	153,462,125	35.557392
	SD007	Saw Mill Sewer-Briar Manor	209	2,656,795	42.810605
	SD008	Ossining Sewer	86	969,472	57.977951
·	SD010	Upper Bronx Valley Sewer	2,321	29,498,191	29.815794
own of New Castle	SW004	Saw Mill Sanitary Sewer	1,982	283,295,320	2.609344
	SW008	Ossining Sewer	1 .	517,875	3.902486
	ALS01	Advanced Life Support (ALS)	5,967	1,013,344,091	0.326776
	OVAC1	Ossining Ambulance	685	87,406,642	0.613146
·	DR002	Brevoort Drainage	65	5,589,930	1.821848
-	FD005	New Castle Fire	3,156	546,686,556	2.588160
	FD006	Millwood Fire	2,011	313,544,829	5.688434
	FD007	Northern Fire	1,385	208,617,238	4.075919
	LT004	Consolidated Lighting	2,953	498,080,591	0.200771
	PK002	New Castle Parking	55	8,584,142	15.516985
<u> -</u>	SW001	Sewer District 1 Maintenance	113	14,147,617	4.387382
	SW002	Sewer District 2 Maintenance	219	13,485,050	1.125469
-	SW003	Sewer District 3	104	17,489,807	1.188692

Town of New Castle Continued)	SW005	Sewer District 2 Maintenance-Ext	167	15,603,091	1.328262
	WD008 ·	Two Castles Water	23	4,932,520	2.175561
	WK361	Sidewalk District #1 - King Street	444	75,113,002	0.399398
	WD010	New Castle Stanwood Water	6,111	999,896,729	0.991841
	WD019	High Ridge Water	34	5,220,337	2.858053
	DD361	New Castle Refuse	5,693	5622.5 units	440.000000
	CR001	Commercial Refuse District	14	2,585,575	0.000000
	CR002	So. Greeley Comm. Refuse Dist.	12	3,430,910	1.224165
	KG001	King/Greeley Improv - L	403	611.6 units	42.280482
	KG002	King/Greeley Improv and Mnt - I	385	3049 units	21.428910
	KG003	King/Greeley Cap Improv - L	22	164.5 units	22.445494
	KG004	King-Greeley Cap.Improv - I	. 18	310 units	12.163384
own of North Castle	AD381	Advanced Life Support #1	884	15,396,600	6.949586
	AD382	Advanced Life Support #2	3,912	114,039,956	2.240960
	CS381	Upper Bronx Valley Sewer	818	14,525,186	18.149000
	CS382	Mamaroneck Valley Sewer	59	300,094	25.112132
	CS383	Blind Brook Sewer	27	4,442,040	23.572953
	FD381	Fire District #1	882	14,719,192	40.695169
	FD382	Fire District #2	3,012	89,907,729	18.345920

Town of North Castle (Continued)	FD383	Fire Protection #3 Banksville	912	24,187,208	19.811919
,	LT381	Light District #1 NWP	843	14,516,470	4.436340
			0+3	14,510,470	4.430340
	LT382	Light District #2 Armonk	1,177	32,245,020	2.738407
	LT383	Light District #3 King Street	29	2,008,864	1.742278
	SD380	Sewer District #2 Lot A IBM	·	user units	all IBM charge
	SD380	Sewer District #2 Lot B IBM		user units	all IBM charge
	SD381	Sewer District #1 NWP	767	13,410,158	7.009686
	S381B	Sewer District #1 Quarry Heights	79	457,659	51.348000
	SD382	Sewer District #2 O & M		1367.06 units	307.110000
	SD382	Sewer District #2 Capital Bond	749	24,823,373	9.891900
	SD382	Sewer District #2 Zoning Units		1442.56 units	167.851000
	SD383	Sewer District #3 Rte. 120	15	By Units	464.330756
·	SD385	Sewer District #4 Orchard Street	12	1,135,117	20.965200
	WD381	Special Tax Levy Cap Project #1 NWP	756	8,676,350	18.563790
	WD382	Special Tax Levy Cap Project #2 ARM	388	391 units	1,829.173913
	WD385	Water District #4 Cap	429	19,294,820	
	WD386	Water District #5 Debt Service	116	116 parcels	282.720000
	WD386	Water District #5 New Castle		17 parcels	282.710000
	WD388	Water District #7 Mac & Wampus	46	By units	Charge by unit

•

own of North Salem	LT015	Croton Falls Lighting District	218	72,168,027	0.110853
	LT016	Purdys Lighting District	113	136,927,938	0.029213
	FD035	Croton Falls Fire District	2,436	1,483,003,249	0.898468
	FD036	Goldens Bridge Fire District	38	8,041,751	1.161941
	WD045	Croton Falls Water District	102	29,477,684	1.933667
	WD046	Sunset Ridge Water District-users	98	53,107,718	1.237972
	WD047	Sunset Ridge Water District-non-users	24	2,489,061	0.123800
	WD048	Candlewood Park Water District-users	55	23,719,500	1.508335
	WD049	Candlewood Park Water District-non-users	12	1,478,825	0.150834
	SD001	Peach Lake Sewer District	386	771	varies by number of bedrooms
	PD100	Candlewood Park Improvement District	55	23,719,500	0.269821
own of Ossining	AD001	Ambulance District	7,322	3,176,196,335	0.210429
	TD001	Refuse/Light/Fire	2,120	973,241,735	1.518174
	WD100	Townwide Water	2,156	1,076,640,435	0.031102
	SD100	Townwide Sewer	1,600	922,347,925	0.304104
	SD072	No. State Rd. Sewer	138	144,315,110	0.275467
	SD057	Ossining Sewer-Oss	7,180	3,281,423,535	0.730160
	SD056	Saw Mill Sewer-Oss	130	107,592,800	0.535073
	SD058	Ossining Sewer-BM	976	811,153,496	0.624881
	SD059	Saw Mill Sewer-BM	1,272	950,905,704	0.624881

Town of Ossining (Continued)	CW002	Westchester County Solid Waste	9,741	5,093,261,525	0.258273
Town of Pelham	CW003	Refuse Disposal District #1	3,703	3,434,657,638	0.257850
	SW001	Hutch. Valley Sanitary Sewer Dist.	2,765	3,572,598,212	0.638250
	SW002	New Rochelle Sanitary Sewer Dist.	962	3,572,598,212	0.638250
Town of Pound Ridge	FD004	Fire District	2,485	381,350,268	2.121500
	LB001	Library District	2,485	381,350,268	2.030400
	PK001	Parking District	23	2,398,500	18.307300
Town of Rye	SW481 -	County Refuse Disposal District #1	11,070	7,707,883,796	0.264324
•	CS481	Blind Brook County Sewer	3,257	3,063,233,388	0.573843
	CS483	Mamaroneck Valley County Sewer District	2,232	1,723,593,345	0.563738
	CS482	Port Chester County Sewer District	5,720	3,366,019,063	0.901822
Town of Scarsdale	BS501	Bronx Valley County Sewer District	3,627	6,142,706,505	0.472562
	CW501	County Refuse Disposal District #1	5,947	8,988,920,848	0.273947
	HS501	Hutchinson Valley County Sewer District	300	259,274,852	0.437408
	MS501	Scarsdale Mamaroneck Valley Sewer	2,067	381,350,268 381,350,268 2,398,500 7,707,883,796 3,063,233,388 1,723,593,345 3,366,019,063 6,142,706,505 8,988,920,848	0.613690
Town of Somers	FR001	Somers Fire District	9,315	508,211,924	6:135673
	LT001	Shenorock Lights	807	27,105,963	0.774184
	LT002	Croton Falls Lights	22	838,527	2.259916
	FR002	Goldens Bridge Fire	. 17	1,327,100	10.966017
	WT001	Amawalk/Shenorock WT	1,173	61,688,589	6.446565
	WT005	Route 6/EXT #1	10	1,850,400	3.713792

•

own of Somers	WT008	Horton Estates/EXT # 4	54	2,335,400	12.666667
Continued)	,,,,,,,,,,,,,,,,,,,,,,,,,,,,,,,,,,,,,,,		34	2,555,400	12.000007
	SW002	Peekskill Sewer Dist # 1	324	29,054,990	5.676650
	SW004	Act 14 2010 Peekskill	8	37,800	1.000000
	SW005	Act 185 2015 Peekskill	45	8,027	1.000000
own of Yorktown	G0084	Westchester County Garbage	13,841	132,446,805	11.034709
	F0062	Yorktown Heights Fire District	7,258	79,863,656	18.036527
	F0061	Mohegan Lake Fire District	6,604	52,668,699	65.943246
	K0072	Amazon Park District	50 .	350,150	34.268027
	K0078	Bethel Acres Park	17	195,900	10.209290
	K0071	Mohegan Beach Park District	308	2,039,822	26.963137
	K0077	Mohegan Highland Improvement District	. 82	. 543,950	53.313724
	K0073	Shrub Oak Community Association	104	696,350	91.333381
•	K0070	Shrub Oak Lake Estates	143	881,545	9.642162
	K0075	Mohegan Lake Improvement District	1,546	7,851,719	9.492571
	G0083	Yorktown Refuse	12,139	11193.44 units	381.714320
	P0065	Emergency Medical Services	13,843	132,212,578	4.813082
<u> </u>	S0058	Westchester County Peekskill Sewer	5,933	52,848,486	27.052052
	S004Q	WC Peekskill Sewer Act 205-2009	2	18,600	14.569892
	S004S	WC Peekskill Sewer Act 129-2010	2	12,800	12.890625

.

Town of Yorktown (Continued)	S004T	WC Peekskill Sewer Act 101-2011	1	11,850	15.021097
	S004U	WC Peekskill Sewer Act 132-2011	1	8,450	15.029586
	S004V	WC Peekskill Sewer Act 125-2014	2	5,050	5.346535
	S004W	WC Peekskill Sewer Act 189-2014	1	12,700	18.425197
	S004X	WC Peekskill Sewer Act 269-2015	14	15,648	1.000000
	SOO4Y	WC Peekskill Sewer Act 34-2017	12	96,900	32.714138
	W0019	Kitchawan Water District	68	2,033,157	2.705153
	W0100	Yorktown Consolidated Water	12,712	112,738,864	14.692886
	S0091	Hallock Mill Sewage Treatment	3,694	4164 units	573.148175
	S0042	Hunterbrook Sewer	378	877.10 units	0.000000
	S0046	Hunterbrook Sewer	245	863.77 units	0.000000
	S0038	Osceola/Lateral Sewage Operating	2,644	2649.19 units	15.193450
	S0043	Bonnie & Jill Sewer District	30	61.42 units	240.149788
	S0064	Clover Road Sewer District	31	0 .	0.000000
,	S0060	Mohegan East Sewer District	416	647.46 units	349.674111
	S0030	Mohegan West Sewer District	159	318.32 units	195.322317
	S0044	Oakside Sewer	107	221.8 units	261.045987
	S0048	Hunterbrook Sewer 202 Ext	35	444.37 units	6.976169
•	S0051	Suncrest Sewer	29	58.37 units	752.526986

Town of Yorktown (Continued)	S0047	Gomer Street Sewer	38	83.87 units	472.612376
	S0050	Overlook Sewer	69	135.38 units	593.071355

## 2020/2021 School District Tax Rates 10/20/2020

MUNICIPALITY	SCHOOL DISTRICT SWISCODE	SCHOOL DISTRICT NAME	NUMBER OF PARCELS	TAXABLE ASSESSED VALUE	TAX RATE PER \$1,000
City of Mount Vernon	550800	Mount Vernon City School District	11,189	197,500,203	910.646659
	550800	Mount Vernon Library	11,189	197,500,203	33.217300
City of New Rochelle	551000	New Rochelle City School District		264,854,215	806.186000
	551000	New Rochelle Library	16,090	264,854,215	21.448000
City of Peekskill	551200	Peekskill City School District	6,058	57,614,768	734.670200
	552203	Hendrick Hudson CSD	360	6,035,665	531.327900
	552203	Hendrick Hudson Library	360	6,065,095	12.352300
City of Rye	551400	Rye City School District	4,507	128,814,207	652.477201
	554801	Rye Neck UFSD - Homestead	415	11,686,765	1,014.732563
•	554801	Rye Neck UFSD - Non- Homestead	25	. 278,660	1,293.518984
City of White Plains	551700	White Plains City School District	13,667	285,199,084	683.170000
City of Yonkers	551800	Yonkers City School District	36,504	459,794,925	551.610000
Town of Bedford	552002	Bedford CSD	4,208	464,515,826	143.128700
	552001	Katonah-Lewisboro UFSD	2,048	194,228,641	183.171800
	553801	Byram Hills CSD	40	3,153,864	146.108100
Town of Cortlandt	552202	Croton-Harmon SD	3,828	31,922,960	1,233.220000
	552202	Croton-Harmon Library	3,808	32,067,215	22,870000
	552203	Hendrick Hudson CSD	5,313	39,823,870	1,082.950000
	552203	Hendrick Hudson Library	5,266	40,085,780	25.620000
	555401	Lakeland CSD	5,592	35,336,534	1,490.610000
	552803	Putnam Valley CSD	510	2,486,702	1,641.230000
	555402	Yorktown CSD	120	1,081,930	1,423.510000
Town of Eastchester	552401	Eastchester UFSD	5288	50,045,400	1,525.991000
	552402	Tuckahoe UFSD	2349	18,220,835	1,596.334200
	552403	Bronxville UFSD	1,704	3,129,288,025	14.012900
Town of Greenburgh	552601 552602	UFSD of the Tarrytowns Irvington UFSD	3,234 2,918	1,681,540,953 2,911,332,632	21.851500 20.098500
	552603	Dobbs Ferry UFSD	2,540	1,793,835,643	22.189500
	552604	Hastings-On-Hudson UFSD	3,009	2,050,664,459	21,377100
	552605	Ardsley UFSD	3,903	2,625,599,225	22.210200
	552606	Edgemont UFSD	2,506	2,666,841,175	20.608100
	552607	Greenburgh Central 7 SD	6,856	3,870,827,028	15.928700
	552609	Elmsford UFSD	2,746	1,588,065,570	20.454000
	553402	Pocantico Hills CSD	571	1,052,745,465	9.240700
	553405	Valhalla UFSD	821	534,975,565	20.221100
Town of Harrison	552801	Harrison CSD	7,030	128,916,315	838.282374
Town of Lewisboro	553000	Katonah-Lewisboro UFSD	5,870	295,440,058	211.225426
Town of Mamaroneck	553201 555001	Mamaroneck UFSD Scarsdale UFSD	8714 269	9,378,795,165 404,935,212	13.757288 15.371024
Town of Mount Kisco	556000	Bedford CSD	2,797	115,188,836	101.083400
Town of Mount Pleasant	552601	UFSD of the Tarrytowns	1,912	15,256,121	1,561.330000
	553401	Mount Pleasant CSD	4,762	40,346,837	1,388.830000
	553402	Pocantico Hills CSD	622	23,843,390	660.020000
	553405	Valhala UFSD	1,501	14,803,875	1,444.180000

		•			
Town of Mount Pleasant (Continued)	553409	Pleasantville UFSD	3,395	25,147,879	1,522.690000
	553604	Chappaqua CSD	536	6,771,381	1,561.800000
	553604	Chappaqua Library	536	6,771,381	44.540000
	553801	Bryam Hills CSD	790	9,695,574	1,155.270000
	554202	Briarcliff Manor UFSD	765	8,000,959	1,528.890000
Town of New Castle	553604	Chappaqua CSD	5553	909,266,667	111.502027
	553604	Chappaqua Library	5553	909,266,667	3.276329
	552002	Bedford CSD	394	69,452,978	83.205765
	554201	Ossining UFSD	626	68,931,800	132.198515
	554201	Ossining Libray	626	68,931,800	5.327719
Ī	555402	Yorktown CSD	111	11,035,287	116.570960
<u>-</u>	553801	Byram Hills CSD	44	5,383,425	84,903941
Ĩ	553409	Pteasantville CSD	6	448,443	111.911659
Town of North Castle	552002	Bedford CSD	215	4,013,310	689.160800
	553801	Byram Hills CSD	3,699	101,928,754	703.226700
	553405	Valhalla CSD	880	13,899,295	879.210000
	552801	Harrison CSD	9	45,363	549.658561
	553401	Mount Pleasant CSD	15	1,406,709	845.560000
Town of North Salem	552001	Katonah-Lewisboro UFSD	139	47,926,710	20.274400
	554001	North Salem CSD	2,322	1,349,865,969	20.676748
Town of Ossining	554201	Ossining CSD	8,434	3,608,666	25.184193
_	554201	Ossining Library	8,434	3,608,666	1.014945
	554202	Briarcliff Manor UFSD	1,742	1,439,981,975	21.404648
Town of Pelham	554401	Pelham UFSD - Homestead Pelham UFSD -Non-	3,254 450	2,976,677,575 464,124,700	18.220111
	554401	Homestead	450	464,124,700	24.590000
Town of Pound Ridge	552002	Bedford CSD	2,342	358,036,850	85.865100
	552001	Katonah-Lewisboro UFSD	146	19,281,562	. 109.844400
Town of Rye	554805	Blind Brook Rye UFSD - Homestead	2,396	2,076,063,158	17.995779
	554805	Blind Brook Rye UFSD - Non-Homestead	90	225,414,525	29.584546
	554801	Port Chester UFSD - Homestead	5,127	2,270,865,895	16.377604
	554801	Port Chester UFSD -Non- Homestead	1,385	1,358,951,818	22.928148
-	554803	Rye Neck UFSD - Homestead	1,973	1,491,263,130	16.014530
	554803	Rye Neck UFSD - Non- Homestead	271	192,458,106	20.194818
	552801	Harrison CSD	12	10,968,739	12.642148
Town of Scarsdale Town of Somers	555001 555201	Scarsdale UFSD Somers CSD	5,948 8,929	8,995,454,490 478,020,792	16.222717 169.617977
TOWN OF SOMETS	554001	North Salem CSD	342	20,940,428	173.067135
	555401	Lakeland CSD	52	4,207,949	193.410376
Town of Yorktown	555402	Yorktown CSD	7,474	77,750,723	991.373299
	555401	Lakeland CSD	6,634	48,874,923	1,033.596861
	554201	Ossining UFSD	149	3,608,840,166	1,124.297615
	554201	Ossining Library	149	3,608,840,166	45.310194
	337201	' '		l	
and the state of t	552202	Croton-Harmon SD	148	1,450,441	859.377000

<sup>\*</sup>Note: Bronxville school district taxes are levied on the Bronxville Village roll. All other school taxes are levied on the appropriate City or Town assessment roll.

#### Exhibit "K"



# WESTCHESTER COUNTY TOP TEN PROPERTY TAXPAYERS

#### Fiscal Year 2001

Taynaylay			Equalized Full Value	Percentage of County Equalized Full Value
<u>Taxpayer</u>		\$		
Con Edison		Э	3,696,933,233	4.41%
City of New York Water			717,100,565	0.86%
New York Telephone			394,018,783	0.47%
IBM			360,474,920	0.43%
Cali/Robert Martin			283,965,120	0.34%
Eastridge Properties			188,868,444	0.23%
Pepsico			183,241,843	0.22%
Fashion Mall Partners			154,330,413	0.21%
Marx Realty & Improvement			128,490,113	0.15%
Metropolitan Life Ins.			103,382,979	0.12%
Т	otal:	\$	6,210,806,413	7.44%
Westchester County		\$	83,791,204,647	100%

#### Fiscal Year 2002

				Percentage
•			Equalized	of County Equalized
<u>Taxpayer</u>			Full Value	Full Value
Con Edison		\$	4,009,440,416	4.37%
City of New York Water			851,501,993	0.93%
Cali/Robert Martin			670,625,532	0.73%
NY Telephone/Verizon/NYNEX			320,829,133	0.36%
Reckson Operating			299,271,541	0.34%
Westchester Mall LLC			257,409,428	0.28%
NYC Aqueduct	**	-	254,009,692	0.28%
White Plains Galleria LP			241,055,289	0.26%
Brooks Shopping Center			234,816,154	0.26%
United Water of New Rochelle			214,339,492	0.23%
-	Total:	\$	7,353,298,670	8.01%
Westchester County		\$	91,745,357,988	100%

Exhibit "L"

State Lands of the County



CHINACH THE PLANT OF THE PLANT						•	
C	ount "HouseNo	im StreetName				PropZi	OwnerName
	1	Central Park	Yonkers	Central Park Ave	YONKER\$	10710	State of New York
	2	Central Park	Yonkers	Central Park Ave	YONKERS	10710	State of New York
	3	Arterial	Yonkers	Arterial	YONKERS	10703	State Of New York
	4	Arterial	Yonkers	Arterial	YONKERS	10710	State Of New York
	5 385	Grassy Sprain	Yonkers	385 East Grassy Sprain Rd	YONKERS	10710	State Of New York
	6	Central Park	Yonkers	Central Park Ave	YONKERS	10710	State Of New York
	7 974	Grassy Sprain	Yonkers	974 East Grassy Sprain Rd	YONKERS	10710	State Of New York
	8 56	Tuckahoe	Yonkers	56 Tuckahoe Rd	YONKERS	10710	New York State
	9 1131	Saw Mill Ryr	Yonkers	1131 Saw Mill Rvr Rd	YONKERS	10710	State Of New York
	10	Arterial	Yonkers	Arterial	YONKERS	10710	State of New York
	11	Central Park	Yonkers	Central Park Ave	YONKERS	10710	State Of New York
	12 50	Tuckahoe	Yonkers	50 Tuckahoe Rd	YONKERS	10710	New York State - D.o.t.
	13	Arterial	Yonkers	Arterial	YONKERS	10703	State Of New York
	14	Arterial	Yonkers	Arterial	YONKERS	10710	State Of New York
	15	Arterial	Yonkers	Arterial	YONKERS	10710	State Of New York
	16	Arterial	Yonkers	Arterial	YONKERS	10703	State Of New York
	17 19	Quincy	Yonkers	19 Quincy PI	YONKERS	10701	State Of New York
	18 17	Quincy	Yonkers	17 Quincy Pl	YONKERS	10701	State Of New York
	19	Central Park	Yonkers	Central Park Ave	YONKERS	10710	State Of New York
	20	Old Croton	Yonkers	Old Croton Trl	YONKERS	10701	State Of New York
	21	Arterial	Yonkers	Arterial	YONKERS	10703	State Of New York
	22	Arterial	Yonkers	Arterial	YONKERS	10703	State Of New York
	23	Arterial	Yonkers	Arterial	BRONXVILLE	10708	State Of New York
	24 196	Riverdale	Yonkers	196 Riverdale Ave	YONKERS	10705	State Of New York
	25	Arterial	Yonkers	Arterial	YONKER\$	10701	State Of New York
	26	Arterial	Yonkers	Arterial	YONKERS	10703	State Of New York
	27	Arterial	Yonkers	Arterial	YONKERS	10704	State Of New York
	28	Arterial	Yonkers	Arterial	YONKERS	10703	State Of New York
	29	Arterial	Yonkers	Arterial	YONKERS	10701	State Of New York
	30	Arterial	Yonkers	Arterial	YONKERS	10701	State Of New York
	31	Arterial	Yonkers	Arterial	YONKERS	10701	State Of New York
	32	Arterial	Yonkers	Arterial	YONKERS	10701	State Of New York
	33	Arterial	Yonkers	Arterial	YONKERS	10703	State Of New York
	34	Central Park	Yonkers	Central Park Ave	BRONXVILLE	10708	State Of New York
	35	Arterial	Yonkers	Arterial	YONKERS	10701	State Of New York
	36	Arterial	Yonkers	Arterial	YONKERS	10703	State Of New York
	37 2	Moore	Yonkers	2 Moore Rd	BRONXVILLE	10708	State Of New York
	38	Arterial	Yonkers	Arterial	YONKERS	10703	State Of New York
	39	Arterial	Yonkers	Arterial	YONKERS	10701	State Of New York
	40 .	Palmer	Yonkers	Palmer Rd	YONKERS	10701	State Of New York
	41 200	Riverdale	Yonkers .	200 Riverdale Ave	YONKERS	10705	N.Y.S. Dot
	42	Arterial	Yonkers	Arterial	YONKERS	10704	State Of New York
	43 136	Warburton	Yonkers	136 Warburton Ave	YONKERS	10701	State Of New York
	44	Arterial	Yonkers	Arterial	YONKERS	10701	State Of New York
	45 116	Warburton	Yonkers	116 Warburton Ave	YONKERS	10701	State Of New York
	46	Arterial	Yonkers	Arterial	YONKERS	10701	State Of New York

			~~~~~~~~~~~~~~~~~~~~~~~~~~~~~~~~~~~~~~		00000000000000000000000000000000000000		
		StreetName			PropCity		
47		Arterial	Yonkers	Arterial	YONKERS	10701	State Of New York
48		Arterial	Yonkers	Arterial	YONKERS	10701	State Of New York
49		Arterial	Yonkers	Arterial	YONKERS	10701	State Of New York
50		Arterial	Yonkers	Arterial	YONKERS	10701	State Of New York
51		Arterial	Yonkers	Arterial	YONKERS	10701	State Of New York
52		Cross Cnty	Yonkers	Cross Cnty Pkwy	YONKERS	10704	State Of New York
53		Arterial	Yonkers	Arterial	YONKERS	10703	State Of New York
54		Arterial	Yonkers	Arterial	YONKERS	10703	State Of New York
55 27		Riverdale	Yonkers	279 Riverdale Ave	YONKERS	10705	N.Y.S. Dot
56 63	3	Yonkers	Yonkers	63 Yonkers Ave	YONKERS	10701	State Of New York
57 34	41	Riverdale	Yonkers	341 Riverdale Ave	YONKERS	10705	State Of New York
58 13	30	Warburton	Yonkers	130 Warburton Ave	YONKERS	10701	State Of New York
59		Arterial	Yonkers	Arterial	YONKERS	10701	State Of New York
60 99	9	Summit	Yonkers	99 Summit St	YONKERS	10701	State Of New York
61		Arterial	Yonkers	Arterial	YONKERS	10701	State Of New York
62		Cross Cnty	Yonkers	Cross Cnty Pkwy	BRONXVILLE	10708	State Of New York
63		Arterial	Yonkers -	Arterial	YONKERS	10704	State Of New York
64		Arterial	Yonkers	Arterial	YONKERS	10701	State Of New York
65		Arterial	Yonkers	Arterial	YONKERS	10701	State Of New York
66		Bronx River	Yonkers	Bronx River Pkwy	BRONXVILLE	10708	State Of New York
67		Cross Cnty	Yonkers	Cross Cnty Pkwy	YONKERS	10704	State Of New York
68		Arterial	Yonkers	Arterial	YONKERS	10704	State Of New York
69		Arterial	Yonkers	Arterial	YONKERS	10704	State Of New York
70		Arterial	Yonkers	Arterial	YONKERS	10704	State Of New York
71 3°	11	Riverdale	Yonkers	311 Riverdale Ave	YONKERS	10705	New York State
72		Arterial	Yonkers.	Arterial	YONKERS	10704	State Of New York
73 20	04	Riverdale	Yonkers	204 Riverdale Ave	YONKERS	10705	State Of New York
74 23	32	Riverdale	Yonkers	232 Riverdale Ave	YONKERS	10705	N.Y.S. Dot
75 28	85	Riverdale	Yonkers	285 Riverdale Ave	YONKERS	10705	State Of New York
76		Arterial	Yonkers	Arterial	YONKERS	10704	State Of New York
77		Arterial	Yonkers	Arterial	YONKERS	10704	State Of New York
78		Arterial	Yonkers	Arterial	YONKERS ·	10704	State Of New York
79		Arterial	Yonkers	Arterial	YONKERS	10704	State Of New York
. 80		Arterial	Yonkers	Arterial	YONKERS	10704	State Of New York
81		Arterial	Yonkers	Arterial	BRONXVILLE	10708	State Of New York
82		Arterial	Yonkers	Arterial	BRONXVILLE	10708	State Of New York
83		Nepperhan	Yonkers	Nepperhan Ave	YONKERS	10701	State Of New York
84		Arterial	Yonkers	Arterial	YONKERS	10701	State Of New York
85		Arterial	Yonkers	Arterial	YONKERS	10701	State Of New York
86		Arterial	Yonkers	Arterial	YONKERS	10701	State Of New York
87		Arterial	Yonkers	Arterial	YONKER\$	10701	State Of New York
88		Arterial	Yonkers	Arterial	YONKERS	10704	State Of New York
89		Arterial	Yonkers	Arterial	YONKERS	10704	State Of New York
90		GRACE CHURCH	Rye City	GRACE CHURCH ST	PORT CHESTER	10573	ST NY THRUWAY AUTHORITY
91 30	62	MAMARONECK	Scarsdale	362 MAMARONECK RD	SCARSDALE	10583	STATE OF NEW YORK -
92		HUTCHINSON	Mount Vernon	HUTCHINSON BLVD	PELHAM	10803	STATE OF NEW YORK

	m StreetName	MunName	PropAddress   PropAddress	PropCity!		OwnerName
93	EUCLID	Mount Vernon	EUCLID AV	MOUNT VERNON	10552	STATE OF NEW YORK
94	HUTCHINSON	Mount Vernon	HUTCHINSON BLVD	MOUNT VERNON	10552	STATE OF NEW YORK
95	HUTCHINSON	Mount Vernon	HUTCHINSON BLVD	PELHAM	10803	STATE OF NEW YORK
96	HUTCHINSON	Mount Vernon	HUTCHINSON AV	MOUNT VERNON	10553	STATE OF NEW YORK
97	HIGHLAND	Mount Vernon	HIGHLAND AV	MOUNT VERNON	10553	STATE OF NEW YORK
98	PENNSYLVANIA	Mount Vernon	PENNSYLVANIA AV	MOUNT VERNON	10552	STATE OF NEW YORK
99	BUCKHOUT	Briarcliff Manor	BUCKHOUT RD	BRIARCLIFF MANOR	10510	STATE OF NY
100	PLEASANTVILLE	Briarcliff Manor	PLEASANTVILLE RD	BRIARCLIFF MANOR	10510	STATE OF NY
101 200	BRADHURST	Mount Pleasant	200 BRADHURST AVE	HAWTHORNE	10532	NYS DEPT OF TRANS
102	SAW MILL RIVER	Mount Pleasant	SAW MILL RIVER RD	HAWTHORNE	10532	STATE OF NY
103	COMMERCE	Mount Pleasant	COMMERCE ST	HAWTHORNE	10532	STATE OF NY
104	BROADWAY	Mount Pleasant	BROADWAY	BRIARCLIFF MANOR	10510	STATE OF NY
105		Mount Pleasant		BRIARCLIFF MANOR	10510	STATE OF NY
106	BEDFORD	Pleasantville	BEDFORD RD	PLEASANTVILLE	10570	STATE OF NY
107 21	Sickles	New Rochelle	21 Sickles Ave	NEW ROCHELLE	10801	New York State Of -
108	Main	New Rochelle	Main St	NEW ROCHELLE	10805	New York State Of -
109 1	Lexington	Mount Kisco	1 Lexington Ave	MOUNT KISCO	10549	People Of The State of NY
110	Burling La.	New Rochelle	Burling La.	NEW ROCHELLE	10801	New York State- Dept of Trans -
111	& Burling La.	New Rochelle	North & Burling La.	NEW ROCHELLE	10801	New York State Dept of Trans -
112	of River	Pelham	Northwest of River Ave	MOUNT VERNON	10552	New York State -
113	Mill To Wilmot Rds.	New Rochelle	Mill To Wilmot Rds.	NEW ROCHELLE	10804	New York State Of -
114	Palmer Ave. Ext.	New Rochelle	Palmer Ave. Ext.	NEW ROCHELLE	10801	New York State Of -
115	PKWY West Of Chestnut	Pelham .	PKWY West Of Chestnut Ave	PELHAM	10803	New York State -
116	PKWY 1st	Pelham	PKWY 1st Ave	PELHAM	10803	New York State -
117	Hutchinson River	Pelham Manor	Hutchinson River Pkwy	PELHAM	10803	New York State -
118	Central Park	Yonkers	Central Park Ave	YONKERS	10710	State Of New York
119 1181	Saw Mill Rvr	Yonkers	1181 Saw Mill Rvr Rd	YONKERS	10710	State Of New York
120	Central Park	Yonkers	Central Park Ave	YONKERS	10710	State Of New York
121	Arterial	Yonkers	Arterial	YONKERS	10710	State Of New York
122	Arterial	Yonkers	Arterial	YONKERS	10710	State Of New York
123	Arterial	Yonkers	Arterial	YONKERS	10710	State Of New York
124	Arterial	Yonkers	Arterial	YONKERS	10703	State Of New York
125 333	Riverdale	Yonkers	333 Riverdale Ave	YONKERS	10705	New York State
126	Arterial	Yonkers	Arterial	YONKERS	10710	State Of New York
127	Arterial	Yonkers	Arterial	YONKERS	10710	State Of New York
128	Central Park	Yonkers	Central Park Ave	YONKERS	10710	State Of New York
129	Arterial	Yonkers	Arterial	YONKERS	10710	State Of New York
130	Arterial	Yonkers	Arterial	YONKERS	10701	State Of New York
131	Arterial	Yonkers	Arterial	YONKERS	10710	State Of New York
132 69	Desmond	Yonkers	69 Desmond Ave	BRONXVILLE	10708	State Of New York
133	Arterial	Yonkers	Arterial	YONKERS	10701	State Of New York
134 1313	Central Park	Yonkers	1313 Central Park Ave	YONKERS	10710	State Of New York
135	Arterial	Yonkers	Arterial	YONKERS	10701	State Of New York
136	Arterial	Yonkers	Arterial	YONKERS	10703	State Of New York
137	Arterial	Yonkers	Arterial	YONKERS	10701	State Of New York
138	Arterial	Yonkers	Arterial	YONKERS	10701	State Of New York

					en en en en en en en en en en en en en e	
	man StreetName					OwnerName :
139	Arterial	Yonkers	Arterial	YONKERS	10703	State Of New York
. 140	Cross Cnty	Yonkers	Cross Cnty Pkwy	BRONXVILLE	10708	State Of New York
141	Cross Cnty	Yonkers	Cross Cnty Pkwy	BRONXVILLE	10708	State Of New York
142	Arterial	Yonkers	Arterial	YONKERS	10703	State Of New York
143	Woodruff	Yonkers	Woodruff Ave	BRONXVILLE	10708	State Of New York
144	Nepperhan	Yonkers	Nepperhan Ave	YONKERS	10701	State Of New York
145	Arterial	Yonkers	Arterial	BRONXVILLE	10708	State Of New York
146	Arterial	Yonkers	Arterial	YONKERS	10701	State Of New York
147	Arterial	Yonkers	Arterial	YONKERS	10704	State Of New York
148	Arterial	Yonkers	Arterial	YONKERS	10701	State Of New York
149 315	Riverdale	Yonkers	315 Riverdale Ave	YONKERS	10705	State Of New York
150	Arterial	Yonkers	Arterial	YONKERS	10703	State Of New York
151	Arterial	Yonkers	Arterial	YONKERS	10703	State Of New York
152	Midland	Yonkers	Midland Ave	BRONXVILLE	10708	State Of New York
153 35	Illinois	Yonkers	35 Illinois Ave	BRONXVILLE	10708	State Of New York
154 126	Warburton	Yonkers	.126 Warburton Ave	YONKERS	10701	State Of New York
155	Cross Cnty	Yonkers	Cross Cnty Pkwy	BRONXVILLE	10708	State Of New York
156	Desmond	Yonkers	Desmond Ave	BRONXVILLE	10708	State Of New York
157	Arterial	Yonkers	Arterial	YONKER\$	10701	State Of New York
158	Arterial	Yonkers	Arterial	YONKERS	10701	State Of New York
159	Cross Cnty	Yonkers	Cross Cnty Pkwy	YONKERS	10701	N.Y.S. Dot
160	Arterial	Yonkers	Arterial	YONKERS	10704	State Of New York
161	Arterial	Yonkers	Arterial	YONKERS	10701	State Of New York
162	Yonkers	Yonkers	Yonkers Ave	YONKERS	10701	State Of New York
163	Arterial .	Yonkers	Arterial	YONKERS	10701	State Of New York
164	Arterial	Yonkers	Arterial	YONKERS	10701	State Of New York
165	Arterial	Yonkers	Arterial	YONKERS	10701	State Of New York
166 263	Riverdale	Yonkers	263 Riverdale Ave	YONKERS	10705	State Of New York
167	Arterial	Yonkers	Arterial	YONKER\$	10704	State Of New York
168	Arterial -	Yonkers	Arterial	YONKERS	10704	State Of New York
169 218	Riverdale	Yonkers	218 Riverdale Ave	YONKERS	10705	New York State
170	Arterial	Yonkers	Arterial	YONKERS	10704	State Of New York
171 228	Riverdale	Yonkers	228 Riverdale Ave	YONKERS	10705	State Of New York
172	Yonkers	Yonkers	Yonkers Ave	YONKERS	10704	State Of Ny
173	Arterial	Yonkers	Arterial	YONKERS	10704	State Of New York
174	Arterial	Yonkers	Arterial	YONKERS	10704	State Of New York
175 222	Riverdale	Yonkers	222 Riverdale Ave	YONKERS	10705	State Of New York
176 230	Riverdale	Yonkers	230 Riverdale Ave	YONKERS	10705	New York State
177 244	Riverdale .	Yonkers	244 Riverdale Ave	YONKERS	10705	State Of New York
178 291	Riverdale	Yonkers	291 Riverdale Ave	YONKERS	10705	State Of New York
179	Arterial	Yonkers	Arterial	YONKERS	10704	State Of New York
180	Old Croton	Yonkers	Old Croton Trl	YONKERS	10705	State Of New York
181 367	Riverdale .	Yonkers	367 Riverdale Ave	YONKERS	10705	State Of New York
182	Arterial	Yonkers	Arterial	YONKERS	10704	State Of New York
183 183	Forest	Yonkers	183 Forest Ave	YONKERS .	10705	State Of New York
184	Arterial	Yonkers	Arterial	YONKERS	10710	State Of New York

County House No	ma StreetName	Min Vama			Deag 76	p. OwnerName
185	Arterial	Yonkers	Arterial	YONKERS	10704	State Of New York
186	Central Park	Yonkers	Central Park Ave	YONKERS	10710	State Of New York
187	Central Park	Yonkers	Central Park Ave	YONKERS	10710	State of New York
188	Arterial	Yonkers	Arterial	YONKERS	10710	State of New York
189	FORSTER	Mount Vernon	FORSTER PKY	MOUNT VERNON	10754	STATE OF NEW YORK
190	STUYVESANT	Mount Vernon	STUYVESANT PLAZA	MOUNT VERNON	10552	STATE OF NEW YORK
191	HILLCREST	Mount Vernon	HILLCREST RD	MOUNT VERNON	10552	STATE OF NEW YORK
192	HUTCHINSON	Mount Vernon	HUTCHINSON BLVD	MOUNT VERNON	10552	STATE OF NEW YORK
193	NEW ROCHELLE	Mount Vernon	NEW ROCHELLE RD	MOUNT VERNON	10552	STATE OF NEW YORK
194	MAPLE	Mount Vernon	MAPLE AV	MOUNT VERNON	10552	STATE OF NEW YORK
195	BROAD	Mount Vernon	BROAD ST ,W	MOUNT VERNON	10553	STATE OF NEW YORK
196	MAC QUESTEN	Mount Vernon	MAC QUESTEN PKY ,N	MOUNT VERNON	10552	STATE OF NEW YORK
197	FULTON	Mount Vernon	FULTON AV ,N	MOUNT VERNON	10552	STATE OF NEW YORK
198	WARWICK	Mount Vernon	WARWICK AV	MOUNT VERNON	10552	STATE OF NEW YORK
199	PENNSYLVANIA	Mount Vernon	PENNSYLVANIA AV	MOUNT VERNON	10553	
200	RTE 9	Briarcliff Manor	RTE 9	BRIARCLIFF MANOR	10552	STATE OF NEW YORK STATE OF NY
201	SAW MILL RIVER		SAW MILL RIVER RD	HAWTHORNE	10510	STATE OF NY
202	OLD CHAPPAQUA		OLD CHAPPAQUA RD	- · · · · · · · · · · · · · · · · · · ·		
203	OLD CHAPPAQUA	· ·	OLD CHAPPAQUA RD	BRIARCLIFF MANOR BRIARCLIFF MANOR	10510	PEOPLE OF THE STATE OF STATE OF NY
204	TACONIC STATE		TACONIC STATE PKWY	PLEASANTVILLE	10510 10570	STATE OF NY
205	BRONX RIVER		BRONX RIVER PARKWAY	HAWTHORNE	10570	
206	BEDFORD	Pleasantville	BEDFORD RD	PLEASANTVILLE		NYS DEPT OF TRANS STATE OF NY
207	Burling La.	New Rochelle			10570	
208	Lundy	Mount Kisco	Burling La. Lundy Ln	NEW ROCHELLE	10801	New York State Dept of Trans -
209	Hutchinson River	Pelham	Hutchinson River Pkwy	MOUNT KISCO	10549 10803	Village Of Mount Kisco
210	Hutchinson River	Pelham Manor		PELHAM		New York State
211	Wilmot Rd & Turner	New Rochelle	Hutchinson River Pkwy	PELHAM	10803	New York State -
212 31	Terrace Park		Wilmot Rd & Turner Dr	NEW ROCHELLE	10804	City Of New Rochelle -
213	THRUWAY Forest	New Rochelle Pelham Manor	31 Terrace Park Ln	NEW ROCHELLE	10805	Pelham Bay LLC -
214	Hutchinson River		THRUWAY Forest Rd	PELHAM	10803	New York State -
215	Hutchinson River	Pelham Manor	Hutchinson River Pkwy	PELHAM	10803	New York State -
216		Pelham Manor	Hutchinson River Pkwy	PELHAM	10803	New York State - East Hudson Pkwy
217 1	Stephenson Lex Ave-Smith	New Rochelle	Stephenson Blvd	NEW ROCHELLE	10801	New York State Of -
218	PKWY 1st St & 1St	Mount Kisco	1 Lex Ave-Smith Ave	MOUNT KISCO	10549	People of the State of NY
219	Central Park	Pelham	PKWY 1st St & 1St Ave	MOUNT VERNON	10553	New York State -
220	Central Park	Yonkers	Central Park Ave	YONKERS	10710	State of New York
220 221		Yonkers	Central Park Ave	YONKERS	10710	State Of New York
222	Sprain Brook Central Park	Yonkers	Sprain Brook Pkwy	YONKERS	10710	Westchester County
223	Central Park	Yonkers	Central Park Ave	YONKERS	10710	State Of New York
223 224		Yonkers	Central Park Ave	YONKERS	10710	State of New York
225	Arterial Arterial	Yonkers	Arterial	YONKERS	10710	State Of New York
226 226		Yonkers	Arterial	YONKERS	10710	State Of New York
	Central Park	Yonkers	Central Park Ave	YONKERS	10710	State Of New York
227 125	Grassy Sprain	Yonkers	125 Grassy Sprain Rd	YONKERS	10710	State Of New York
228 405	Tuckahoe	Yonkers	405 Tuckahoe Rd	YONKERS	10710	State Of New York
229	Arterial	Yonkers	Arterial	YONKERS	10703	State Of New York
230	Saw Mill River	Yonkers	Saw Mill River Pkwy	YONKERS	10703	Westchester County

		***************************************				
	um StreetName		e PropAddress	PropCity		o Liu i juliu juliu juliu juliu juliu juliu juliu juliu juliu juliu juliu juliu juliu juliu juliu juliu juliu j
231 232	Arterial	Yonkers	Arterial	BRONXVILLE	10708	State Of New York
	Arterial	Yonkers	Arterial	YONKERS	10710	State Of New York
233 234	Central Park	Yonkers	Central Park Ave	YONKERS	10710	State of New York
	Central Park	Yonkers	Central Park Ave	YONKERS	10710	State of New York
235	Central Park	Yonkers	Central Park Ave	YONKERS	10710	State Of New York
236	Bronx River	Yonkers	Bronx River Pkwy	YONKERS	10710	Westchester County
237	Arterial	Yonkers	Arterial	YONKERS	10710	State Of New York
238	Arterial	Yonkers	Arterial	YONKERS	10710	State Of New York
239	Central Park	Yonkers	Central Park Ave	YONKERS	10710	State Of New York
240	Arterial	Yonkers	Arterial	YONKERS	10703	State Of New York
241	Arterial	Yonkers	Arterial	BRONXVILLE	10708	State Of New York
242	Arterial	Yonkers	Arterial	YONKERS	10701	State Of New York
243	Arterial	Yonkers	Arterial	YONKERS	10704	State Of New York
244	Arterial	Yonkers	Arterial	YONKERS	10701	State Of New York
245	Arterial	Yonkers	Arterial	YONKERS	10701	State Of New York
246	Cross Cnty	Yonkers	Cross Cnty Pkwy	BRONXVILLE	10708	State Of New York
247 118	Warburton	Yonkers	118 Warburton Ave	YONKERS	10701	State Of New York
248	Arterial	Yonkers	Arterial	YONKERS	10701	State Of New York
249	Arterial	Yonkers	Arterial	YONKERS	10703	State Of New York
250	Old Croton	Yonkers	Old Croton Trl	YONKERS	10701	State Of New York
251	Arterial	Yonkers	Arterial	YONKERS	10704	State Of New York
252	Odell	Yonkers	Odell Pkwy	BRONXVILLE	10708	State Of New York
253	Arterial	Yonkers	Arterial	YONKERS	10704	State Of New York
254	Arterial	Yonkers	Arterial	YONKERS	10703	State Of New York
255 150	Riverdale	Yonkers	150 Riverdale Ave	YONKERS	10701	State Of New York
256	Arterial	Yonkers	Arterial	YONKERS	10703	State Of New York
257 319	Riverdale	Yonkers	319 Riverdale Ave	YONKERS	10705	State Of New York
258	Arterial	Yonkers	Arterial	YONKERS	10704	State Of New York
259	Old Croton	Yonkers	Old Croton Trl	YONKERS	10701	State Of New York
260 63	Yonkers	Yonkers	63 Yonkers Ave	YONKERS	10701	State Of New York
261	Arterial	Yonkers	Arterial	YONKERS	10703	State Of New York
262 287	Riverdale	Yonkers	287 Riverdale Ave	YONKERS	10705	State Of New York
263	Arterial	Yonkers	Arterial	YONKERS	10701	State Of New York
264	Arterial	Yonkers	Arterial	YONKERS	10704	State Of New York
265 389	Riverdale ·	Yonkers	389 Riverdale Ave	YONKERS	10705	State Of New York
266	Arterial	Yonkers	Arterial	YONKERS	10704	State Of New York
267	Arterial	Yonkers	Arterial	YONKERS	10701	State Of New York
268	Arterial	Yonkers	Arterial	YONKERS	10704	State Of New York
269 194	Riverdale	Yonkers	194 Riverdale Ave	YONKERS	10705	State Of New York
270	Nepperhan	Yonkers	Nepperhan Ave	YONKERS	10703	State Of New York
271 212	Riverdale	Yonkers	212 Riverdale Ave	YONKERS	10701	State Of New York
272	Arterial	Yonkers	Arterial	YONKERS	10703	State Of New York
273	Arterial	Yonkers	Arterial	YONKERS	10701	State Of New York
274	Arterial	Yonkers	Arterial	YONKERS	10704	State Of New York
275	Arterial	Yonkers	Arterial	YONKERS	10704	State Of New York

Count	um StreetName		PropAddress		W6222	
277	Arterial	Yonkers	Arterial	YONKERS	10704	p. GwnerName State Of New York
278 275	Riverdale	Yonkers	275 Riverdale Ave	YONKERS	10704	State Of New York
279 242	Riverdale	Yonkers	242 Riverdale Ave	YONKERS	10705	New York State
280	· Arterial	Yonkers	Arterial	YONKERS	10703	State Of New York
281	Arterial	Yonkers	Arterial	YONKERS	10704	State Of New York
282	Arterial	Yonkers	Arterial	YONKERS	10704	State Of New York
283	Arterial	Yonkers	Arterial	YONKERS	10704	State Of New York
284	Arterial	Yonkers	Arterial	YONKERS	10704	State Of New York
285	Arterial	Yonkers	Arterial	YONKERS	10704	State Of New York
286	Arterial	Yonkers	Arterial	YONKERS	10704	State Of New York
287	Arterial	Yonkers	Arterial	YONKERS	10704	State Of New York
288	Arterial	Yonkers	Arterial	YONKERS	10704	State Of New York
289	Arterial	Yonkers	Arterial	YONKERS	10710	State Of New York
290	Arterial	Yonkers	Arterial	BRONXVILLE	10708	State Of New York
291	Arterial	Yonkers	Arterial	BRONXVILLE	10708	State Of New York
292	Arterial	Yonkers	Arterial	BRONXVILLE	10708	State Of New York
293	Central Park	Yonkers	Central Park Ave	YONKERS	10710	State of New York
294	Central Park	Yonkers	Central Park Ave	YONKERS	10710	State Of New York
295	Central Park	Yonkers	Central Park Ave	YONKERS	10710	State Of New York
296	Arterial	Yonkers	Arterial	YONKERS	10710	State Of New York
297	Arterial	Yonkers	Arterial	YONKERS	10710	State Of New York
298	Arterial	Yonkers	Arterial	YONKERS	10710	State of New York
299	Central Park	Yonkers	Central Park Ave	YONKERS	10710	State Of New York
300	HUTCHINSON .	Mount Vernon	HUTCHINSON BLVD	PELHAM	10803	STATE OF NEW YORK
301	AUDUBON	Mount Vernon	AUDUBON AV	MOUNT VERNON	10552	STATE OF NEW YORK
302	PENNSYLVANIA	Mount Vernon	PENNSYLVANIA AV	MOUNT VERNON	10552	STATE OF NEW YORK
303	HAMILTON	Mount Vernon	HAMILTON AV	MOUNT VERNON	10552	STATE OF NEW YORK
304 31	BROAD	Mount Vernon	31 BROAD ST, W	MOUNT VERNON	10552	STATE OF NEW YORK
305	AUDUBON	Mount Vernon	AUDUBON AV	MOUNT VERNON	10552	STATE OF NEW YORK
306	SANDFORD	Mount Vernon	SANDFORD BLVD ,E	MOUNT VERNON	10550	STATE OF NEW YORK
307	HAMILTON	Mount Vernon	HAMILTON AV	MOUNT VERNON	10552	STATE OF NEW YORK
308	CALIFORNIA	Mount Vernon	CALIFORNIA RD	MOUNT VERNON	10552	STATE OF NEW YORK
309	BRADLEY	Mount Vernon	BRADLEY AV	MOUNT VERNON	10552	STATE OF NEW YORK
310	CALIFORNIA	Mount Vernon	CALIFORNIA RD	MOUNT VERNON	10552	STATE OF NEW YORK
311	CHAPPAQUA	Briarcliff Manor	CHAPPAQUA RD	BRIARCLIFF MANOR	10510	STATE OF NY
312	SAW MILL RIVER	Mount Pleasant	SAW MILL RIVER RD	HAWTHORNE	10532	STATE OF NY
313	BRADHURST	Mount Pleasant	BRADHURST AVE	HAWTHORNE	10532	STATE OF NY
314	OLD SAW MILL RIVER	Mount Pleasant	OLD SAW MILL RIVER RD	HAWTHORNE	10532	STATE OF NY
315	BRADHURST	Mount Pleasant	BRADHURST AVE	VALHALLA	10595	STATE OF NY
316	BROADWAY	Mount Pleasant	BROADWAY	BRIARCLIFF MANOR	10510	STATE OF NY
317 200	BRADHURST	Mount Pleasant	200 BRADHURST AVE	HAWTHORNE	10532	NYS DEPT OF TRANS
318	NEPERAN	Pleasantville	NEPERAN TERR	PLEASANTVILLE	10570	STATE OF NY
319	WASHINGTON	Pleasantville	WASHINGTON AVE	PLEASANTVILLE	10570	STATE OF NY
320		Eastchester		EASTCHESTER	10709	E HUDSON PARKWAY AUTH -
321	Ridge	Rye Brook	N Ridge St	PORT CHESTER	10573	State of New York - NYS Dept of Transport
322	The Serpentine	New Rochelle	The Serpentine	NEW ROCHELLE	10801	New York State Of -

Company of the second						
	im StreetName		PropAddress A PropAddress			OwnerName
323	Hutchinson River	Pelham Manor	Hutchinson River Pkwy	PELHAM	10803	New York State - East Hudson Pkwy
324	Weaver To Pinebrook	New Rochelle	Weaver To Pinebrook	NEW ROCHELLE	10804	New York State Of -
325	PKWY River	Pelham	PKWY River Ave	PELHAM	10803	New York State -
326	Rochelle Park To Portman	New Rochelle	Rochelle Park To Portman	NEW ROCHELLE	10801	New York State Of -
327	PKWY West Of River	Pelham	PKWY West Of River Ave	PELHAM	10803	New York State -
328	Thruway	Pelham Manor	Thruway	PELHAM	10803	New York State -
329	PKWY Pelhamdale	Pelham	PKWY Pelhamdale Ave	PELHAM	10803	New York State -
. 330	Hutchinson River	Pelham	Hutchinson River Pkwy	PELHAM	10803	New York State -
331 3593	OLD YORKTOWN	Yorktown	3593 OLD YORKTOWN RD.	YORKTOWN HEIGHTS	10598	STATE OF NEW YORK
332	Central Park	Yonkers	Central Park Ave	YONKERS	10710	State Of New York
333	Arterial	Yonkers	Arterial	YONKERS	10710	State Of New York
334	Arterial	Yonkers	Arterial	YONKERS	10710	State of New York
335	Arterial	Yonkers	Arterial	YONKERS	10710	State Of New York
` 336	Central Park	Yonkers	Central Park Ave	YONKERS	10710	State Of New York
337 1165	Arterial (Saw Mill River)	Yonkers	1165 Arterial (Saw Mill River) Rd	YONKERS	10710	State Of New York
338	Arterial	Yonkers	Arterial	YONKERS	10703	State Of New York
339	Arterial	Yonkers	Arterial	YONKERS	10710	State Of New York
340	Central Park	Yonkers	Central Park Ave	YONKERS	10710	State Of New York
341	Tuckahoe	Yonkers	Tuckahoe Rd	YONKERS	10710	State Of New York
342	Arterial	Yonkers	Arterial	YONKERS	10703	State Of New York
343	Central Park	Yonkers	Central Park Ave	YONKERS	10710	State of New York
344 88	Falcon	Yonkers	88 Falcon Rd	YONKERS	10701	State Of New York
345	Arterial ·	Yonkers	Arterial	YONKERS	10710	State Of New York
346	Arterial	Yonkers	Arterial	YÖNKERS	10710	State Of New York
347	Arterial	Yonkers	Arterial	YONKERS	10704	State Of New York
348	Arterial	Yonkers	Arterial	YONKERS	10704	State Of New York
349 63	Yonkers	Yonkers	63 Yonkers Ave	YONKERS	10701	State Of New York
350	Central Park	Yonkers	Central Park Ave	YONKERS	10710	State Of New York
351	Arterial	Yonkers	Arterial :	YONKERS	10703	State Of New York
352	Arterial	Yonkers	Arterial	YONKERS .	10703	State Of New York
353	Arterial	Yonkers	Arterial	YONKERS	10701	State Of New York
354	Arterial	Yonkers	Arterial	YONKERS	10703	State Of New York
355	Arterial	Yonkers	Arterial	YONKERS	10703	State Of New York
356	Old Croton	Yonkers	Old Croton Trl	YONKERS	10701	State Of New York
357	Arterial	Yonkers	Arterial	YONKERS	10701	State Of New York
358	Arterial	Yonkers	Arterial	YONKERS	10701	State Of New York
359	Arterial	Yonkers	Arterial	YONKERS	10703	State Of New York
360	Nepperhan	Yonkers	Nepperhan Ave	YONKERS	10701	State Of New York
361	Arterial	Yonkers	Arterial	YONKERS	10704	State Of New York
362	Arterial	Yonkers	Arterial	YONKERS	10703	State Of New York
363	Arterial	Yonkers	Arterial	YONKERS	10703	State Of New York
364	Cross Cnty	Yonkers	Cross Cnty Pkwy	YONKERS	10701	State Of New York
365	Arterial	Yonkers	Arterial	YONKERS	10703	State Of New York
366	Arterial	Yonkers	Arterial	YONKERS	10704	State Of New York
367	Arterial	Yonkers	Arterial	YONKERS	10703	State Of New York
368	Arterial	Yonkers	Arterial	YONKERS	10701	State Of New York

369	Im Street Name Cross Cnty					OwnerName Country Country Country Country Country Country Country Country Country Country Country Country Country Country Country Country Country Country Country Country Country Country Country Country Country Country Country Country Country Country Country Country Country Country Country Country Country Country Country Country Country Country Country Country Country Country Country Country Country Country Country Country Country Country Country Country Country Country Country Country Country Country Country Country Country Country Country Country Country Country Country Country Country Country Country Country Country Country Country Country Country Country Country Country Country Country Country Country Country Country Country Country Country Country Country Country Country Country Country Country Country Country Country Country Country Country Country Country Country Country Country Country Country Country Country Country Country Country Country Country Country Country Country Country Country Country Country Country Country Country Country Country Country Country Country Country Country Country Country Country Country Country Country Country Country Country Country Country Country Country Country Country Country Country Country Country Country Country Country Country Country Country Country Country Country Country Country Country Country Country Country Country Country Country Country Country Country Country Country Country Country Country Country Country Country Country Country Country Country Country Country Country Country Country Country Country Country Country Country Country Country Country Country Country Country Country Country Country Country Country Country Country Country Country Country Country Country Country Country Country Country Country Country Country Country Country Country Country Country Country Country Country Country Country Country Country Country Country Country Country Country Country Country Country Country Country Country Country Country Country Country Country Country Country Coun
370	Arterial	Yonkers Yonkers	Cross Cnty Pkwy Arterial	BRONXVILLE YONKERS	10708 10701	People Of The State Of New York
370 371	Arterial	Yonkers	Arterial	YONKERS	10701	State Of New York State Of New York
372	Arterial	Yonkers	Arterial	YONKERS	10704	State Of New York State Of New York
373 259	Riverdale	Yonkers	259 Riverdale Ave	YONKERS	10701	New York State
374	Arterial	Yonkers	Arterial	YONKERS	10705	State Of New York
375 321	Riverdale	Yonkers	321 Riverdale Ave	YONKERS	10701	State Of New York State Of New York
376	Arterial	Yonkers	Arterial	YONKERS	10705	State Of New York State Of New York
377	Cross Cnty	Yonkers	Cross Cnty Pkwy	YONKERS	10704	
378	Arterial	Yonkers	Arterial	YÖNKERS	10704	N.Y.S. Dot State Of New York
379	Arterial	Yonkers	Arterial	YONKERS	10701	State Of New York
380	Arterial	Yonkers	Arterial	YONKERS	10704	State Of New York State Of New York
381 198	Riverdale	Yonkers	198 Riverdale Ave	YONKERS	10701	New York State
382 371	Riverdale	Yonkers	371 Riverdale Ave	YONKERS	10705	State Of New York
383	Arterial	Yonkers	Arterial	YONKERS	10703	State Of New York State Of New York
384	Arterial	Yonkers	Arterial	YONKERS	10704	State Of New York State Of New York
385 331	Riverdale	Yonkers	331 Riverdale Ave	YONKERS	10704	
386 236	Riverdale	Yonkers	236 Riverdale Ave	YONKERS		New York State
387 170	Riverdale	Yonkers	170 Riverdale Ave	YONKERS	10705 10705	State Of New York New York State
388 270	Riverdale	Yonkers	270 Riverdale Ave	YONKERS	10705	State Of New York
389	Arterial	Yonkers	Arterial	YONKERS	10703	State Of New York
390	Arterial	Yonkers	Arterial	YONKERS	10704	State Of New York
391 345	Riverdale	Yonkers	345 Riverdale Ave	YONKERS	10704	State Of New York
392	Arterial	Yonkers	Arterial	YONKERS	10703	State Of New York
393	Yonkers	Yonkers	Yonkers Ave	YONKERS	10704	State Of New York
394 401	Riverdale	Yonkers	401 Riverdale Ave	YONKERS	10704	State Of New York
395	Arterial	Yonkers	Arterial	YONKERS	10703	State Of New York
396	Arterial	Yonkers	Arterial	YONKERS	10704	State Of New York
397	Arterial	Yonkers	Arterial	YONKERS	10704	State Of New York
398	Arterial	Yonkers	Arterial	BRONXVILLE	10704	State Of New York
399	Arterial	Yonkers	Arterial	BRONXVILLE	10708	State Of New York
400	Central Park	Yonkers	Central Park Ave	YONKERS	10710	State of New York
401	Arterial	Yonkers	Arterial	YONKERS	10710	State of New York
402	Arterial	Yonkers	Arterial	YONKERS	10710	State Of New York
403 5	HARDSCRABBLE	North Salem	5 HARDSCRABBLE RD	NORTH SALEM	10560	NYS DEPT TRANSPORTATION
404	POST	Scarsdale	POST RD	SCARSDALE	10583	STATE OF NEW YORK -
405	TACONIC STATE	Briarcliff Manor	TACONIC STATE PKWY	BRIARCLIFF MANOR	10500	STATE OF NY
406	Trailway	Ossining Town	Trailway	OSSINING	10562	Taconic State Park Comm -
407 1	Highland		1 North Highland Ave	OSSINING	10562	New York State Dept Of - Transportation
408	Highland		North Highland Ave	OSSINING	10562	New York State Dept Of - Transportation
409	Regional Office		Regional Office #8	OSSINING	10562	New York State DOT
410	NEW ROCHELLE	Mount Vernon	NEW ROCHELLE RD	MOUNT VERNON	10552	STATE OF NEW YORK
411	HARDING	Mount Vernon	HARDING PKY	MOUNT VERNON	10552	STATE OF NEW YORK
412	MAC QUESTEN	Mount Vernon	MAC QUESTEN PKY ,N	MOUNT VERNON	10552	STATE OF NEW YORK
413	HILLCREST	Mount Vernon	HILLCREST RD	MOUNT VERNON	10552	STATE OF NEW YORK
414	BROAD	Mount Vernon	BROAD ST ,W	MOUNT VERNON	10552	STATE OF NEW YORK
	2. (2/12	WOLL VOLUM	51.07.65 01 ,11	HOOM VEIMON	10002	OTATE OF NEW TORK

Cou		StreetName   StreetName					OwnerName # :
	415	PENNSYLVANIA .	Mount Vernon	PENNSYLVANIA AV	MOUNT VERNON	10552	STATE OF NEW YORK
	416 417	GRASSLANDS		GRASSLANDS RD	HAWTHORNE	10532	STATE OF NY
		BRONX RIVER		BRONX RIVER PARKWAY	VALHALLA	10595	NYS DEPT OF TRANS
	418	RTE 9	Mount Pleasant		PLEASANTVILLE	10570	STATE OF NY
	419	DEWITT	Bronxville	DEWITT AVE	BRONXVILLE	10708	TACONIC STATE PARK -
	420	TAXTER RD (ROCK AREA)	Greenburgh	TAXTER RD (ROCK AREA)	IRVINGTON	10533	PEOPLE OF THE STATE OF NY
	421 1700	PURCHASE	Harrison	1700 PURCHASE ST	PURCHASE	10577	STATE OF NEW YORK -
	422	HARRISON	Harrison	HARRISON AVE	HARRISON	10528	STATE OF NEW YORK -
	423	Hutchinson River	Pelham Manor	Hutchinson River Pkwy	PELHAM	10803	New York State -
	424	Hutchinson	New Rochelle	Hutchinson Riv	NEW ROCHELLE	10804	New York State Of -
	425 53	Lockwood	New Rochelle	53 Lockwood Ave	NEW ROCHELLE	10801	New York State Of -
	426	Lincoln	New Rochelle	Lincoln Ave	NEW ROCHELLE	10801	New York State Of -
	427	Main St To Kings	New Rochelle	Main St To Kings Hwy	NEW ROCHELLE	10801	New York State Of -
	428	Croton Lake	Mount Kisco	Croton Lake Rd	MOUNT KISCO	10549	NYS Dept of Transportation
	429	Wilmot	New Rochelle	Wilmot Rd	NEW ROCHELLE	10804	New York State Of -
	430	Wilmot To Kewanee	New Rochelle	Wilmot To Kewanee Rd	NEW ROCHELLE	10804	New York State Of -
	431	Garden St. To Manhattan	New Rochelle	Garden St. To Manhattan	NEW ROCHELLE	10801	New York State Of -
	432	Hutchinson River	Pelham Manor	Hutchinson River Pkwy	PELHAM	10803	New York State -
	433	Arterial	Yonkers	Arterial	YONKERS	10710	State of New York
	434	Arterial	Yonkers	Arterial	YONKERS	10710	State of New York
	435	Arterial	Yonkers	Arterial	YONKERS	10710	State of New York
	436	Arterial	Yonkers	Arterial	YONKERS	10710	State Of New York
	437 100	Tuckahoe	Yonkers	100 Tuckahoe Rd	YONKERS	10710	New York State
	438	Arterial	Yonkers	Arterial	YONKERS	10710	State of New York
	439	Central Park	Yonkers	Central Park Ave	YONKERS	10710	State Of New York
	440 77	Tuckahoe	Yonkers	77 Tuckahoe Rd	YONKERS	10710	New York State -Dot
	441	Arterial	Yonkers	Arterial	YONKERS	10710	State Of New York
	442	Central Park	Yonkers	Central Park Ave	YONKERS	10710	State of New York
	443	Central Park	Yonkers	Central Park Ave	YONKERS	10710	State Of New York
	444	Arterial	Yonkers	Arterial	YONKERS	10710	State Of New York
	445	Arterial	Yonkers	Arterial	YONKER\$	10710	State Of New York
	446	Arterial	Yonkers	Arterial	YONKERS	10703	State Of New York
	447	Central Park	Yonkers	Central Park Ave	YONKERS	10710	State of New York
	448	Central Park	Yonkers	Central Park Ave	YONKERS	10710	State Of New York
	449 21	Quincy	Yonkers	21 Quincy PI	YONKERS	10701 -	State Of New York
	450	Arterial	Yonkers	Arterial	YONKERS	10710	State Of New York
	451	Arterial	Yonkers	Arterial	BRONXVILLE	10708	State Of New York
	452 108	Herriot	Yonkers	108 Herriot St	YONKERS	10701	State Of New York
	453	Central Park	Yonkers	Central Park Ave	YONKERS	10710	State Of New York
	454	Arterial	Yonkers	Arterial	YONKERS	10703	State Of New York
	455	Arterial	Yonkers	Arterial	YONKERS	10703	State Of New York
	456	Cross Cnty	Yonkers	Cross Cnty Pkwy	BRONXVILLE	10708	State Of New York
	457	Arterial	Yonkers	Arterial	YONKERS	10701	State Of New York
	458	Arterial	Yonkers	Arterial	YONKERS	10701	State Of New York
	459	Arterial	Yonkers	Arterial	YONKERS	10701	State Of New York
*	460 213	Riverdale	Yonkers	213 Riverdale Ave	YONKERS	10705	State Of New York

			-			•
Count HouseN	um StreetName	MunName	PropAddress	PropGity	PropZi	p 등 및 기능을 기본 OwnerName, 등 기가 기가 기가 기가 기가 기가 기가 기가 기가 기가 기가 기가 기가
461	Arterial	Yonkers	Arterial	YONKERS	10703	State Of New York
462	Arterial	Yonkers	Arterial	YONKERS	10701	State Of New York
463	Arterial	Yonkers	Arterial	YONKERS	10704	State Of New York
464	Arterial	Yonkers	Arterial	YONKERS	10703	State Of New York
465	Arterial	Yonkers	Arterial	YONKERS	10704	State Of New York
466	Arterial	Yonkers	Arterial	YONKERS	10701	State Of New York
467	Arterial	Yonkers	Arterial	YONKERS	10703	State Of New York
468	Arterial	Yonkers	Arterial	YONKERS	10701	State Of New York
469	Arterial	Yonkers	Arterial	YONKERS	10703	State Of New York
470	Arterial	Yonkers	Arterial	YONKERS	10703	State Of New York
471	Arterial	Yonkers	Arterial	YONKER\$	10704	State Of New York
472	Cross Cnty	Yonkers	Cross Cnty Pkwy	BRONXVILLE	10708	State Of New York
473 862	Bronx River	Yonkers	862 Bronx River Rd	BRONXVILLE	10708	State Of New York
474 67	Vark	Yonkers	67 Vark St	YONKERS	10701	State Of New York
475	Arterial	Yonkers	Arterial	YONKERS	10704	State Of New York
476	Arterial	Yonkers	Arterial	YONKERS	10704	State Of New York
477	Arterial	Yonkers	Arterial	YONKERS	10704	State Of New York
478 224	Riverdale	Yonkers	224 Riverdale Ave	YONKERS	10705	State Of New York
479 363	Yonkers	Yonkers	363 Yonkers Ave	YONKERS	10701	State Of New York
480	Arterial	Yonkers	Arterial	YONKERS	10701	State Of New York
481	Nepperhan	Yonkers	Nepperhan Ave	YONKERS	10701	State Of New York
482	Arterial	Yonkers	Arterial	YONKERS	10704	State Of New York
483 293	Riverdale	Yonkers	293 Riverdale Ave	YONKERS	10705	State Of New York
484 137	Cross Cnty	Yonkers	137 Cross Cnty Pkwy	YONKERS	10704	State Of New York
485	Cross Cnty	Yonkers	Cross Cnty Pkwy	YONKERS	10704	State Of New York
486	Cross Cnty	Yonkers	Cross Cnty Pkwy	YONKERS	10704	State Of New York
487 327	Riverdale	Yonkers	327 Riverdale Ave	YONKERS	10705	State Of New York
488	Arterial	Yonkers	Arterial	YONKERS	10703	State Of New York
489	Arterial	Yonkers	Arterial	YONKERS	10704	State Of New York
490 216	Riverdale	Yonkers	216 Riverdale Ave	YONKERS	10704	State Of New York
491 325	Riverdale	Yonkers	325 Riverdale Ave	YONKERS	10705	New York State
492	Arterial	Yonkers	Arterial	YONKERS	10703	•
493	Arterial	Yonkers	Arterial	YONKERS		State Of New York
494	Yonkers	Yonkers	Yonkers Ave		10704	State Of New York
495 403	Riverdale	Yonkers	403 Riverdale Ave	YONKERS	10701	State of New York
496	Arterial			YONKERS	10705	New York State
497	Arterial	Yonkers	Arterial	YONKERS	10704	State Of New York
498		Yonkers	Arterial	YONKERS	10704	State Of New York
499	Arterial	Yonkers	Arterial	YONKERS	10710	State Of New York .
	Arterial	Yonkers	Arterial	YONKER\$	10710	State Of New York
500 501	Arterial	Yonkers	Arterial	YONKERS .	10710	State Of New York
501	Arterial	Yonkers	Arterial	YONKERS	10710	State of New York
502	Arterial	Yonkers	Arterial	YONKERS	10710	State of New York
503	Arterial	Yonkers	Arterial	YONKERS	10701	State Of New York
504 505	Arterial	Yonkers	Arterial	YONKERS	10701	State Of New York
505	TARRYTOWN	White Plains	TARRYTOWN RD	WHITE PLAINS	10606	PEOPLE OF THE STATE OF NY -
506	HEATHCOTE	Scarsdale	HEATHCOTE RD	SCARSDALE	10583	STATE OF NEW YORK -

507	um	Briarcliff Manor	The State of the State of the State of the State of the State of the State of the State of the State of the State of the State of the State of the State of the State of the State of the State of the State of the State of the State of the State of the State of the State of the State of the State of the State of the State of the State of the State of the State of the State of the State of the State of the State of the State of the State of the State of the State of the State of the State of the State of the State of the State of the State of the State of the State of the State of the State of the State of the State of the State of the State of the State of the State of the State of the State of the State of the State of the State of the State of the State of the State of the State of the State of the State of the State of the State of the State of the State of the State of the State of the State of the State of the State of the State of the State of the State of the State of the State of the State of the State of the State of the State of the State of the State of the State of the State of the State of the State of the State of the State of the State of the State of the State of the State of the State of the State of the State of the State of the State of the State of the State of the State of the State of the State of the State of the State of the State of the State of the State of the State of the State of the State of the State of the State of the State of the State of the State of the State of the State of the State of the State of the State of the State of the State of the State of the State of the State of the State of the State of the State of the State of the State of the State of the State of the State of the State of the State of the State of the State of the State of the State of the State of the State of the State of the State of the State of the State of the State of the State of the State of the State of the State of the State of the State of the State of the State of the State of the State of the S	BRIARCLIFF MANOR		OWNerName
507 508	HILLCREST	Mount Vernon	HILLCREST RD	MOUNT VERNON	10510 10552	STATE OF NEW YORK
509	WARWICK	Mount Vernon	WARWICK AV	MOUNT VERNON	10552	STATE OF NEW YORK STATE OF NEW YORK
510	EUCLID	Mount Vernon	EUCLID AV	MOUNT VERNON	10553	STATE OF NEW YORK
511	BATEMAN ·	Mount Vernon	BATEMAN PL	MOUNT VERNON	10552	STATE OF NEW YORK
512	HUTCHINSON	Mount Vernon	HUTCHINSON BLVD	PELHAM	10803	STATE OF NEW YORK
513	AUDUBON	Mount Vernon	AUDUBON AV	MOUNT VERNON	10552	STATE OF NEW YORK
514 ·	BRADHURST		BRADHURST AVE	HAWTHORNE	10532	STATE OF NEW TORK
515	SAW MILL RIVER		SAW MILL RIVER RD	PLEASANTVILLE	10532	STATE OF NY
516	TACONIC STATE		TACONIC STATE PKWY	PLEASANTVILLE	10570	STATE OF NY
517	PARKWAY	Bronxville	PARKWAY RD	BRONXVILLE	10708	TACONIC STATE PARK COMM
518	THRUWAY Grant	Pelham Manor	THRUWAY Grant Ave	PELHAM	10803	New York State -
519	Pinebrook Blvd. Rear	New Rochelle	Pinebrook Blvd. Rear	NEW ROCHELLE	10804	New York State Of -
520	Webster To Beechwood	New Rochelle	Webster To Beechwood Ave	NEW ROCHELLE	10801	New York State Of -
521 1	Lex Ave-Moore	Mount Kisco	1 Lex Ave-Moore Ave	MOUNT KISCO	10549	People of the State of NY
522	Central Park	Yonkers	Central Park Ave	YONKER\$	10710	State Of New York
523	Arterial	Yonkers	Arterial	YONKERS	10710	State of New York
524	Central Park	· Yonkers	Central Park Ave	YONKERS	10710	State of New York
525	Arterial	Yonkers	Arterial	YONKERS	10710	State of New York
526	Central Park	Yonkers	Central Park Ave	YONKERS	10710	State Of New York
527	Arterial	Yonkers	Arterial	YONKERS	10710	State Of New York
528 65	Tuckahoe	Yonkers	65 Tuckahoe Rd	YONKERS	10710	New York State
529	Central Park	Yonkers	Central Park Ave	YONKERS	10710	State of New York
530	Arterial	Yonkers	Arterial	BRONXVILLE	10708	State Of New York
531 80	Falcon	Yonkers	80 Falcon Rd	YONKERS	10701	State Of New York
532	Central Park	Yonkers	Central Park Ave	YONKERS	10710	State of New York
533	Arterial	Yonkers	Arterial	YONKERS	10710	State Of New York
534 54	Tuckahoe	Yonkers	54 Tuckahoe Rd	YONKERS	10710	N.Y.S. Dot
535	Central Park	Yonkers	Central Park Ave	YONKERS	10710	State Of New York
536	Arterial	Yonkers	Arterial	YONKERS	10701	State Of New York
537	Central Park	Yonkers	Central Park Ave	YONKERS	10710	State of New York
538	Arterial	Yonkers	Arterial	YONKERS	10710	State Of New York
539 99	Tuckahoe	Yonkers	99 Tuckahoe Rd	YONKERS	10710	New York State
540	Arterial	Yonkers	Arterial	YONKERS	10710	State of New York
541	Arterial	Yonkers	Arterial	YONKERS	10701	State Of New York
542	Arterial	Yonkers	Arterial	YONKERS	10710	State Of New York
543	Arterial	Yonkers	Arterial	YONKERS	10701	State Of New York
544	Arterial	Yonkers	Arterial	YONKERS	10701	State Of New York
545	Arterial	Yonkers	Arterial	YONKERS	10703	State Of New York
546 5	Crystal	Yonkers	5 Crystal PI	YONKERS	10701	New York State -D.o.t.
547 166	Riverdale	Yonkers	166 Riverdale Ave	YONKERS	10701	State Of New York
548	Arterial	Yonkers	Arterial	YONKERS	10701	State Of New York
549	Arterial	Yonkers	Arterial	YONKERS	10703	State Of New York
550	Arterial	Yonkers	Arterial	YONKERS	10710	State Of New York
551	Arterial	Yonkers	Arterial .	YONKERS	10703	State Of New York
552	Arterial	Yonkers	Arterial	YONKERS	10704	State Of New York

	im 📳 🧸 StreetName					ownerName
553	Old Croton	Yonkers	Old Croton Trl	YONKERS	10701	State Of New York
554 272	Nepperhań	Yonkers	272 Nepperhan Ave	YONKERS	10701	State Of New York
555	Arterial	Yonkers	Arterial	YONKERS	10701	State Of New York
556	Arterial	Yonkers	Arterial	YONKERS	10704	State Of New York
557 3	Archer	Yonkers	3 Archer St	YONKERS'	10701	New York State
558	Arterîal	Yonkers	Arterial	YONKERS	10701	State Of New York
559	Old Croton	Yonkers	Old Croton Trl	YONKERS	10701	State Of New York
560	Woodruff	Yonkers	Woodruff Ave	BRONXVILLE	10708	State Of New York
561	Arterial	Yonkers	Arterial	YONKERS	10703	State Of New York
562	Arterial	Yonkers	Arterial	YONKER\$	10701	State Of New York
563 224	Riverdale	Yonkers	224 Riverdale Ave	YONKERS	10705	State Of New York
564 202	Riverdale	Yonkers	202 Riverdale Ave	YONKER\$	10705	State Of New York
565	Cross Cnty	Yonkers	Cross Cnty Pkwy	BRONXVILLE	10708	State Of New York
566	Cross Cnty	Yonkers	Cross Cnty Pkwy	BRONXVILLE	10708	State Of New York
567	Arterial	Yonkers	Arterial	YONKERS	10704	State Of New York
568	Arterial	Yonkers	Arterial	YONKERS	10703	State Of New York
569	Arterial	Yonkers	Arterial	YONKERS	10701	State Of New York
570	Arterial	Yonkers	Arterial	YONKERS	10704	State Of New York
571	Arterial	Yonkers	Arterial	YONKERS	10701	State Of New York
572 122	Warburton	Yonkers	122 Warburton Ave	YONKERS	10701	State Of New York
573 174	Riverdale	Yonkers	174 Riverdale Ave	YONKERS	10705	State Of New York
574	Arterial	Yonkers	Arterial	YONKERS	10701	State Of New York
575	Arterial	Yonkers	Arterial	YONKERS	10701	State Of New York
576	Yonkers	Yonkers	Yonkers Ave	YONKERS	10701	State Of New York
577	Arterial	Yonkers	Arterial	YONKERS	10701	State Of New York
578	Arterial	Yonkers	Arterial	YONKERS	10704	State Of New York
579	Arterial	Yonkers	Arterial	YONKERS	10704	State Of New York
580	Arterial -	Yonkers	Arterial	YONKERS	10704	State Of New York
581	Arterial	Yonkers	Arterial	YONKERS	10704	State Of New York
582	Arterial	Yonkers	Arterial	YONKERS	10704	State Of New York
583	Arterial	Yonkers	Arterial	YONKERS	10704	State Of New York
584	Arterial	Yonkers	Arterial	YONKERS	10704	State Of New York
585 238	Riverdale	Yonkers	238 Riverdale Ave	YONKERS	10704	New York State
586	Arterial	Yonkers	Arterial	YONKERS	10703	State Of New York
587	Arterial	Yonkers	Arterial	YONKERS	10704	State Of New York
588	Arterial	Yonkers	Arterial	YONKERS	10704	State Of New York
589 339	Riverdale	Yonkers	339 Riverdale Ave	YONKERS	10704	State Of New York
590 391	Riverdale	Yonkers	391 Riverdale Ave	YONKERS	10705	State Of New York
591 1019	Yonkers	Yonkers	1019 Yonkers Ave	YONKERS	10705	
592	Arterial					State Of New York
592 593	Arterial	Yonkers	Arterial	YONKERS	10704	State Of New York
594		Yonkers	Arterial	YONKERS	10710	State Of New York
	Arterial	Yonkers	Arterial	BRONXVILLE	10708	State Of New York
595 506	Arterial	Yonkers	Arterial	YONKERS	10704	State Of New York
596 597	Cross Cnty	Yonkers	Cross Cnty Pkwy	YONKERS	10704	State Of New York
-	Arterial	Yonkers	Arterial	YONKERS	10710	State Of New York
598	Central Park ·	Yonkers	Central Park Ave	YONKERS	10710	State of New York

Gou		StreetName					OwnerName
	599	Arterial	Yonkers	Arterial	YONKERS	10710	State of New York
	600	Central Park	Yonkers	Central Park Ave	YONKERS	10710	State Of New York
	601	Arterial	Yonkers	Arterial	YONKERS	10710	State of New York
	602	Central Park	Yonkers	Central Park Ave	YONKERS	10710	State of New York
	603	Arterial	Yonkers	Arterial	YONKERS	10701	State Of New York
	604	Arterial	Yonkers	Arterial	YONKERS	10701	State Of New York
	605	Arterial	Yonkers	Arterial	YONKERS	10701	State Of New York
	606		North Salem		PURDYS	10578	NYS DEPT TRANSPORTATION
	607	NE	Rye City	NE THRUWAY	RYE	10580	ST NY THRUWAY AUTHORITY
	608	HUTCHINSON	Mount Vernon	HUTCHINSON BLVD	MOUNT VERNON	10552	STATE OF NEW YORK
	609	BRADFORD	Mount Vernon	BRADFORD RD	PELHAM	10803	STATE OF NEW YORK
-	610	SHERMAN	Mount Vernon	SHERMAN AV	MOUNT VERNON	10552	STATE OF NEW YORK
•	611	SAW MILL RIVER	Mount Pleasant	SAW MILL RIVER RD	PLEASANTVILLE	10570	STATE OF NY
	612	SAW MILL RIVER	Mount Pleasant	SAW MILL RIVER RD	PLEASANTVILLE	10570	STATE OF NY TACONIC STATE
	613	SAW MILL RIVER	Mount Pleasant	SAW MILL RIVER RD	HAWTHORNE	10532	STATE OF NY
	614	TACONIC STATE	Mount Pleasant	TACONIC STATE PKWY	PLEASANTVILLE	10570	STATE OF NY
	615	TACONIC STATE	Mount Pleasant	TACONIC STATE PKWY	BRIARCLIFF MANOR	10510	STATE OF NY
	616	NEPERAN	Pleasantville	NEPERAN TERR	PLEASANTVILLE	10570	STATE OF NY
	617	MANHATTAN AVE (WIRE EASE)	Greenburgh	MANHATTAN AVE (WIRE EASE)	WHITE PLAINS	10603	PEOPLE OF THE STATE OF NY
	618 1777	PURCHASE	Harrison	1777 PURCHASE ST	PURCHASE	10577	STATE OF NEW YORK -
	619	BOWMAN	Harrison	BOWMAN AVE	RYE	10580	STATE OF NEW YORK -
	620	Potter Ave & Portman	New Rochelle	Potter Ave & Portman Rd	NEW ROCHELLE	10801	New York State Of -
	621 1	Lex Ave-Moore	Mount Kisco	1 Lex Ave-Moore Ave	MOUNT KISCO	10549	People Of The State of NY
	622	Portman To Mam	New Rochelle	Portman To Mam	NEW ROCHELLE	10801	New York State Of -
	623 1	Lex Ave-Smith	Mount Kisco	1 Lex Ave-Smith Ave	MOUNT KISCO	10549	People of the State of NY
	624	Parkway	Pelham	Parkway	PELHAM	10803	New York State -
	625	Chestnut	Pelham	Chestnut Ave	PELHAM	10803	New York State -
	626	Hutchinson	New Rochelle	Hutchinson Riv	NEW ROCHELLE	10804	New York State Of -
	627	Hutchinson	New Rochelle	Hutchinson Riv	NEW ROCHELLE	10804	New York State Of -
	628	North Ave & Mill	New Rochelle	North Ave & Mill Rd	NEW ROCHELLE	10804	New York State Of -
	629	RTE 6	Somers	RTE 6	YORKTOWN HEIGHTS	10598	NEW YORK STATE
	630	Brundage Ridge	Bedford	Brundage Ridge Rd	BEDFORD	10506	Town Of Bedford
	631	Arterial	Yonkers	Arterial	YONKERS	10710	State Of New York
	632	Arterial	Yonkers	Arterial	YONKERS	10710	State Of New York
	633	Arterial	Yonkers	Arterial	YONKERS	10710	State Of New York
	634	Arterial	Yonkers	Arterial	YONKERS	10710	State Of New York - Arterial
	635	Central Park	Yonkers	Central Park Ave	YONKERS	10710	State Of New York
	636	Arterial	Yonkers	Arterial	YONKERS .	10710	State Of New York
	637	Arterial	Yonkers	Arterial	YONKERS	10710	State Of New York
	638	Arterial	Yonkers	Arterial	YONKERS	10710	State Of New York
	639	Arterial	Yonkers	Arterial	BRONXVILLE	10708	State Of New York
	640	Central Park	Yonkers	Central Park Ave	BRONXVILLE	10708	State Of New York
	641	Arterial	Yonkers	Arterial	YONKERS	10703	State Of New York
	642	Arterial	Yonkers	Arterial	YONKERS	10703	State Of New York
	643	Arterial	Yonkers	Arterial	YONKERS	10701	State Of New York
	644	Arterial	Yonkers	Arterial	YONKERS	10701	State Of New York
	, , , , , , , , , , , , , , , , , , ,	Autora	IOIINGIS	Alterial	IONNERS	10/03	State Of New York

Car					D		OwnerName
COU	645	Arterial	Yonkers	Arterial	YONKERS		
	646 65	Moquette	Yonkers	65 Moquette Row	YONKERS	10710 10703	State Of New York
	647 154	Tuckahoe	Yonkers	154 Tuckahoe Rd	YONKERS	10703	State Of New York N.Y.S. Dot
	648 .	Arterial	Yonkers	Arterial	YONKERS	10701	
	649	Arterial	Yonkers	Arterial .	YONKERS	10701	State Of New York State Of New York
	650	Arterial	Yonkers	Arterial			
	651	Arterial	Yonkers	Arterial	YONKERS YONKERS	10703	State Of New York
	652	Arterial	Yonkers	Arterial	YONKERS	10701	State Of New York
	653	Odeli	Yonkers			10703	State Of New York
•	654	Arterial	Yonkers	Odell Pkwy Arterial	BRONXVILLE YONKERS	10708	State Of New York
	655	Arterial	Yonkers	Arterial	YONKERS	10701	State Of New York
	656	Old Croton	Yonkers	Old Croton Trl	YONKERS	10704	State Of New York
	657 234	Riverdale		234 Riverdale Ave		10701	State Of New York
	658	Arterial ´	Yonkers		YONKERS	10705	State Of New York
	659	Yonkers	Yonkers	Arterial	YONKERS	10701	State Of New York
	660		Yonkers	Yonkers Ave	YONKERS	10704	State Of New York
	661	Arterial	Yonkers	Arterial	YONKERS	10703	State Of New York
	662	Arterial Arterial	Yonkers	Arterial	YONKERS	10701	State Of New York
			Yonkers	Arterial	YONKERS	10701	State Of New York
	663	Old Croton	Yonkers	Old Croton Trl	YONKERS	10705	State Of New York
	664	Arterial	Yonkers	Arterial	YONKERS	10704	State Of New York
	665	Yonkers	Yonkers	Yonkers Ave	YONKERS	10704	State Of New York
	666	Arterial	Yonkers	Arterial	YONKERS	10703	State Of New York
	667	Cross Cnty	Yonkers	Cross Cnty Pkwy	BRONXVILLE	10708	State Of New York
	668	Arterial	Yonkers	Arterial	YONKERS	10704	State Of New York
1	669	Cross Cnty	Yonkers	Cross Cnty Pkwy	BRONXVILLE	10708	People Of The State Of New York
	670 226	Riverdale	Yonkers	226 Riverdale Ave	YONKERS	10705	State Of New York
	671	Arterial	Yonkers	Arterial	YONKERS	10704	State Of New York
	672	Arterial	Yonkers	Arterial	YONKERS	10704	State Of New York
	673	Arterial	Yonkers	Arterial	YONKERS	10701	State Of New York
	674 337	Riverdale	Yonkers	337 Riverdale Ave	YONKERS	10705	State Of New York
	675	Yonkers	Yonkers	Yonkers Ave	YONKERS	10701	State of New York
	676	Nepperhan	Yonkers	Nepperhan Ave	YONKERS	10701	State Of New York
•	677	Cross Cnty	Yonkers	Cross Cnty Pkwy	YONKERS	10704	State Of New York
	678 247	Riverdale	Yonkers	247 Riverdale Ave	YONKER\$	10705	State Of New York
	679	Old Croton	Yonkers	Old Croton Trl	YONKER\$	10705	State Of New York
	680 269	Riverdale	Yonkers	269 Riverdale Ave	YONKERS	10705	State Of New York
	681	Arterial	Yonkers	Arterial	YONKERS	10704	State Of New York
	682	Arterial	Yonkers	Arterial	YÖNKERS	10704	State Of New York
	683 249	Riverdale	Yonkers	249 Riverdale Ave	YONKERS	10705	State Of New York
	684	Arterial	Yonkers	Arterial	YONKERS	10704	State Of New York
	685 239	Riverdale	Yonkers	239 Riverdale Ave	YONKERS	10705	State Of New York
	686 267	Riverdale	Yonkers	267 Riverdale Ave	YONKERS	10705	New York State
	687	Arterial	Yonkers	Arterial	YONKER\$	10704	State Of New York
	688 387	Riverdale	Yonkers	387 Riverdale Ave	YONKERS	10705	State Of New York
	689	Yonkers	Yonkers	Yonkers Ave	YONKERS	10704	State Of Ny
	690 395	Riverdale	Yonkers	395 Riverdale Ave	YONKERS	10705	New York State

						Mary Marketine	
		StreetHame : East 1					out the late OwnerName many company of
_	91 373	Riverdale	Yonkers	373 Riverdale Ave	YONKERS	10705	State Of New York
	92	Arterial	Yonkers	Arterial	YONKERS	10704	State Of New York
	93	Arterial	Yonkers	Arterial	YONKERS	10704	State Of New York
	94	Arterial	Yonkers	Arterial	YONKERS	10710	State Of New York
	95	Arterial	Yonkers	Arterial '	BRONXVILLE	10708	State Of New York
		Cross Cnty	Yonkers	Cross Cnty Pkwy	YONKERS	10704	State Of New York
	97	Central Park	Yonkers	Central Park Ave	YONKERS	10710	State Of New York
	98	Arterial	Yonkers	Arterial	YONKERS	10701	State Of New York
	99	Arterial	Yonkers	Arterial	YONKERS	10701	State Of New York
	00	NE	Rye City	NE THRUWAY	RYE	10580	ST NY THRUWAY AUTHORITY
	01	TARRYTOWN	White Plains	TARRYTOWN RD	WHITE PLAINS	10606	PEOPLE OF THE STATE OF NY -
	02		Briarcliff Manor		BRIARCLIFF MANOR	10510	STATE OF NY
		TAMERTON	Mount Vernon	TAMERTON ST	MOUNT VERNON	10552	STATE OF NEW YORK
7	04	BROOKSIDE	Mount Vernon	BROOKSIDE AV	MOUNT VERNON	10553	STATE OF NEW YORK
7	05	PELHAMDALE	Mount Vernon	PELHAMDALE AV	MOUNT VERNON	10553	STATE OF NEW YORK
7	06 369	COLUMBUS	Mount Vernon	369 COLUMBUS AV ,N	MOUNT VERNON	10552	STATE OF NEW YORK
7	07	LINCOLN	Mount Vernon	LINCOLN AV ,E	MOUNT VERNON	10553	COUNTY OF WESTCHESTER
7	08	BRADLEY	Mount Vernon .	BRADLEY AV	MOUNT VERNON	10552	STATE OF NEW YORK
	09	HUTCHINSON	Mount Vernon	HUTCHINSON BLVD	MOUNT VERNON	10552	STATE OF NEW YORK
	10	AUDUBON	Mount Vernon	AUDUBON AV	MOUNT VERNON	10552	STATE OF NEW YORK
	11	AUDUBON	Mount Vernon	AUDUBON AV	MOUNT VERNON	10552	STATE OF NEW YORK
7	12	PLEASANTVILLE	Briarcliff Manor	PLEASANTVILLE RD	BRIARCLIFF MANOR	10510	STATE OF NY
	13	SAW MILL RIVER	Mount Pleasant	SAW MILL RIVER RD	HAWTHORNE	10532	STATE OF NY
	14	TACONIC STATE	Mount Pleasant	TACONIC STATE PKWY	PLEASANTVILLE	10570	STATE OF NY
	15	BROADWAY	Mount Pleasant	BROADWAY	TARRYTOWN	10591	STATE OF NY
	16	NY CENTRAL RR	Pleasantville	NY CENTRAL RR	PLEASANTVILLE	10570	STATE OF NY
7	17	The	New Rochelle	The Court	NEW ROCHELLE	10801	New York State Of -
	18	PKWY 1st St & 1St	Pelham	PKWY 1st St & 1St Ave	PELHAM	10803	New York State
	19	Flandreau & Argyll	New Rochelle	Flandreau & Argyll Ave	NEW ROCHELLE	10804	Westchester County Of -
	20	PKWY 1st	Pelham	PKWY 1st Ave	PELHAM	10803	New York State -
7:	21	PKWY West Of First	Pelham	PKWY West Of First Ave	MOUNT VERNON	10553	New York State -
7:	22	North	New Rochelle	North Ave	NEW ROCHELLE	10801	New York State Of -
	23 139	Tuckahoe	Yonkers	139 Tuckahoe Rd	YONKERS	10710	New York State
7:	24	Arterial	Yonkers	Arterial	YONKERS	10710	State of New York
7	25	Central Park	Yonkers	Central Park Ave	YONKERS	10710	State Of New York
7:	26	Arterial	Yonkers	Arterial	BRONXVILLE	10708	State Of New York
7	27	Arterial -	Yonkers	Arterial	YONKERS	10701	State Of New York
. 7	28	Central Park	Yonkers	Central Park Ave	YONKERS	10710	State of New York
7:	29 141	Tuckahoe	Yonkers	141 Tuckahoe Rd	YONKERS	10710	New York State
7	30	Central Park	Yonkers	Central Park Ave	YONKERS	10710	State Of New York
	31	Arterial	Yonkers	Arterial	YONKERS	10703	State Of New York
7	32 101	Tuckahoe	Yonkers	101 Tuckahoe Rd	YONKERS	10710	New York State
7.	33	Arterial	Yonkers	Arterial	YONKERS	10710	State Of New York
7.	34	Arterial	Yonkers	Arterial	YONKERS	10701	State Of New York
7	35	Arterial	Yonkers	Arterial	YONKERS	10703	State Of New York
7	36	Arterial	Yonkers	Arterial	YONKERS	10703	State Of New York

Count	ium Circoitem	a Maria Maria Maria	Down Addresse	Percentage	DEXESTI	OwnerName
737 142	Tuckahoe	Yonkers	142 Tuckahoe Rd	YONKERS	10710	New York State - D.o.t.
738	Arterial	Yonkers	Arterial	YONKERS	10704	State Of New York
739	Bryn Mawr	Yonkers	Bryn Mawr Pkwy	BRONXVILLE	10704	State Of New York
740	Arterial	Yonkers	Arterial	YONKERS	10710	State Of New York
741	Arterial	Yonkers	Arterial	YONKERS	10710	State Of New York
742	Arterial	Yonkers	Arterial	YONKERS	10701	State Of New York
743	Palmer	Yonkers	Palmer Rd	YONKERS	10703	State Of New York
744	Arterial	Yonkers	Arterial	YONKERS	10701	State Of New York
745	Cross Cnty	Yonkers	Cross Cnty Pkwy	BRONXVILLE	10704	State Of New York
746	Arterial	Yonkers	Arterial .	YONKERS	10703	State Of New York
747	Arterial	Yonkers	Arterial	YONKERS	10703	State Of New York
748	Arterial	Yonkers	Arterial	YONKERS	10704	State Of New York
749	Arterial	Yonkers	Arterial	YONKERS	10701	
750	Arterial	Yonkers	Arterial	YONKERS		State Of New York
750 751	Arterial	Yonkers	Arterial	YONKERS	10701	State Of New York
751 752	Arterial	Yonkers	Arterial	YONKERS	10701 10701	State Of New York State Of New York
752 753	Arterial	Yonkers	Arterial	YONKERS	10701	State Of New York
753 754	Arterial	Yonkers	Arterial	YONKERS	10703	
755 755	Arterial	Yonkers	Arterial	YONKERS	10701	State Of New York
756	Arterial	Yonkers	Arterial	YONKERS	10703	State Of New York State Of New York
757	Arterial	Yonkers	Arterial	YONKERS	10703	
758	Arterial	Yonkers	Arterial	YONKERS	10704	State Of New York State Of New York
759	Arterial	Yonkers	Arterial	YONKERS	10703	State Of New York
760	Arterial	Yonkers	Arterial	YONKERS	10703	State Of New York
761	Arterial	Yonkers	Arterial	YONKERS	10701	State Of New York
762	Arterial	Yonkers	Arterial	YONKERS	10701	State Of New York
763	Arterial	Yonkers	Arterial	YONKERS	10704	State Of New York
764 255	Riverdale	Yonkers	255 Riverdale Ave	YONKERS	10701	State Of New York
765	Arterial	Yonkers	Arterial	YONKERS	10703	State Of New York
766	Arterial	Yonkers	Arterial	YONKERS ·	10704	State Of New York
767	Arterial	Yonkers	Arterial	YONKERS	10701	State Of New York
768	Arterial	Yonkers	Arterial	YONKERS	10701	State Of New York
769	Cross Cnty	Yonkers	Cross Cnty Pkwy	YONKERS	. 10701	State Of New York
770	Nepperhan	Yonkers	Nepperhan Ave	YONKERS	10704	State Of New York
771	Arterial	Yonkers	Arterial	YONKERS	10701	State Of New York
772 208	Riverdale	Yonkers	208 Riverdale Ave	YONKERS	10704	New York State
773	Arterial	Yonkers	Arterial	YONKERS	10703	State Of New York
774 309	Riverdale	Yonkers	309 Riverdale Ave			
775 210	Riverdale	Yonkers	210 Riverdale Ave	YONKERS YONKERS	10705 10705	State Of New York
776 214	Riverdale	Yonkers	214 Riverdale Ave			State Of New York
770 214	Arterial	Yonkers	Arterial	YONKERS YONKERS	10705	State Of New York
778 289	Riverdale	Yonkers	Arterial 289 Riverdale Ave		10704	State Of New York
776 269 779	Arterial			YONKERS	10705	State Of New York
779 780		Yonkers	Arterial	YONKERS	10704	State Of New York
781 353	Arterial Riverdale	Yonkers	Arterial	YONKERS	10704	State Of New York
781 353 782		Yonkers	353 Riverdale Ave	YONKERS	10705	State Of New York
102	Arterial	Yonkers	Arterial	YONKERS	10704	State Of New York

Count	HouseNum	StreetName L	MunName	PropAddress	PropCity	PronZir	OwnerName
	83	Yonkers	Yonkers	Yonkers Ave	YONKERS	10704	State Of Nv
7	84	Arterial	Yonkers	Arterial	YONKERS	10704	State Of New York
7	85	Arterial	Yonkers	Arterial	YONKERS	10704	State Of New York
7	86	Arterial	Yonkers	Arterial	BRONXVILLE	10708	State Of New York
78	87	Arterial	Yonkers	Arterial	YONKERS	10710	State of New York
78	88	Arterial	Yonkers	Arterial	YONKERS	10710	State of New York
7	89	Central Park	Yonkers	Central Park Ave	YONKERS	10710	State of New York
7:	90	Arterial	Yonkers	Arterial	YONKERS	10701	State Of New York
	91	Central Park	Yonkers	Central Park Ave	YONKERS	10710	State Of New York
	92	NE	Rye City	NE THRUWAY	RYE	10580	N Y THRUWAY & EXPRESSWAY
	93	BANK	White Plains	BANK ST	WHITE PLAINS	10606	PEOPLE OF THE STATE OF NY -
	94	HUTCHINSON	Mount Vernon	HUTCHINSON BLVD	PELHAM	10803	STATE OF NEW YORK
7	95	RICH	Mount Vernon	RICH AV	MOUNT VERNON	10552	STATE OF NEW YORK
	96	WESTCHESTER	Mount Vernon	WESTCHESTER AV	MOUNT VERNON	10552	STATE OF NEW YORK
	97.	CALIFORNIA	Mount Vernon	CALIFORNIA RD	BRONXVILLE	10708	STATE OF NEW YORK
	98	BRADFORD	Mount Vernon	BRADFORD RD	MOUNT VERNON	10553	STATE OF NEW YORK
	99	LINCOLN	Mount Vernon	LINCOLN AV ,E	MOUNT VERNON	10553	STATE OF NEW YORK
	00	PLEASANTVILLE	Briarcliff Manor	PLEASANTVILLE RD	BRIARCLIFF MANOR	10510	STATE OF NY
	01	RTE 117	Mount Pleasant	RTE 117	TARRYTOWN	10591	STATE OF NY
	02	SPRAIN BROOK	Mount Pleasant	SPRAIN BROOK PKWY	HAWTHORNE	10532	STATE OF NY
	03	SAW MILL RIVER	Mount Pleasant	SAW MILL RIVER RD	PLEASANTVILLE	10570	STATE OF NY
	04	BEDFORD	Mount Pleasant	BEDFORD RD	PLEASANTVILLE	10570	STATE OF NY
	05	BEDFORD	Mount Pleasant		BRIARCLIFF MANOR	10510	STATE OF NY
	06	TACONIC STATE		TACONIC STATE PKWY	BRIARCLIFF MANOR	10510	STATE OF NY
	07	TACONIC STATE		TACONIC STATE PKWY	PLEASANTVILLE	10570	STATE OF NY
	08	VANDERBILT	Pleasantville	VANDERBILT AVE	PLEASANTVILLE	10570	STATE OF NY
	09	NY CENTRAL RR	Pleasantville	NY CENTRAL RR	PLEASANTVILLE	10570	STATE OF NY
	10	NY CENTRAL RR	Pleasantville	NY CENTRAL RR	PLEASANTVILLE	10570	STATE OF NY .
	11	DEWITT	Bronxville	DEWITT AVE	BRONXVILLE	10708	TACONIC PARK STATE COMM
	12	North Ave & Garden	New Rochelle	North Ave & Garden St	NEW ROCHELLE	10801	New York State Of -
	13	Lemke	New Rochelle	Lemke PI	NEW ROCHELLE	10801	New York State Of -
	14	Division St To	New Rochelle	Division St To Cres	NEW ROCHELLE	10801	New York State Of -
	15	Croton Lake	Mount Kisco	Croton Lake Rd	MOUNT KISCO	10549	NYS Dept of Transportation
	16 1	Lex Ave-Columbus	Mount Kisco	1 Lex Ave-Columbus Ave	MOUNT KISCO	10549	People Of The State of NY
8	17	Division St To North	New Rochelle	Division St To North Ave	NEW ROCHELLE	10801	State Of New York -

### Exhibit "M"

The population of the County which will bear the costs of the improvements is 967,506.

