RESOLUTION NO. 2023 - ____

WHEREAS, there is pending before this Honorable Board an Act to authorize the County to modify the Saw Mill Valley Sanitary Sewer District (the "District") by removing four (4) parcels of property from the District, two of which are located in the Town of Mt. Pleasant and two (2) of which are located in the Town of New Castle, which parcels are not currently connected to the County sewer system; and

WHEREAS, this Honorable Board has determined that the proposed removal would constitute an action under Article 8 of the Environmental Conservation Law, known as the State Environmental Quality Review Act ("SEQR"); and

WHEREAS, pursuant to SEQR and its implementing regulations (6 NYCRR Part 617), this project is classified as an "Unlisted" action, which requires this Honorable Board to make a determination as to whether the proposed action will have a significant impact on the environment; and

WHEREAS, the County of Westchester is the only involved agency for this action and, therefore, is assuming the role of Lead Agency; and

WHEREAS, in accordance with SEQR and its implementing regulations, a Short Environmental Assessment Form has been prepared to assist this Honorable Board in its environmental assessment of this proposed action; and

WHEREAS, this Honorable Board has carefully considered the proposed action and has reviewed the attached Short Environmental Assessment Form and the criteria set forth in Section 617.7 of the implementing regulations and has identified the relevant areas of environmental concern, as described in the attached Short Environmental Assessment Form, to determine if this proposed action will have a significant adverse impact on the environment.

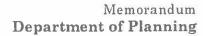
NOW, THEREFORE, be it resolved by the County Board of Legislators of the County of Westchester, State of New York, as follows:

RESOLVED, that based upon this Honorable Board's review of the Short Environmental Assessment Form and the reasons set forth therein, this Board finds that

there will be no significant adverse impact on the environment from the removal of the four (4) parcels of property from the Saw Mill Valley Sanitary Sewer District; and be it further

RESOLVED, the Clerk of the Board of Legislators is authorized and directed to sign the Determination of Significance in the Short Environmental Assessment Form, which is attached and made a part hereof, as responsible officer in Lead Agency; to issue this "Negative Declaration" on behalf of this Board in satisfaction of SEQRA; and to immediately transmit same to the Commissioner of Planning to be filed, published and made available pursuant to the requirements of Part 617 of 6 NYCRR; and be it further

RESOLVED, that this Resolution shall take effect immediately.





TO:

Vincent Kopicki, P.E., Commissioner

Department of Environmental Facilities

FROM:

David S. Kvinge, AICP, RLA, CFM

Assistant Commissioner

DATE:

January 13, 2023

SUBJECT:

STATE ENVIRONMENTAL QUALITY REVIEW FOR MODIFICATION

OF THE SAW MILL SANITATRY SEWER DISTRICT TO REMOVE 4 PARCELS – TOWNS OF MOUNT PLEASANT AND NEW CASTLE

In response to your request for an environmental review of the above referenced action, the Planning Department has prepared the attached documentation.

The proposed removal of four parcels—1 Bristol Place and 146 Hardscrabble Road in the Town of Mount Pleasant and 42 Pond Hill Road and 63 Brevoort Road in the Town of New Castle—from the County's Saw Mill Valley Sanitary Sewer District has been classified as an Unlisted action pursuant to the State Environmental Quality Review Act and its implementing regulations, 6 NYCRR Part 617 (SEQR). A Short Environmental Assessment Form has been prepared for consideration by the Board of Legislators.

Please contact me if you require any additional information regarding these documents.

DSK/cnm

Att.

cc:

Joan McDonald, Director of Operations

Andrew Ferris, Chief of Staff

Paula Friedman, Assistant to the County Executive

Norma Drummond, Commissioner

Marian Pompa, Director of Maintenance, Dept. of Environmental Facilities

C.J. Gelardo, Associate Engineer, Dept. of Environmental Facilities

Jeffrey Goldman, Senior Assistant County Attorney

Claudia Maxwell, Associate Environmental Planner

617.20 Appendix B Short Environmental Assessment Form

Instructions for Completing

Part 1 - Project Information. The applicant or project sponsor is responsible for the completion of Part 1. Responses become part of the application for approval or funding, are subject to public review, and may be subject to further verification. Complete Part 1 based on information currently available. If additional research or investigation would be needed to fully respond to any item, please answer as thoroughly as possible based on current information.

Complete all items in Part 1. You may also provide any additional information which you believe will be needed by or useful to the lead agency; attach additional pages as necessary to supplement any item.

Part 1 - Project and Sponsor Information		
Name of Action or Project:		
Removal of 4 Parcels from Saw Mill Sanitary Sewer District		8.
Project Location (describe, and attach a location map):		
1 Bristol Place, 42 Pond Hill Road & 63 Brevoort Road, Chappaqua; 146 Hardscrabble F	Road, Briardiff Manor; Westchester	r County, NY
Brief Description of Proposed Action:		
Removal of 4 parcels from the Saw Mill Valley Sanitary Sewer District - 1 Bristol Place (Slocated in the Town of Mount Pleasant and 42 Pond Hill Road (92.18-1-10) and 63 Brevo New Castle. At the request of the property owners, the Towns of Mount Pleasant and Ne subject parcels from the County sewer district on the basis that the parcels were never of Towns have no plans to extend local sewers to service these areas. The parcels are better single-family residence. The residences are served by on-site septic systems. The properties that have not, do not, nor are anticipated to receive district benefits	oort Road (100.8-3-27.1) are locate ew Castle have petitioned the Cou onnected to the sewerage system ween 0.96 to 5.19 acres in size an oosed district modification will remo	ed in the Town of inty to remove the and the respective d each contain a
Name of Applicant or Sponsor:	Telephone: 914-995-4400	
County of Westchester	E-Mail: dsk2@westchestergov	.com
Address:		
148 Martine Avenue		
City/PO:	State:	Zip Code:
White Plains	NY	10601
1. Does the proposed action only involve the legislative adoption of a plan, le administrative rule, or regulation? If Yes, attach a narrative description of the intent of the proposed action and may be affected in the municipality and proceed to Part 2. If no, continue to	the environmental resources the	NO YES
2. Does the proposed action require a permit, approval or funding from any		NO YES
If Yes, list agency(s) name and permit or approval:	o	
3.a. Total acreage of the site of the proposed action? b. Total acreage to be physically disturbed? c. Total acreage (project site and any contiguous properties) owned or controlled by the applicant or project sponsor?	acres acres	
	ercial Residential (suburb	

5. Is the proposed action, NO	YES	N/A
a. A permitted use under the zoning regulations?		
b. Consistent with the adopted comprehensive plan?		
6. Is the proposed action consistent with the predominant character of the existing built or natural	NO	YES
landscape?	120	VEC
7. Is the site of the proposed action located in, or does it adjoin, a state listed Critical Environmental Area? If Yes, identify:	NO	YES
8. a. Will the proposed action result in a substantial increase in traffic above present levels?	NO	YES
b. Are public transportation service(s) available at or near the site of the proposed action?	H	
c. Are any pedestrian accommodations or bicycle routes available on or near site of the proposed action?		H
9. Does the proposed action meet or exceed the state energy code requirements?	NO	YES
If the proposed action will exceed requirements, describe design features and technologies:		
10. Will the proposed action connect to an existing public/private water supply?	NO	YES
If No, describe method for providing potable water:		
11. Will the proposed action connect to existing wastewater utilities?	NO	YES
If No, describe method for providing wastewater treatment:		
12. a. Does the site contain a structure that is listed on either the State or National Register of Historic	NO	YES
Places? b. Is the proposed action located in an archeological sensitive area?		
13. a. Does any portion of the site of the proposed action, or lands adjoining the proposed action, contain wetlands or other waterbodies regulated by a federal, state or local agency?	NO	YES
b. Would the proposed action physically alter, or encroach into, any existing wetland or waterbody? If Yes, identify the wetland or waterbody and extent of alterations in square feet or acres:		
	4	
14. Identify the typical habitat types that occur on, or are likely to be found on the project site. Check all that Shoreline Forest Agricultural/grasslands Early mid-successional	t apply:	
□ Wetland □ Urban □ Suburban Suburban □	NO	YES
15. Does the site of the proposed action contain any species of animal, or associated habitats, listed by the State or Federal government as threatened or endangered?		
16. Is the project site located in the 100 year flood plain?	NO	YES
, p p		
17. Will the proposed action create storm water discharge, either from point or non-point sources?	NO	YES
If Yes, a. Will storm water discharges flow to adjacent properties? NO YES		
b. Will storm water discharges be directed to established conveyance systems (runoff and storm drains)? If Yes, briefly describe:		

	Does the proposed action include construction or other activities that result in the impoundment of water or other liquids (e.g. retention pond, waste lagoon, dam)?	f I	NO	YES
	es, explain purpose and size:			l
				L
			NO	3/87/
	Has the site of the proposed action or an adjoining property been the location of an active or close solid waste management facility?	d	NO	YE
ſΥ	es, describe:			
	Has the site of the proposed action or an adjoining property been the subject of remediation (ongo	ing or	NO	YE
	completed) for hazardous waste? es, describe:		П	
200 13				-
A	FFIRM THAT THE INFORMATION PROVIDED ABOVE IS TRUE AND ACCURATE T	O THE BI	EST C)F M
	OWLEDGE			
App	olicant/sponsor name; County of Westchester Date: January 13	3, 2023		
Sig	nature:			
que oth	et 2 - Impact Assessment. The Lead Agency is responsible for the completion of Part 2. Answering in Part 2 using the information contained in Part 1 and other materials submitted by the properwise available to the reviewer. When answering the questions the reviewer should be guided by consess been reasonable considering the scale and context of the proposed action?"	ject sponso the concep	r or ot "Ha	ive my
que oth	stions in Part 2 using the information contained in Part 1 and other materials submitted by the programs available to the reviewer. When answering the questions the reviewer should be guided by	ject sponso	Mo in	
que oth	stions in Part 2 using the information contained in Part 1 and other materials submitted by the programs available to the reviewer. When answering the questions the reviewer should be guided by conses been reasonable considering the scale and context of the proposed action?"	No, or small impact	Mo to	oderaci
que oth res	stions in Part 2 using the information contained in Part 1 and other materials submitted by the programs available to the reviewer. When answering the questions the reviewer should be guided by	No, or small impact may	Mo to	odera olargo mpaco
que oth resp	stions in Part 2 using the information contained in Part 1 and other materials submitted by the programs available to the reviewer. When answering the questions the reviewer should be guided by consess been reasonable considering the scale and context of the proposed action?" Will the proposed action create a material conflict with an adopted land use plan or zoning	No, or small impact may occur	Mo to	odera olargo mpaco
1.	stions in Part 2 using the information contained in Part 1 and other materials submitted by the properwise available to the reviewer. When answering the questions the reviewer should be guided by conses been reasonable considering the scale and context of the proposed action?" Will the proposed action create a material conflict with an adopted land use plan or zoning regulations?	No, or small impact may occur	Mo to	odera olargo mpaco
l.	stions in Part 2 using the information contained in Part 1 and other materials submitted by the programs available to the reviewer. When answering the questions the reviewer should be guided by consess been reasonable considering the scale and context of the proposed action?" Will the proposed action create a material conflict with an adopted land use plan or zoning regulations? Will the proposed action result in a change in the use or intensity of use of land?	No, or small impact may occur	Mo to	odera large
1. 2. 4.	will the proposed action result in a change in the use or intensity of use of land? Will the proposed action result in a change in the use or intensity of use of land? Will the proposed action impair the character or quality of the existing community? Will the proposed action have an impact on the environmental characteristics that caused the	No, or small impact may occur	Mo to	odera olargo mpaco
1. 2. 4.	will the proposed action result in a change in the use or intensity of use of land? Will the proposed action result in a change in the use or intensity of use of land? Will the proposed action impair the character or quality of the existing community? Will the proposed action have an impact on the environmental characteristics that caused the establishment of a Critical Environmental Area (CEA)?	No, or small impact may occur	Mo to	odera olargo mpaco
11. 2. 3. 4. 6.	will the proposed action result in a change in the use or intensity of use of land? Will the proposed action impair the character or quality of the existing community? Will the proposed action have an impact on the environmental characteristics that caused the establishment of a Critical Environmental Area (CEA)? Will the proposed action result in an adverse change in the existing level of traffic or affect existing infrastructure for mass transit, biking or walkway? Will the proposed action cause an increase in the use of energy and it fails to incorporate	No, or small impact may occur	Mo to	odera o large mpace may
que oth	will the proposed action result in a change in the use or intensity of use of land? Will the proposed action impair the character or quality of the existing community? Will the proposed action have an impact on the environmental characteristics that caused the establishment of a Critical Environmental Area (CEA)? Will the proposed action result in an adverse change in the existing level of traffic or affect existing infrastructure for mass transit, biking or walkway? Will the proposed action cause an increase in the use of energy and it fails to incorporate reasonably available energy conservation or renewable energy opportunities? Will the proposed action impact existing:	No, or small impact may occur	Mo to	odera olargo mpaco may

V

9. Will the proposed action result in an adverse change to natural resources (e.g., wetlands,

waterbodies, groundwater, air quality, flora and fauna)?

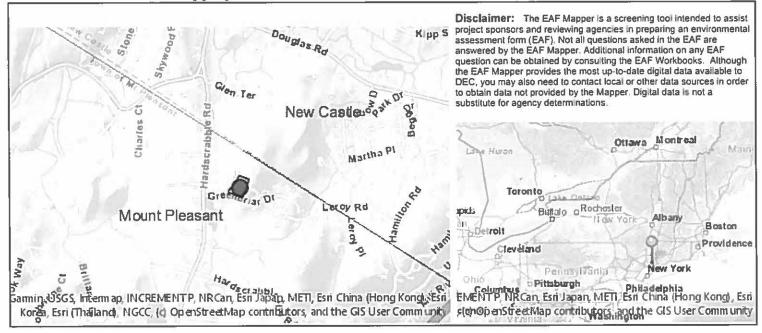
	No, or small impact may occur	Moderate to large impact may occur
10. Will the proposed action result in an increase in the potential for erosion, flooding or drainage problems?	✓	
11. Will the proposed action create a hazard to environmental resources or human health?	1	

Part 3 - Determination of significance. The Lead Agency is responsible for the completion of Part 3. For every question in Part 2 that was answered "moderate to large impact may occur", or if there is a need to explain why a particular element of the proposed action may or will not result in a significant adverse environmental impact, please complete Part 3. Part 3 should, in sufficient detail, identify the impact, including any measures or design elements that have been included by the project sponsor to avoid or reduce impacts. Part 3 should also explain how the lead agency determined that the impact may or will not be significant. Each potential impact should be assessed considering its setting, probability of occurring, duration, irreversibility, geographic scope and magnitude. Also consider the potential for short-term, long-term and cumulative impacts.

The proposed action involves an act by the County Board of Legislators in order to modify a County-established sewer district, which is similar in nature to "the legislative adoption of a plan" in that there are no direct impacts to the environment because the action does not involve physical changes. The proposed action would remove from a district properties that are not receiving nor are anticipated to receive district services. Each of the parcels are already developed with a single-family residence that is served by a functioning on-site septic system. The Health Department has no record of septic problems or failures occurring at any of these sites within the past five years, which may otherwise warrant inclusion in the district. Additionally, the properties in the Town of Mount Pleasant are located in it's R-40 zoning district; as such, no new development is anticipated that would warrant a sewer connection. The properties in the Town of New Castle are located in it's R-1/2A and R-1A zoning district, which give them the potential to subdivide, but this is unlikely due to the existing development layout and environmental site limitations. The nearest local sewers are well over a hundred feet away in every case. Neither of the Towns have plans to extend it's local sewer lines to serve any of these properties. Since the properties were never connected to the sewer system, their removal from the district will have no physical impact on the County's sewer infrastructure.

The state of the s	200
that the proposed action may result in one or more pote environmental impact statement is required.	rmation and analysis above, and any supporting documentation.
County of Westshoots	
County of Westchester	
Name of Lead Agency	Date
Malika Vanderberg	Clerk and Chief Administrator of the Board of Legislators
Print or Type Name of Responsible Officer in Lead Agency	Title of Responsible Officer
	To Kringe
Signature of Responsible Officer in Lead Agency	Signature of Preparer (if different from Responsible Officer)

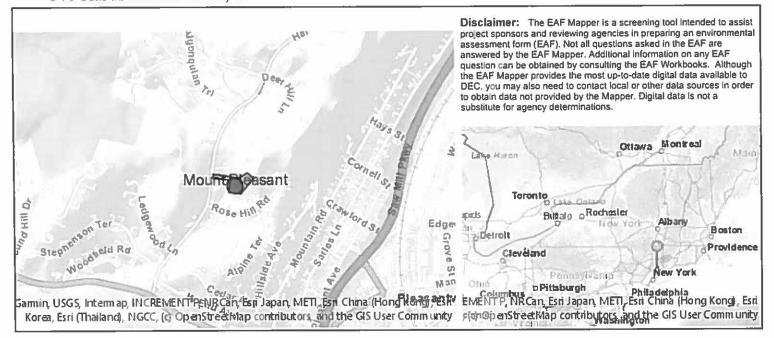
1 Bristol Place, Chappaqua



Part 1 / Question 7 [Critical Environmental Area]	No
Part 1 / Question 12a [National or State Register of Historic Places or State Eligible Sites]	No
Part 1 / Question 12b [Archeological Sites]	No
Part 1 / Question 13a [Wetlands or Other Regulated Waterbodies]	Yes - Digital mapping information on local and federal wetlands and waterbodies is known to be incomplete. Refer to EAF Workbook.
Part 1 / Question 15 [Threatened or Endangered Animal]	No
Part 1 / Question 16 [100 Year Flood Plain]	No
Part 1 / Question 20 [Remediation Site]	No

EAF Mapper Summary Report

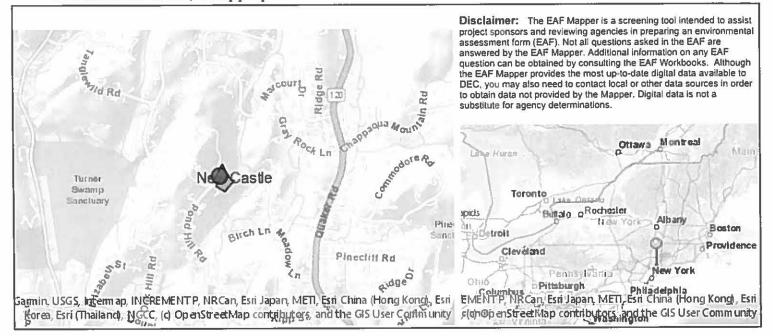
146 Hardscrabble Road, Briarcliff Manor



Part 1 / Question 7 [Critical Environmental Area]	No
Part 1 / Question 12a [National or State Register of Historic Places or State Eligible Sites]	No
Part 1 / Question 12b [Archeological Sites]	No
Part 1 / Question 13a [Wetlands or Other Regulated Waterbodies]	No
Part 1 / Question 15 [Threatened or Endangered Animal]	No
Part 1 / Question 16 [100 Year Flood Plain]	No
Part 1 / Question 20 [Remediation Site]	Yes

EAF Mapper Summary Report

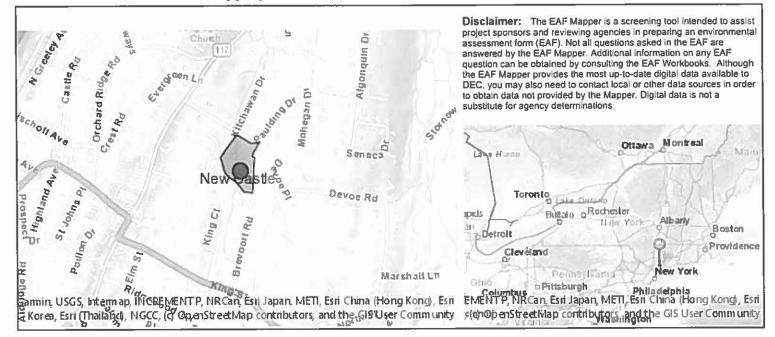
42 Pond Hill Road, Chappaqua



Part 1 / Question 7 [Critical Environmental Area]	No
Part 1 / Question 12a [National or State Register of Historic Places or State Eligible Sites]	No
Part 1 / Question 12b [Archeological Sites]	Yes
Part 1 / Question 13a [Wetlands or Other Regulated Waterbodies]	Yes - Digital mapping information on local and federal wetlands and waterbodies is known to be incomplete. Refer to EAF Workbook.
Part 1 / Question 15 [Threatened or Endangered Animal]	No
Part 1 / Question 16 [100 Year Flood Plain]	No
Part 1 / Question 20 [Remediation Site]	No

EAF Mapper Summary Report

63 Brevoort Road, Chappaqua



Part 1 / Question 7 [Critical Environmental Area]	No
Part 1 / Question 12a [National or State Register of Historic Places or State Eligible Sites]	No
Part 1 / Question 12b [Archeological Sites]	Yes
Part 1 / Question 13a [Wetlands or Other Regulated Waterbodies]	Yes - Digital mapping information on local and federal wetlands and waterbodies is known to be incomplete. Refer to EAF Workbook.
Part 1 / Question 15 [Threatened or Endangered Animal]	No
Part 1 / Question 16 [100 Year Flood Plain]	No
Part 1 / Question 20 [Remediation Site]	No