RESOLUTION NO -2022

WHEREAS, there is pending before this Honorable Board an Act to authorize the County to modify the Mamaroneck Sanitary Sewer District (the "District") by removing two (2) parcels of property in the Town of Harrison, which parcels are not currently connected to the County sewer system; and

WHEREAS, this Honorable Board has determined that the proposed removal would constitute an action under Article 8 of the Environmental Conservation Law, known as the State Environmental Quality Review Act ("SEQR"); and

WHEREAS, pursuant to SEQR and its implementing regulations (6 NYCRR Part 617), this project is classified as an "Unlisted" action, which requires this Honorable Board to make a determination as to whether the proposed action will have a significant impact on the environment; and

WHEREAS, the County of Westchester is the only involved agency for this action and, therefore, is assuming the role of Lead Agency; and

WHEREAS, in accordance with SEQR and its implementing regulations, a Short Environmental Assessment Form has been prepared to assist this Honorable Board in its environmental assessment of this proposed action; and

WHEREAS, this Honorable Board has carefully considered the proposed action and has reviewed the attached Short Environmental Assessment Form and the criteria set forth in Section 617.7 of the implementing regulations and has identified the relevant areas of environmental concern, as described in the attached Short Environmental Assessment Form, to determine if this proposed action will have a significant adverse impact on the environment.

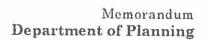
NOW, THEREFORE, be it resolved by the County Board of Legislators of the County of Westchester, State of New York, as follows:

RESOLVED, that based upon this Honorable Board's review of the Short Environmental Assessment Form and the reasons set forth therein, this Board finds that

there will be no significant adverse impact on the environment from the removal of the two (2) parcels of property from the Mamaroneck Sanitary Sewer District; and be it further

RESOLVED, the Clerk of the Board of Legislators is authorized and directed to sign the Determination of Significance in the Short Environmental Assessment Form, which is attached and made a part hereof, as responsible officer in Lead Agency; to issue this "Negative Declaration" on behalf of this Board in satisfaction of SEQRA; and to immediately transmit same to the Acting Commissioner of Planning to be filed, published and made available pursuant to the requirements of Part 617 of 6 NYCRR; and be it further

RESOLVED, that this Resolution shall take effect immediately.





TO:

Vincent Kopicki, P.E., Commissioner

Department of Environmental Facilities

FROM:

David S. Kvinge, AICP, RLA, CFM

Assistant Commissioner

DATE:

February 23, 2022

SUBJECT:

STATE ENVIRONMENTAL QUALITY REVIEW FOR MODIFICATION

OF THE MAMARONECK SANITATRY SEWER DISTRICT TO REMOVE 2 PARCELS (6 CLINTON LANE & 3830 PURCHASE STREET) IN THE

TOWN/VILLAGE OF HARRISON

In response to your request for an environmental review of the above referenced action, the Planning Department has prepared the attached documentation.

The proposed removal of 2 parcels—located at 6 Clinton Lane and 3830 Purchase Street within the Town/Village of Harrison—from the County's Mamaroneck Valley Sanitary Sewer District has been classified as an Unlisted action pursuant to the State Environmental Quality Review Act and its implementing regulations, 6 NYCRR Part 617 (SEQR). A Short Environmental Assessment Form has been prepared for consideration by the Board of Legislators.

Please contact me if you require any additional information regarding these documents.

DSK/cnm

Att.

Joan McDonald, Director of Operations

Andrew Ferris, Chief of Staff Paula Friedman, Assistant to the County Executive

Norma Drummond, Commissioner

Marian Pompa, Director of Maintenance

C.J. Gelardo, Associate Engineer

Jeffrey Goldman, Senior Assistant County Attorney Claudia Maxwell, Associate Environmental Planner

Short Environmental Assessment Form Part 1 - Project Information

Instructions for Completing

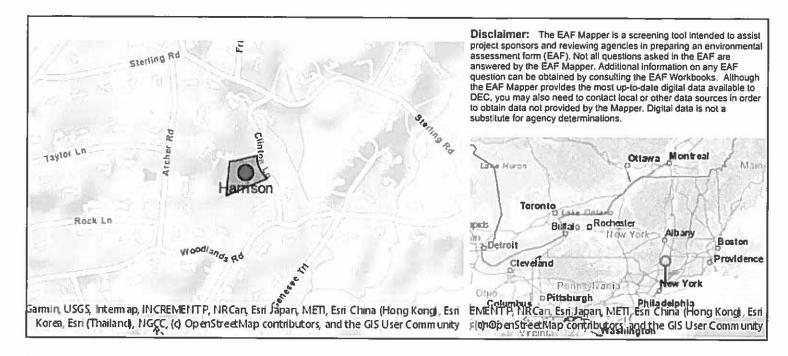
Part 1 – Project Information. The applicant or project sponsor is responsible for the completion of Part 1. Responses become part of the application for approval or funding, are subject to public review, and may be subject to further verification. Complete Part 1 based on information currently available. If additional research or investigation would be needed to fully respond to any item, please answer as thoroughly as possible based on current information.

Complete all items in Part 1. You may also provide any additional information which you believe will be needed by or useful to the lead agency; attach additional pages as necessary to supplement any item.

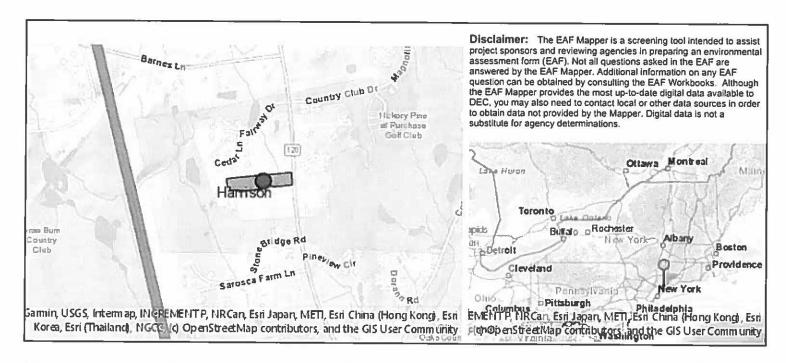
Part Part and Control of the Control			
Part 1 – Project and Sponsor Information			
Name of Action or Project:		<u>V</u>	
Removal of 2 Parcels from the Mamaroneck Sanitary Sewer District			
Project Location (describe, and attach a location map):		1000	
6 Clinton Lane, Harrison (Block 506, Lot 4), and 3830 Purchase Street, Purchase (Block 951,	Block 19), Westchester Cour	nty, New York	
Brief Description of Proposed Action:			
Removal of two parcels from the Mamaroneck Valley Sanitary Sewer District. At the request of the property owners, the Town/Village of Harrison has petitioned the County to remove the subject parcels from the County sewer district on the basis that the parcels were never connected to the sewerage system and the Town/Village has no plans to extend local sewers to service these properties. The parcels are approximately one and four acres in size and are each developed with a single-family residence. The residences are served by on-site septic systems. The proposed district modification will remove from ad valorem taxation, properties that have not, do not, nor are anticipated to receive district benefits.			
Name of Applicant or Sponsor:	Telephone: 914-995-440	0	
County of Westchester	E-Mail: dsk2@westchest	ergov.com	
Address:			
148 Martine Avenue			
City/PO:	State:	Zip Code:	
White Plains	NY	10601	
 Does the proposed action only involve the legislative adoption of a plan, loca administrative rule, or regulation? 	I law, ordinance,	NO YES	
If Yes, attach a narrative description of the intent of the proposed action and the environmental resources that may be affected in the municipality and proceed to Part 2. If no, continue to question 2.			
2. Does the proposed action require a permit, approval or funding from any other government Agency?			
If Yes, list agency(s) name and permit or approval:			
3. a. Total acreage of the site of the proposed action? b. Total acreage to be physically disturbed? c. Total acreage (project site and any contiguous properties) owned or controlled by the applicant or project sponsor? acres acres			
4. Check all land uses that occur on, are adjoining or near the proposed action: Urban Rural (non-agriculture) Industrial Commercial Residential (suburban) Forest Agriculture Aquatic Other(Specify): Parkland			

5.	Is the proposed action,	NO	YES	N/A
	a. A permitted use under the zoning regulations?			
	b. Consistent with the adopted comprehensive plan?	H	븜	믬
				Щ
6.	Is the proposed action consistent with the predominant character of the existing built or natural landscape?		NO	YES
7.	Is the site of the proposed action located in, or does it adjoin, a state listed Critical Environmental Area?		NO	YES
If Y	es, identify:			
5			ليا	브
8.	a. Will the proposed action result in a substantial increase in traffic above present levels?		NO	YES
	b. Are public transportation services available at or near the site of the proposed action?		<u> </u>	Ш
ki I				
	c. Are any pedestrian accommodations or bicycle routes available on or near the site of the proposed action?			
9.	Does the proposed action meet or exceed the state energy code requirements?	\neg	NO	YES
If the	e proposed action will exceed requirements, describe design features and technologies:			
_				
10	Well design and the second sec			
10.	Will the proposed action connect to an existing public/private water supply?		NO	YES
	If No, describe method for providing potable water:			
			Ш	
11	Will de la constant d			
11.	Will the proposed action connect to existing wastewater utilities?		NO	YES
	If No, describe method for providing wastewater treatment:			
			Ш	
10				
	a. Does the project site contain, or is it substantially contiguous to, a building, archaeological site, or district h is listed on the National or State Register of Historic Places, or that has been determined by the	1	NO	YES
Com	missioner of the NYS Office of Parks, Recreation and Historic Preservation to be eligible for listing on the			
State	Register of Historic Places?			
	and the second of the second o	ł		
archa	b. Is the project site, or any portion of it, located in or adjacent to an area designated as sensitive for aeological sites on the NY State Historic Preservation Office (SHPO) archaeological site inventory?			
13. a	a. Does any portion of the site of the proposed action, or lands adjoining the proposed action, contain		NO	YES
7	wetlands or other waterbodies regulated by a federal, state or local agency?		\Box	П
ŀ	b. Would the proposed action physically alter, or encroach into, any existing wetland or waterbody?	-	\exists	干
If Ye	s, identify the wetland or waterbody and extent of alterations in square feet or acres:			
		_		
-		-		

14. Identify the typical habitat types that occur on, or are likely to be found on the project site. Check all that apply:			
Shoreline Forest Agricultural/grasslands Early mid-successional			
☐ Wetland ☐ Urban ☐ Suburban			
15. Does the site of the proposed action contain any species of animal, or associated habitats, listed by the State or Federal government as threatened or endangered?	NO	YES	
16. Is the project site located in the 100-year flood plan?	NO	YES	
17. Will the proposed action create storm water discharge, either from point or non-point sources?	NO	YES	
If Yes,			
a. Will storm water discharges flow to adjacent properties?			
b. Will storm water discharges be directed to established conveyance systems (runoff and storm drains)? If Yes, briefly describe:			
18. Does the proposed action include construction or other activities that would result in the impoundment of water	NO	YES	
or other liquids (e.g., retention pond, waste lagoon, dam)?	140	ILS	
If Yes, explain the purpose and size of the impoundment:			
19. Has the site of the proposed action or an adjoining property been the location of an active or closed solid waste	NO	YES	
management facility? If Yes, describe:			
20. Has the site of the proposed action or an adjoining property been the subject of remediation (ongoing or completed) for hazardous waste?	NO	YES	
If Yes, describe:			
	$ \bigsqcup $		
I CERTIFY THAT THE INFORMATION PROVIDED ABOVE IS TRUE AND ACCURATE TO THE BEST OF MY KNOWLEDGE			
Applicant/sponsor/name: County of Westchester Date: February 23, 2022			
Signature: Title: Assistant Commissioner			



Part 1 / Question 7 [Critical Environmental Area]	No
Part 1 / Question 12a [National or State Register of Historic Places or State Eligible Sites]	No
Part 1 / Question 12b [Archeological Sites]	No
Part 1 / Question 13a [Wetlands or Other Regulated Waterbodies]	Yes - Digital mapping information on local and federal wetlands and waterbodies is known to be incomplete. Refer to EAF Workbook.
Part 1 / Question 15 [Threatened or Endangered Animal]	No
Part 1 / Question 16 [100 Year Flood Plain]	No
Part 1 / Question 20 [Remediation Site]	No



Part 1 / Question 7 [Critical Environmental Area]	No
Part 1 / Question 12a [National or State Register of Historic Places or State Eligible Sites]	No
Part 1 / Question 12b [Archeological Sites]	Yes
Part 1 / Question 13a [Wetlands or Other Regulated Waterbodies]	Yes - Digital mapping information on local and federal wetlands and waterbodies is known to be incomplete. Refer to EAF Workbook.
Part 1 / Question 15 [Threatened or Endangered Animal]	No
Part 1 / Question 16 [100 Year Flood Plain]	No
Part 1 / Question 20 [Remediation Site]	No

Agency	Use	Only	[If applicable]

Project: Date:	6 Clinton La & 3830 Purchase St, HAR
	February 2022

Short Environmental Assessment Form Part 2 - Impact Assessment

Part 2 is to be completed by the Lead Agency.

Answer all of the following questions in Part 2 using the information contained in Part 1 and other materials submitted by the project sponsor or otherwise available to the reviewer. When answering the questions the reviewer should be guided by the concept "Have my responses been reasonable considering the scale and context of the proposed action?"

		No, or small impact may occur	Moderate to large impact may occur
1.	Will the proposed action create a material conflict with an adopted land use plan or zoning regulations?	V	
2.	Will the proposed action result in a change in the use or intensity of use of land?	V	
3.	Will the proposed action impair the character or quality of the existing community?	V	
4.	Will the proposed action have an impact on the environmental characteristics that caused the establishment of a Critical Environmental Area (CEA)?	V	
5.	Will the proposed action result in an adverse change in the existing level of traffic or affect existing infrastructure for mass transit, biking or walkway?	V	
6.	Will the proposed action cause an increase in the use of energy and it fails to incorporate reasonably available energy conservation or renewable energy opportunities?	V	
7.	Will the proposed action impact existing: a. public / private water supplies?	V	
	b. public / private wastewater treatment utilities?	✓	
8.	Will the proposed action impair the character or quality of important historic, archaeological, architectural or aesthetic resources?	V	
9.	Will the proposed action result in an adverse change to natural resources (e.g., wetlands, waterbodies, groundwater, air quality, flora and fauna)?	✓	
10.	Will the proposed action result in an increase in the potential for erosion, flooding or drainage problems?	V	
11.	Will the proposed action create a hazard to environmental resources or human health?	V	

Agency Use Only [If applicable]		
Project:	6 Clinton La & 3830 Purchase St, HA	
	February 2022	

Short Environmental Assessment Form Part 3 Determination of Significance

For every question in Part 2 that was answered "moderate to large impact may occur", or if there is a need to explain why a particular element of the proposed action may or will not result in a significant adverse environmental impact, please complete Part 3. Part 3 should, in sufficient detail, identify the impact, including any measures or design elements that have been included by the project sponsor to avoid or reduce impacts. Part 3 should also explain how the lead agency determined that the impact may or will not be significant. Each potential impact should be assessed considering its setting, probability of occurring, duration, irreversibility, geographic scope and magnitude. Also consider the potential for short-term, long-term and cumulative impacts.

The proposed action involves an act by the County Board of Legislators in order to modify a County-established sewer district, which is similar in nature to "the legislative adoption of a plan" in that there are no direct impacts to the environment because the action does not involve physical changes. The proposed action would remove from a district properties that are not receiving nor are anticipated to receive district services. Both properties are already developed with a single-family residence that is served by a functioning on-site septic system. The Health Department has no record of septic problems or failures occurring at either of these sites within the past five years, which may otherwise warrant inclusion in the district. The properties are located in the Town's R-1 and R-2 One Family Residence zoning districts. Aside from one new residence that could potentially be created if the 4-acre parcel were to be subdivided, no new development is anticipated that would warrant a sewer connection. Neither parcel is located within 100 feet of an existing sewer and the municipality has no plans to extend its local sewer lines to serve these properties. Since the properties were never connected to the sewer system, their removal from the district will have no physical impact on the County's sewer infrastructure.

Check this box if you have determined, based on the info that the proposed action may result in one or more pote environmental impact statement is required.	rmation and analysis above, and any supporting documentation, entially large or significant adverse impacts and an		
Check this box if you have determined, based on the information and analysis above, and any supporting documentation, that the proposed action will not result in any significant adverse environmental impacts.			
County of Westchester			
Name of Lead Agency	Date		
Malika Vanderberg	Clerk and Chief Administrator of the Board of Legislators		
Print or Type Name of Responsible Officer in Lead Agency	Title of Responsible Officer		
Signature of Responsible Officer in Lead Agency	Signature of Preparer (If different from Responsible Officer)		